

Survival of eclogite xenolith in a Cretaceous granite intruding the Central Dabieshan migmatite gneiss dome (Eastern China) and its tectonic implications.

Wei Lin, M. Enami, Michel Faure, Urs Schärer, Nicolas Arnaud

▶ To cite this version:

Wei Lin, M. Enami, Michel Faure, Urs Schärer, Nicolas Arnaud. Survival of eclogite xenolith in a Cretaceous granite intruding the Central Dabieshan migmatite gneiss dome (Eastern China) and its tectonic implications.. International Journal of Earth Sciences, 2007, 96, pp.707-724. 10.1007/s00531-006-0129-z. hal-00104224

HAL Id: hal-00104224 https://insu.hal.science/hal-00104224

Submitted on 20 Nov 2007

HAL is a multi-disciplinary open access archive for the deposit and dissemination of scientific research documents, whether they are published or not. The documents may come from teaching and research institutions in France or abroad, or from public or private research centers. L'archive ouverte pluridisciplinaire **HAL**, est destinée au dépôt et à la diffusion de documents scientifiques de niveau recherche, publiés ou non, émanant des établissements d'enseignement et de recherche français ou étrangers, des laboratoires publics ou privés.

Survival of eclogite xenolith in a Cretaceous granite intruding the Central Dabieshan migmatite gneiss dome (Eastern China) and its tectonic implications

Wei Lin¹, Masaki Enami², Michel Faure³, Urs Schärer⁴ and Nicolas Arnaud⁵

- (1) State Key Laboratory of Lithosphere Tectonic Evolution, Institute of Geology and Geophysics, Chinese Academy of Sciences, PO Box 9825, Beijing, 100029, China
- (2) Department of Earth and Planetary Sciences, Nagoya University, Chikusa-ku, Nagoya 464-8602, Japan
- (3) Institut des Sciences de la Terre d'Orléans, Université d'Orléans, 45067 Orleans Cedex 2, France
- (4) UMR Géosciences Azur, Université Nice-Sophia Antipolis, parc Valrose, Nice, France
- (5) UMR Dylith, Université de Montpellier II, 34060 Montpellier Cedex 5, France

Abstract

Investigation of an eclogite xenolith, discovered in a Cretaceous granite from the Central Domain of the Dabieshan massif in eastern China, yields new petrological insights into the high to ultrahigh-pressure metamorphism, experienced by the Qinling-Dabie orogen. Prior to inclusion as a xenolith in the granite during the Early Cretaceous, this eclogite xenolith had recorded a complex metamorphic evolution that complies with subduction and exhumation processes experienced by the continental crust of the South China Block. Well-preserved mineral parageneses substantiate the prograde and retrograde stages revealed by inclusions in porphyroblastic garnet and zoned minerals such as garnet, omphacite and amphibole in the matrix. The relatively low P/T re-equilibration during a late metamorphic stage was textually inferred by the presence of aluminous and calcic-subcalcic amphiboles such as katophorite, edenite, taramite and pargasite as main matrix phases. According to our U/Pb, Rb/Sr and new 40 Ar/ 39 Ar geochronological results, namely 109 ± 1 and 112 ± 2 Ma plateau ages for muscovite and amphiboles, respectively, two successive but distinct cooling stages account for the thermal history of the granite-migmatite gneiss dome that forms the Central Dabieshan Domain. We argue that prior to the Cretaceous doming, the Central Dabieshan Domain experienced a tectono-metamorphic evolution similar to that observed in the high-pressure to ultra high-pressure units developed in the Southern Dabieshan Domain and Hong'an massif.

Keywords : Eclogite xenolith - Mesozoic granite - Radiometric ages - Exhumation model - Dabieshan - China

Introduction

Eclogite xenoliths, classified as "A-type" eclogites (Coleman et al. 1965; Carswell 1990), included in volcanic rocks are common worldwide, and most of them are lower crustal or mantle mafic rocks, scavenged by magma ascending from the mantle (Nixon 1987; Griffin et al. 1990). Conversely, eclogite xenoliths in post-collisional granitoids are rare. Nevertheless, these rocks provide excellent probes of middle to lower crust for understanding intraplate processes and the tectonic course of exhumation of high-pressure (HP)-ultrahigh-pressure (UHP) metamorphic rocks. HP to UHP metamorphic rocks derived from continental or oceanic protoliths are now commonly found in convergent zones (Carswell 1990; Ernst and Liou 1999; Coleman and Wang 1995). They usually record HP and relatively low temperature equilibria and are believed to have been buried at lower crust or mantle depths in a subduction zone setting. In most collisional zones, HP and UHP metamorphic rocks crop out as boudins in gneiss or as coherent structural unit (i.e. nappes or klippen). Moreover, these HP and UHP metamorphic rocks underwent rapid exhumation in order to preserve HP or UHP assemblages up to the Earth's surface. However, eclogitic xenolith included in late to post-orogenic plutons are rarely described, probably due to the fact that heat and fluid migration associated with magmatism lead to a complete retrogression of the UHP or HP assemblages into amphibolite or even greenschist facies assemblages.

In eastern China, the Qinling-Dabie Belt corresponds to the collision zone between the North China block (NCB) and the South China block (SCB) (e.g. Mattauer et al. 1991; Okay et al. 1993; Cong and Wang 1994). Since the discovery of UHP metamorphic rocks containing coesite at the end of 1980s, research in the Dabieshan has been very intense (e.g. Cong and Wang 1999 and enclosed references). In spite of these petrological and geochemical advances, structural and tectonic investigations of the Dabieshan remain rare. Knowledge of the regional tectonic framework of the HP–UHP metamorphism, based on structural field surveys and understanding of the geodynamic setting of the UHP metamorphism inferred from geological data of the eclogites, are far from complete. Granulitic (Zhang et al. 1996) and eclogitic xenoliths (sensu lato) included in ultramafic complex (Tsai and Liou 2000; Xiao et al. 2001) have been rarely reported from other localities in the northern Dabieshan Domain, moreover, their petrogenesis is not well understood yet.

In this study, we report the petrology of an eclogite xenolith discovered within a Mesozoic granite in the Central Domain of the Dabieshan massif, and discuss new ⁴⁰Ar/³⁹Ar mineral and previous U/Pb, Rb/Sr ages of the host granite that place chronological constraints for the dome building in Early Cretaceous times. Garnet inclusions and zonal structures of garnet and amphibole well preserve the mineral parageneses related to the prograde metamorphic stage. These petrological and mineralogical features allow us to argue that the Central Dabieshan Domain experienced a tectonic evolution similar to the HP–UHP units of the Southern Dabieshan Domain and Hong'an massif (Fig. 1) before the formation of the Cretaceous migmatitic dome

Geological setting

On the basis of several years of fieldwork, we consider that the Dabieshan massif can be subdivided into three parts: the Southern, Central and Northern domains (Fig. 1). The Southern Dabieshan Domain forms a southward dipping stack of tectonic units including, from bottom to top, an eclogite-free gneiss unit, an UHP eclogite nappe, a HP metamorphic

unit developed from Proterozoic protoliths, and a sedimentary cover ranging in age from Neo-Proterozoic to Early Triassic (Faure et al. 1999, 2003). The Central Dabieshan Domain was previously considered as an "eclogite free unit" (Cong and Wang 1996) and was variously interpreted as a thermal overprinted subduction complex (Wang and Liou 1991; Okay and Sengör 1992), a metamorphic ophiolite mélange (Xu et al. 1992, 1994), an andean-type margin magmatic arc complex (Zhai et al. 1994) or a Cretaceous magmatic belt called the Northern Orthogneiss Unit (NOU, Hacker et al. 1998). Moreover, the lack of ophiolites along the Xiaotian-Mozitan fault, which is the northern boundary of the Central domain (Fig. 1), shows that this fault does not correspond to a plate boundary (Hacker et al. 1998). The Beihuaiyang complex, which consists of the Foziling and Luzhenguan complexes, forms the real north part of the Dabieshan massif (Okay et al. 1993; Lin et al. 2005a, b). Consequently, we prefer to label this unit "Central Dabieshan Domain" instead of Northern Orthogneiss Unit (NOU).

Geometrically, the Central Dabieshan Domain is a 100-km-scale dome, mostly occupied by migmatite and plutonic rocks (Figs.1, 2). In the dome, two types of migmatites are distinguished. The central part of the dome consists of diatectic migmatites with a relatively weakly developed foliation marked by schlieren, and a weakly preferred orientation of metamorphic xenoliths (Fig. 3a). Conversely, along the dome margin, the migmatites are gneissified under subsolidus conditions and develop mylonitic to ultramylonitic fabrics. The gneissic migmatites exhibit conspicuous foliation and lineation structures (Fig.3b). Systematic measurements of the migmatitic foliations allow us to decipher the geometry of this migmatitic dome, which is well exposed around Luotian city (Fig.1). This dome is asymmetric and its southern and southeastern boundaries are wider and dip more gently than the northern and western ones (Fig.2). Developments of nebulitic structure, contorted leucosomes and common occurrences of augen gneiss unmelted parts of the metamorphic protolith with K-feldspar megacrysts and mafic blocks argue for an origin of the migmatites by partial melting of previous metamorphic rocks. The plutonic rocks in the Central Dabieshan Domain are granodiorite, tonalite and gabbro, which locally show a porphyritic texture. Some of these plutons usually have a foliated core and a gneissic or mylonitic border (BGMR-Anhui 1987; BGMR-Hubei 1990). In the field, due to their conspicuous foliation, the granitic plutons are not easily distinguished from the anatectic granitoids coeval with the migmatite. Radiometric U/Pb and ⁴⁰Ar/³⁹Ar datings of the granitoids indicate Cretaceous ages (ca 140–130 Ma, Eide et al. 1994; Xue et al. 1997; Hacker et al. 1998). Moreover, xenoliths of amphibolite are frequently included in these Cretaceous plutons. The well-preserved eclogite xenolith described in this paper was discovered within granitic rocks in the Central Dabieshan Domain in the north of Luotian city (Fig.1). In this unique granitic outcrop of about 5 m², only one single eclogitic block was present among several dozen of metabasite xenoliths that are mostly amphibolite (Fig.3c).

Petrography

The eclogite xenolith included in granite is a few centimeters in size, and is petrologically and mineralogically similar to the typical "cold eclogite (HP eclogite)" of Okay et al. (1993). It is medium-coarse grained and contains major matrix phases of garnet, omphacite, glaucophane, barroisite, epidote, rutile and quartz (Fig.4). Garnet contains epidote, rutile and quartz as major inclusions and chlorite as a minor phase. Barroisitic amphibole and omphacite are rarely found as inclusions in the core and mantle parts of garnet, respectively. Glaucophane is rimmed by winchite/barroisite (Fig. 4). The zoned sodic-subcalcic amphiboles in the matrix are partly mantled (Fig. 4) or veined (Fig. 5) by katophorite and less silicic amphiboles. The matrix omphacite contains needle-like lamellae of quartz and minor amounts of rutile (Fig. 6).

During exhumation or later stages of heating, matrix omphacite was partly replaced by barroisite/edenite and albite along cleavages or around rims. Garnet is mantled by pargasite. Epidote occurs both as inclusion in garnet and as a matrix phase. Titanite retrogressively rims prograde rutile.

In the figures and tables, abbreviations for minerals and end-members follow Kretz (1983) and Miyashiro (1994), other are Ae (Aegirine), Bar (barroisite), Kat (katophorite) and Tar (taramite). Mineral formulae used for description of reaction relations follow Holland and Powell (1998). Abbreviations for element-sites for amphibole are: [6], octahedral M2-sites; [B], decahedral B-sites; and [A], 10-coordinated A-site.

Mineral chemistry

Quantitative analyses and X-ray mapping were carried out using a JEOL JXA-8800R electron-probe microanalyzer (EPMA) with Wave-dispersive-spectrometry (WDS) and Energy-dispersive-spectrometry (EDS) systems at the Petrological Laboratory of Nagoya University. Accelerating voltage, specimen current and beam diameter for quantitative analyses were 15 kV, 12 nA on the Faraday cup and 2–3 μ m, respectively. Well-characterized natural and synthetic phases were used as standards. The ZAF method was employed for matrix correction. For garnet, all iron was assumed to be ferrous and its end-member proportion (X_i) was calculated as i/(Fe + Mn + Mg + Ca). The ferric iron content of sodic pyroxene was estimated as $Fe^{3+} = Na - Al$ assuming a negligible amount of tschermakite substitution due to low-temperature estimates for the peak metamorphic stage such as discussed in the following section. Thus the end-member proportions of sodic pyroxenes were calculated as follows: $X_{jd} = Al$, $X_{ae} = Fe^{3+}$ and $X_{aug} = 1 - (Al + Fe^{3+})$. Amphibole nomenclature follows Leake et al. (1997). Fe^{3+}/Fe^{2+} ratios of amphiboles were calculated with total cations = 13 excluding Ca, Ba, Na and K (O = 23). This is based on the fact that $Fe^{2+} + Mn + Mg$ in the octahedral M(4) sites of sodic amphiboles is usually low in HP/LT metamorphic rocks (Deer et al. 1997).

Garnet

Garnet shows weak but bell-shaped chemical zoning in the spessartine component, which decreases in abundance from core towards the rim (Fig.7). Almandine and pyrope contents and [Mg# = Mg/(Mg + Fe)] value increase all outwards and, the garnet can be interpreted to have formed during the prograde stage. Grossular content is fairly constant in the garnet core and decreases at crystal margins, and thus garnet is divided into Ca-rich core and relatively Ca-poor mantle parts. Compositional ranges of the garnet are $X_{\rm alm}0.56-0.65$, $X_{\rm prp}0.04-0.16$, $X_{\rm grs}0.21-0.33$ and $X_{\rm sps}0.01-0.08$ (Fig.8, Table 1). TiO₂ contents are less than 0.2 wt%.

Sodic pyroxene

Most of the sodic pyroxenes in the matrix show a zonal structure with increasing $X_{\rm jd}$ and decreasing $X_{\rm ae}$ from core to mantle (Fig. 9). The zoned grains are sometimes mantled by a relatively jadeite-poor outermost rim. The matrix sodic pyroxenes have a relatively wide compositional range of $X_{\rm jd}0.29-0.43$, $X_{\rm aug}0.43-0.56$, $X_{\rm ae}$ 0.05-0.20 (Fig. 10). Their Mg# value is also variable from 0.78 to 0.91. Sodic pyroxenes included in the mantle part of garnet are almost homogeneous, and have composition ranges of $X_{\rm jd}0.38-0.41$, $X_{\rm aug}0.44-0.52$, $X_{\rm ae}0.07-0.17$ and Mg# = 0.81-0.82, which overlap those of jadeite-richer rims of matrix phases (Fig. 10, Table 1). TiO₂ and MnO contents are less than 0.3 and 0.1 wt%, respectively.

Amphibole

Amphiboles in the matrix occur as distinct composite grains showing wide compositional ranges reaching from sodic, through subcalcic, to calcic amphiboles (Fig. 11, Table 2). The glaucophane core of the composite grains is weakly zoned with decreasing Al and increasing Fe and Ca outwards, and its Y_{Al} [= $^{[6]}$ Al/($^{[6]}$ Al + Fe $^{3+}$)] and Mg# are 0.76–0.88 and 0.77–0.85, respectively (Fig. 11b). The winchite/barroisite mantle mostly shows compositional ranges of Si = 7.31–7.73 per formula unit (pfu), $^{[B]}$ Na = 0.72–1.03 pfu and $^{[A]}$ (Na + K) = 0.12–0.34 pfu. Si-poor amphiboles that occur at the outermost rim of the composite amphibole (Fig. 4d) and the interface between garnet and barroisite (Fig. 5) have Si = 6.05–7.08 pfu, $^{[B]}$ Na = 0.42–1.01 pfu and $^{[A]}$ (Na + K) = 0.44–0.86 pfu. Later stage amphiboles after garnet and omphacite show distinct compositional ranges of pargasite [Si = 5.85–6.29 pfu, $^{[B]}$ Na = 0.27–0.42 pfu and $^{[A]}$ (Na + K) = 0.81–0.94 pfu] and barroisite/edenite [Si = 6.14–6.96 pfu, $^{[B]}$ Na = 0.45–1.01 pfu and $^{[A]}$ (Na + K) = 0.44–0.86 pfu], respectively.

Amphiboles included in garnet are compositionally variable from barroisite/katophorite to taramite. They are grouped into Si-rich (Si > 7.1 pfu) and Si-poor (Si < 7.1 pfu) phases on the basis of composition and texture. The former-type inclusions are relatively large grains of 200–300 µm in length and have limited compositional ranges of Si = 7.12–7.39 pfu, $^{[B]}$ Na = 0.83–0.96 pfu and $^{[A]}$ (Na + K) = 0.17–0.28 pfu. The Si-rich inclusions show similar Si, $^{[B]}$ Na and $^{[A]}$ (Na + K) contents to barroisitic mantle of matrix amphiboles, and their Mg# (0.63–0.74) is distinctly lower than that of the matrix barroisite (0.68–0.86). The Si-poor inclusions occur as small grains of 10–30 µm in diameter and have scattered compositional ranges of Si = 6.09–7.04 pfu, $^{[B]}$ Na = 0.43–1.02 pfu and $^{[A]}$ (Na + K) = 0.34–0.78 pfu which are similar to those of the Si-poor outermost rim of zoned matrix amphibole. Such a Si-poor amphibole also occurs as rims around the Si-rich large inclusions. Cracks commonly develop in the host garnet around amphibole inclusions. Thus (1) the Si-poor parts of amphibole inclusions are interpreted as those recrystallizing coevally with the formation stage of matrix katophorite/edenite/taramite, and (2) the Si-rich barroisitic cores of large inclusions possibly preserve amphibole compositions of the prograde stage.

Epidote

 $Y_{\rm Fe}$ [=Fe³⁺/(Fe³⁺ + Al + Cr)] of epidote included in garnet is variable from 0.19 to 0.30 (0.24 in average). The matrix epidote is slightly Al-richer ($Y_{\rm Fe}$ = 0.18–0.26 and 0.21 in average) than the inclusion epidote (Table 1). The vein epidote is distinctly Al-poorer (0.35–0.36) than other epidotes.

Metamorphic evolution of the eclogitic xenolith

The eclogite xenolith well preserves the textural and compositional characteristics suggesting reaction relations of minerals and a P–T path during HP metamorphism. Table $\underline{3}$ summarizes the evolution of mineral parageneses during the prograde and retrograde evolution stages which are related to subduction and exhumation, respectively.

Subduction stage

The zonal structure of garnet with increasing X_{prp} and decreasing X_{sps} from core to rim may suggest a prograde formation of garnet (Fig. 7). The garnet core includes epidote, chlorite and

barroisite, and the Mg-rich and Ca-poor mantle characteristically contains omphacite inclusions. The garnet mantle contains rare inclusions (see Fig. 7), and it is difficult to identify stable amphibole during the garnet mantle formation. The comparison between amphibole included in garnet core and zoned amphibole in the matrix, however, implies that sodic amphibole was possibly stable during the later stages of garnet crystallization. These facts suggest that during garnet formation metamorphic conditions shifted from the high-P greenschist/low-P blueschist facies to blueschist/low-T eclogite facies, and the assemblage of garnet + omphacite + glaucophane + rutile + epidote + quartz was stable at later subduction stage and/or peak metamorphic stages. The compositional change of amphibole from winchite/barroisite to glaucophane during prograde stage is well documented in glaucophane-eclogites from some HP metamorphic belts such as the Western Norway (Krogh 1980), NW Himalaya (de Sigoyer et al. 1997) and Sanbagawa (Aoya et al. 2003). The Sanbagawa example has recorded a very steep subduction-stage P-T path with dP/dT > 0.7 GPa/100°C (Aoya et al. 2003).

Temperature conditions were estimated using the garnet–clinopyroxene Fe–Mg geothermometer as following Powell (1985), Krogh Ravna (2000), Nakamura and Hirajima (2005), and Ellis and Green (1979) calibrations with activity models of Holland (1990) for clinopyroxene and of Berman and Aranovich (1996), Ganguly et al. (1996) and Mukhopadhyay et al. (1997) for garnet. The calculated T conditions range from 415 to 515°C at P = 1.5 GPa for average compositions of garnet outermost rim and jadeite-rich parts of omphacite ($X_{jd} = 0.4$) depending on the employed calibrations. Coexisting glaucophane, epidote, omphacite and quartz other than garnet were stable at the peak metamorphic stage, and thus the minimum and maximum pressure conditions of this stage can be defined by the following reactions, respectively:

```
albite = jadeite + quartz (Holland 1980)
and
omphacite + lawsonite = clinozoisite + glaucophane + quartz + H<sub>2</sub>O (Evans 1990;
Miyazaki et al. 1996).
```

The assemblages of the right-hand sides for these two reactions were stable at the peak metamorphic stage. Thus the minimum and maximum pressure conditions are estimated at 1.1 and 1.9 GPa at T = 500°C, respectively, for the average compositions of glaucophane, matrix epidote ($Y_{\rm Fe} = 0.21$) and jadeite-rich parts of omphacite using Thermocalc 3.2 and AX2.2 (Holland and Powell 1998). The combinations of the garnet–clinopyroxene Fe–Mg geothermometer and these net transfer reactions give possible P-T ranges of 0.9–2.1 GPa and 400–530°C (Fig. 12) for the peak subduction stage, which is consistent with the stability field of a glaucophane + epidote + quartz + H₂O assemblage simulated for an idealized basaltic system (Evans 1990).

Exhumation stage

The compositional evolution of amphibole during exhumation is summarized as glaucophane \rightarrow winchite/barroisite \rightarrow katophorite/edenite/taramite. The initial replacements of glaucophane by subcalcic amphibole are frequently described for HP metamorphic rocks suggesting a lower P/T eclogite, epidote–amphibolite and/or higher-P greenschist facies overprint during exhumation (e.g. Krogh 1980; de Sigoyer et al. 1997; Matsumoto et al. 2003; Ota et al. 2004). This replacement was possibly related to the reaction:

Thin bands of katophorite and less silicic amphiboles occur (1) around winchite/barroisite composite grains (Fig. 4), (2) at the interface between garnet and barroisite and (3) in veins (Fig. 5). These amphiboles are distinctly richer in Ca-tschermakite and edenite components than winchite/barroisite formed at the earlier stage of exhumation. This mineralogical succession suggests that the studied sample has experienced a relatively high temperature metamorphic event under epidote—amphibolite and/or amphibolite facies conditions at the latest stage of exhumation. Pargasite pseudomorphs after garnet also show a similar event. It seems that this process can be compared to that of the eclogitic xenoliths described in the ultramafic Raobazai complex of the Central Dabieshan Domain. Thus, reequilibrium under the epidote—amphibolite or higher-grade conditions were overprinted on these eclogites during the late phase of metamorphism (Tsai and Liou 2000; Xiao et al. 2001; Fig. 1).

Chronological constraints

Several metamorphic and magmatic samples from the Central Dabieshan Domain were collected in order to place age constraints on the tectono-metamorphic and cooling evolution of the rocks. These samples, located in Fig. 1, include two granites (samples DB122 and DB 135) and a decameter-sized marble restite in the non-foliated migmatite (DB121), which crops out near the Mesozoic granite. The sample DB 135 is a biotite-hornblende granite which encloses the above studied eclogite xenolith. Earlier U/Pb and Rb/Sr dating on primary magmatic titanite and biotite from a felsic part of granodiorite, such as that shown in the photograph of Fig. 3, were undertaken to confirm the timing of the granite formation (Faure et al. 2003). The five identical titanite U/Pb analyses yielded a mean age of $118.1 \pm 1.9 \ (2\sigma) \ Ma$ and six biotite + K-feldspar fractions define a Rb/Sr isochron age of $102.4 \pm 2.2 \ (2\sigma) \ Ma$, yielding a Sr_i of 0.70684 ± 0.00003 .

The samples of DB121 DB122 were selected for ⁴⁰Ar/³⁹Ar population dating. Whole rocks were crushed, sieved and individual grains of biotite, muscovite and amphibole were chosen under binoculars. All separates were irradiated, in a single irradiation, at the Ford Nuclear reactor at the University of Michigan in position L 67. The analytical device and procedures used in the ⁴⁰Ar/³⁹Ar laboratory of the University of Blaise Pascal of Clermont-Ferrand are similar to that described in Faure et al. (2003). The age spectra are shown in Fig. 13.

Cretaceous ages have been obtained whether the analyzed minerals come from the pluton or from the marble restite in the migmatite. In most cases, the good plateaus suggest geologically significant ages. The ages from 109 to 112 Ma seem significant with amphiboles (DB122) and muscovite (DB121) (Fig. 13) but the inverse isochrons suggest that excess argon may be present in both of those samples, suggesting younger ages of ca. 106 Ma, thus tightening the cluster of ages. Finally, the DB122 biotite spectrum appears highly scattered and geologically meaningless. This is probably an effect of partial alteration rather than a thermal loss, as suggested in the complex but correlated K/Ca pattern (Fig. 13). Analytical data are represented in Table 4.

Discussion Metamorphic *P-T* conditions/thermobarometric constraints

Petrological results show that the eclogite xenolith had recorded a wide spectrum of metamorphic conditions that comply with subduction and exhumation processes. The prograde formation of garnet and its inclusions (Figs. 7, 8) show the prograde metamorphism corresponding to subduction process (Fig. 12). The peak metamorphic stage is estimated at 0.9-2.1 GPa and 390-530°C by mineral composition. The progressive evolution from glaucophane \rightarrow winchite/barroisite \rightarrow katophorite/edenite/taramite indicates a subsequent reequilibrium during exhumation. The zoned amphiboles imply two possible P-T paths of the eclogite xenolith as follows. The first model is a simple clockwise path involving a long thermal reequilibration under epidote-amphibolite facies or higher-grade conditions during exhumation like the south Dabieshan "cold" (HP) eclogite zone of Zhujiachong (Castelli et al. 1998) and Huangzhen (Franz et al. 2001) area. In this model, the subcalcic and calcic amphiboles around glocophane core are considered to have formed during adiabatic exhumation (Fig. 12, P-T path (1)). The second model emphasizes (1) the formations of winchite/barroisite prior to those of katophorite/edenite and less silicic amphiboles (Fig. 4), (2) the occurrences of taramite and pargasite at the interface between garnet and barroisite and as vein phase (Fig. 5), and pargasite pseudomorph after garnet. These textural and chemical characteristics of the matrix amphiboles imply a possibility that the eclogite xenolith has experienced temperature increase at later stage of exhumation (Fig. 12, P-T path (2)). This interpretation is quite similar to the case of blueschist facies rocks in the Tinos Island of the Agean domain (Parra et al. 2002). We have no definite evidence to evaluate which model is appropriate for exhumation P-T path of the xenolith. However, the second model of P-T path is more likely, and the inferred temperature increase at the latest stage of exhumation is likely associated to the regional migmatization which is a typical feature of the Central Dabieshan Domain based on the following lines of evidence: (1) the main deformation related to exhumation occurred before the migmatization and granitization, as discussed in the following chapter and (2) the inferred temperature increase at the latest stage of exhumation is typical in the Central Dabieshan Domain, and is absent in the South Dabieshan Domain which records no evidence of migmatization (Tsai and Liou 2000; Xiao et al. 2001; Liu et al. 2001).

Through the detailed analysis of the eclogite xenolith in the Mesozoic granite, we can describe a possible metamorphic trajectory consisting of relatively steep subduction stage P-T path followed by a relatively high temperature metamorphic event at the latest stage of exhumation. This allows us to propose a comprehensive tectonic evolution of Central Dabieshan Domain.

Thermal history of the gneiss dome in Central Dabieshan Domain

Since titanite is a primary magmatic phase in the felsic granitic rocks, the 118.1 ± 1.9 Ma age can be interpreted to date crystallisation of the felsic magma, whereas the Rb/Sr age of 102.4 ± 2.2 Ma dates the time at which the solid rock cooled below 250° C. The Sr_i of 0.7068 defined by the K-feldspar-biotite isochron indicates that the protolith gneisses were derived either from crustal material having a few hundred million years of crustal residence time or by the mixing of mantle melts with crust of much older, possibly Paleoproterozoic in age. Given the fact that the 40 Ar 39 Ar ages free of excess 40 Ar lie between the 118 Ma U/Pb and 102 Ma Rb/Sr ages, simple cooling during exhumation seems to be the most plausible explanation for

the age spectra. This is also consistent with the general assumption that Ar closure temperatures for amphiboles and white micas lie between roughly 530 and 300°C, being higher than that of Rb/Sr closure at ≈250°C in biotite, yielding actually the youngest age (Harrison 1981; Dahl 1996). Given the entire set of Cretaceous ages from Central Dabieshan Domain (Fig. 1), the 118 Ma age for granite is significantly younger than 135–126 Ma zircon ages determined for the emplacement of gabbroic to granitic bodies within the gneissic part of the dome (Hacker et al. 1996, 1998; Xue et al. 1997; Xiao et al. 2001). Early intrusions (135–130 Ma) are deformed, whereas younger bodies such as our 118 Ma granodioritic pluton exhibit perfectly preserved and undeformed magmatic mineral assemblages, strengthening the view that intrusion occurred essentially after regional ductile deformation or at its very end. This confirms the structural observation that magmatism occurred prior to, as well as after, main ductile deformation, lasting for a considerable period of time, i.e., at least between 135 and 118 Ma. The presence of eclogite xenoliths in the felsic part of the granodiorite suggests that melts may have been formed in medium crustal levels, from where they migrated into the presently exposed level of country gneisses.

Figure 14 shows two different cooling stages in the thermal history of the gneiss dome derived from our dating results from Central Dabieshan Domain. To construct the path, a minimum blocking temperature of 650°C was used for the U/Pb system in titanite (Zhang and Schärer 1999), 530°C for the K-Ar chronometer in amphiboles (Harrison 1981; Dahl 1996), 350°C for muscovite (Purdy and Jäger 1976), and 300°C for Rb/Sr in biotite yielding a smooth cooling rate of 22°C per million years. High temperatures in excess of minimum melting conditions of crustal rocks must have governed the thermal regime prior to 118 Ma, lasting at least from 135 to 118 Ma, to explain gabbro to granite emplacement during this period of time. The presence of gabbro plutons also shows that mantle derived basaltic magmas intruded into the gneiss complex, which is a strong argument favoring a magmatic underplating in relation to continental rifting causing migmatization and dome formation.

Tectonic significance of the survival eclogite xenolith in a Cretaceous granite

Our results show that HP metamorphic rocks extended far to the north of the present exposures of the HP–UHP metamorphic unit of Dabieshan massif. It is likely that the entire Central Dabieshan Domain experienced the HP–UHP metamorphism before migmatization and emplacement of the Mesozoic granite. As described in the petrology section, the eclogite xenoliths in the granite pluton of the Central Dabieshan Domain were strongly hydrated under the epidote–amphibolite facies and higher-metamorphic grade. This fact demonstrates that the Central Dabieshan Domain underwent an exhumation process similar to the HP–UHP metamorphic units of the South Dabieshan Domain and implies that these two domains of the Dabieshan massif have the same geodynamic background characterized by a HP or even an UHP metamorphic evolution. This conclusion is derived not only from the trajectory of the *P–T* path of eclogites but also from the architecture and tectonic evolution of the Dabieshan massif (Faure et al. 2003; Lin et al. 2005a, b).

Conclusions

The petrological and mineralogical data of the eclogite xenolith, together with the geochronological results for its host granite, indicate that the eclogite has recorded prograde and retrograde metamorphic processes during subduction and exhumation stages prior to its trapping by an ascending granitic pluton in Early Cretaceous times. We can conclude that the Central Dabieshan Domain experienced the same regional HP-UHP eclogitic metamorphism and subsequent exhumation as the Southern Dabieshan Domain. However, conversely to the Southern Domain, in the Central Dabieshan Domain, these early evolutions are almost completely erased by the crustal melting that gave rise to migmatization and granite emplacement. A tentative geodynamic model (Fig. 15) based on the above presented petrological and geochronological works of the eclogitic xenolith and our previous structural data (Faure et al. 1999, 2003) exhibits a more reasonable tectonic evolution of the Dabieshan massif:

- (a) Continental subduction: According to the paleomagnetic and palaeogeographic results (Lin et al. 1985; Enkin et al. 1992), collision between the NCB and SCB occurred in the Late Permian-Early Triassic. This convergence led to the closure of the Paleo-Qinling Ocean and northward subduction of the SCB under the NCB. During the Triassic, the continental subduction between the NCB and SCB commenced (Gilder and Courtillot 1997) with the slab subduction partly descending more than 100 km (Xu et al. 1992; Ye et al. 2000). During the Late Triassic continental subduction, the SCB crust was sliced along the south directed thrusts (Fig. 15a, SZ and XMF) (Fig. 15a).
- (b) Syn-convergence exhumation: Contemporaneous with the subduction of the SCB, the HP and UHP metamorphic rocks were steadily exhumed to the subsurface. As convergence proceeded with southward thrusting in the south part of the Dabieshan, the earlier thrust zones, such as the Xiaotian-Mozitan fault, were reworked as normal faults. This event took place between 240 and 218 Ma (Okay et al. 1993; Hacker et al. 1996; Rowley et al. 1997) (Fig. 15b).
- (c) Syn-convergence exhumation and Doming: Accompanying the continental subduction, the HP and UHP metamorphic rocks exhumed to the surface and the central part of the Dabieshan massif developed a domal structure. The eclogitized continental crust widely occupied the Central and South Domain. During the exhumation, the HP and UHP eclogite experienced the regional retrograde metamorphic overprint (Fig. 15c).
- (d) and (e) Migmatization and plutonism: This final architecture of the Dabieshan massif was completed during the Cretaceous extensional event. Some of the older ductile low-angle normal faults (e.g., Xiaotian-Mozitan and Shangma faults, Fig. 1) were reworked under brittle conditions to form the border faults of half-grabens filled by continental red beds. At the same time, a huge mass of migmatite developed in the Central Dabieshan Domain (Fig. 15d). Crustal melting, possibly assisted by fluid circulations, dominantly took place at the expense of Al-rich rocks such as orthogneiss and their metasedimentary host-rocks (Fig. 15d, e).

The emplacement of the granodioritic plutons corresponds to the well-known Yanshanian event in Eastern China (Fig. 15e). The widespread development of syntectonic plutons, lava flows, extensional graben or half graben continental basins and more rarely, metamorphic core complexes in many parts of the Eastern margin of Eurasia is interpreted as due to a large-scale continental extension (e.g., Ren et al. 2002; Meng et al. 2003 and enclosed references). Although very important in the building of the eastern margin of the Eurasian continent, the geodynamic setting of this world-class magmatic province is not well understood yet. However, it might explain the origin of heat advection and fluid transfer from mantle to lower crust, necessary to trigger the Cretaceous magmatism, crustal softening and continental break up. A detailed discussion of these models is beyond the scope of this paper. In the present

state of knowledge, we consider that additional investigations are necessary in order to reach a satisfactory understanding of the geodynamic significance of the continental-scale Mesozoic extension in East Asia.

Acknowledgments

The results presented in this study are issued from the National Key Basic Research Program (Grant No. 2005CB422101) and NSFC (40202021, 40472116). JSPS is acknowledged for providing a Grant of Postdoctoral Fellowship for Foreign Researchers (14–02060 to W.L.) and Grant-in-Aid for Scientific Research (14540448 and 18340172 to M.E.). We are indebted to P. O'Brian and S. Guillot for careful review, constructive criticism, and helpful suggestions.

References

Ai Y (1994) A revision of the garnet-clinopyroxene Fe²⁺–Mg exchange geothermometer. Contrib Miner Petrol 115:467–473

Aoya M, Uehara S, Matsumoto M, Walli SR, Enami M (2003) Subduction-stage pressure—temperature path of eclogite from the Sambagawa Belt; prophetic record for oceanic-ridge subduction. Geology 31:1045–1048

Berman RG, Aranovich LY (1996) Optimized standard state and solution properties of minerals; I, Model calibration for olivine, orthopyroxene, cordierite, garnet, and ilmenite in the system FeO–MgO–CaO–Al₂O₃–TiO₂–SiO₂. Contrib Miner Petrol 126:1–24

BGMR-Anhui, Bureau of Geology and Mineral Resources (1987) Regional geology of Anhui Province. Geol Mem, Geol Pub House, Beijing, Vol. 5, pp 1–721

BGMR-Hubei, Bureau of Geology and Mineral Resources (1990) Regional geology of Hubei Province. Geol Mem, Geol Pub House, Beijing, Vol. 20, pp 1–705

Carswell DA (1990) Eclogite and the eclogite facies: definitions and classification. In: Carswell DA (ed) Eclogite facies rocks. Blackie, Glasgow, pp 1–13

Castelli D, Rolfo F, Compagnoni R, Xu S (1998) Metamorphic veins with kyanite and quartz in the Zhu-Jia-Chong, Dabie Shan, China. Isl Arc 7:159–173

Coleman RG, Wang X (1995) Overview of the Geology and tectonics of UHPM. In: Coleman RG, Wang X (eds) Ultrahigh pressure metamorphism. Cambridge University Press, Cambridge, pp. 1–32

Coleman RG, Lee DE, Beatty LB, Brannock WW (1965) Eclogites and eclogites; their differences and similarities. Geol Soc Am Bull 76:483–508

Cong B, Wang Q (1994) Review of UHP rocks in China. Chin Sci Bull 39:2214–2218

Cong B, Wang Q (1996) A review on research of UHPM rocks in the Dabieshan-Sulu region. In: Cong B (eds) Ultrahigh-pressure metamorphic rocks in the Dabieshan-Sulu region of China. Science Press, Beijing pp. 8–26

Cong B, Wang Q (1999) The New advantage in ultrahigh pressure metamorphic region in Dabie-Sulu Mountains. Chin Sci Bull 44:1127–1141

Dahl PS (1996) The effects of composition on retentivity of argon and oxygen in hornblende and related amphiboles: a field-tested empirical model. Cosmochim Acta 60:3687–3700

de Sigoyer J, Guillot S, Lardeaux JM, Mascle G (1997) Glaucophane-bearing eclogites in the Tso Morari Dome (eastern Ladakh, NW Himalaya). Eur J Miner 9:1073–1083

Deer WA, Howie RA, Zussman J (1997) Double-chain silicates. Rock-forming minerals, Vol. 2B. Longman, London, pp 1–764

Dong S, Gao R, Cong B, Zhao Z, Liu X, Li S, Li Q, Huang D (2004) Crustal structure of the southern Dabie ultrahigh-pressure orogen and Yangtze foreland from deep seismic reflection profiling. Terra Nova 16:319–324

Eide EA, McWilliams MO, Liou JG (1994) 40 Ar/ 39Ar geochronology and exhumation of high-pressure to ultrahigh-pressure metamorphic rocks in east-central China. Geology 22:601–604

Ellis DJ, Green DH (1979) An experimental study of the effect of Ca upon the garnet clinopyroxene Fe–Mg exchange equilibria. Contrib Miner Petrol 71:13–22

Enkin R, Yang ZY, Chen Y, Courtillot V (1992) The Paleomagnetic constraints on the geodynamic history of the major blocks of China for the Permian to the present. J Geophys Res 97:13,953–13,989

Ernst WG, Liou JG (1999) Overview of UHP metamorphism and tectonics in well-studied collisional orogens. Int Geol Rev 41:477–493

Evans BW (1990) Phase relations of epidote-blueschists. Lithos 25:3–23

Faure M, Lin W, Scharer U, Shu L, Sun Y, Arnaud N (2003) Insight into continental subduction and exhumation of UHP rocks from structural and radiometric data of the Dabieshan (E. China). Lithos 70:213–241

Faure M, Lin W, Shu L, Sun Y (1999) Tectonics of the Dabieshan (eastern China) and possible exhumation mechanism of ultra high-pressure rocks. Terra Nova 11:251–258

Franz L, Romer RL, Klemd R, Schimd R, Oberhanshli R, Wagner T, Dong S (2001) Eclogite-facies quartz veins within metabasites of the Dabie Shan (eastern China): pressure-temperature-time-deformation path, composition of the fluid phase and fluid flow during exhumation of high-pressure rocks. Contrib Miner Petrol 141:322–346

Ganguly J, Cheng W, Tirone M (1996) Thermodynamics of aluminosilicate garnet solid solution: new experimental data, an optimized model, and thermometric applications. Contrib Miner Petrol 126:137–151

Gilder S, Courtillot V (1997) Timing of the North-South China collision from new middle to late Mesozoic Paleomagnetic data from the North China Block. J Geophys Res 102:17713–17727

Griffin WL, O'Reilly SY, Pearson NJ (1990) Eclogite stability near the crust-mantle boundary. In: Carswell DA (ed) Eclogite facies rocks. Blackie, Glasgow, pp 291–314

Hacker BR, Ratschbacher L, Webb L, Ireland T, Walker D, Suwen D (1998) U/Pb zircon ages constrain the architecture of the ultrahigh-pressure Qinling-Dabie Orogen, China. Earth Planet Sci Lett 161:215–230

Hacker BR, Wang X, Eide EA, Ratschbacher L (1996) The Qinling-Dabie ultrahigh-pressure collisional orogen. In: Yin A, Harrison TM (eds) Tectonic evolution of Asia. Cambridge University Press, Cambridge, pp 345–370

Harrison TM (1981) Diffusion of ⁴⁰Ar in hornblende. Contrib Miner Petrol 78:324–331

Holland TJB, Powell R (1998) An internally consistent thermodynamic data set for phases of petrological interest. J Metamorph Geol 16:309–343

Holland TJB (1990) Activities of components in omphacitic solid solutions. An application of Landau theory to mixtures. Contrib Miner Petrol 105:446–453

Holland TJB (1980) The reaction albite = jadeite + quartz determined experimentally in the range 600–1200°C. Am Miner 65:129–134

Kretz R (1983) Symbols for rock-forming minerals. Am Miner 68:277–279

Krogh Ravna E (2000) The garnet-clinopyroxene Fe²⁺–Mg geothermometer: an updated calibration. J Metamorph Geol 18:211–219

Krogh EJ (1980) Geochemistry and petrology of glaucophane-bearing eclogites and associated rocks from Sunnfjord, western Norway. Lithos 13:355–380

Leake BE, Woolley AR, Arps CES, Birch WD, Gilbert MC, Grice JD, Hawthorne FC, Kato A, Kisch HJ, Krivovichev VG, Linthout K, Laird J, Mandarino J, Maresch WV, Nickel EH, Schumacher JC, Smith DC, Stephenson NCN, Ungaretti L, Whittaker EJW, Youzhi G (1997) Nomenclature of amphiboles: report of the subcommittee on amphiboles of the International Mineralogical Association Commission on new minerals and mineral names. Miner Mag 61:295–321

Lin JL, Fuller M, Zhang WY (1985) Preliminary Phanerozoic polar wander paths for the North and South China Blocks. Nature 313:444–449

Lin W, Wang QC, Shi Y (2005a) Architecture, kinematics and deformation analysis in Dabie-Sulu collision zone. Acta Petrol Sin 21:1195–1214

Lin W, Faure M, Wang QC, Arnaud N (2005b) Tectonic evolution of Dabie Orogeny, in the view from polyphase deformation of Beihuaiyang Metamorphic zone. Sci China (D) 48:886–899

Liu Y, Xu S, Li S, Jiang L, Chen G, Wu W (2001) Tectonic setting and cooling history of eclogites from Northern Dabie Mountains. Earth Sci J China Univ Geosci 28:11–16

Matsumoto M, Wallis S, Aoya M, Enami M, Kawano J, Seto Y, Shimobayashi N (2003) Petrological constraints on the formation conditions and retrograde *P*–*T* path of the Kotsu eclogite unit, central Shikoku. J Metamorph Geol 21:363–376

Mattauer M, Matte P, Maluski H, Xu Z, Zhang QW, Wang YM (1991) Paleozoic and Triassic plate boundary between North and South China: new structural and radiometric data on the Dabie-shan, eastern China. C R Acad Sci Ser II 312:1227–1233

Meng Q, Hu J, Jin J, Zhang Y, Xu D (2003) Tectonics of the late Mesozoic wide extensional basin system in the China-Mongolia border region. Basin Res 15:397–415

Miyashiro A (1994) Metamorphic petrology. UCL Press, London pp 1–404

Miyazaki K, Zulkarnain I, Sopaheluwakan J, Wakita K (1996) Pressure–temperature conditions and retrograde paths of eclogites, garnet-glaucophane rocks and schists from South Sulawesi, Indonesia. J Metamorph Geol 14:549–563

Mukhopadhyay B, Holdaway MJ, Koziol AM (1997) A statistical model of thermodynamic mixing properties of Ca–Mg–Fe²⁺ garnets. Am Miner 82:165–181

Nakamura D, Hirajima T (2005) Experimental evaluation of garnet-clinopyroxene thermometry as applied to eclogites. Contrib Miner Petrol 150:581–588

Nixon PH (eds) (1987) Mantle xenoliths. Wiley, New York, pp 1–844

Okay AI, Sengör AMC, Satir M (1993) Tectonics of an ultrahigh-pressure metamorphic terrane: the Dabie Shan/Tongbai shan orogen, China. Tectonics 12:1320–1334

Okay AI, Sengör AMC (1992) Evidence for intracontinental thrust related exhumation of the ultrahigh-pressure rocks in China. Geology 20:411–414

Ota T, Terabayashi M, Katayama I (2004) Thermobaric structure and metamorphic evolution of the Iratsu eclogite body in the Sanbagawa belt, central Shikoku, Japan. Lithos 73:95–126

Parra T, Vida IO, Jolivet L (2002) Relation between the intensity of deformation and retrogression in blueschist metapelites of Tinos Island (Greece) evidenced by chlorite-mica local equilibria. Lithos 63:41–66

Peacock SM (1993) The importance of the blueschist → eclogite dehydration reactions in subducting oceanic crust. Geol Soc Am Bull 105:684–694

Powell R (1985) Regression diagnostics and robust regression in geothermometer/geobarometer calibration: the garnet-clinopyroxene geothermometer revisited. J Metamorph Geol 3:231–243

Purdy JW, Jäger E (1976) K-Ar ages on rock-forming minerals from the Central Alps. Mem Inst Geol Min Univ Padova 30:1-34

Ren J, Kensaku T, Li S, Zhang J (2002) Late Mesozoic and Cenozoic rifting and its dynamic setting in Eastern China and adjacent areas. Tectonophysics 344:175–205

Rowley DB, Xue F, Tucker RD, Peng ZX, Baker J, Daveis A (1997) Ages of Ultrahigh Pressure Metamorphism and Protolith Orthogneisses form the Eastern Dabieshan: U/Pb Zircon Geochronology. Earth Planet Sci Lett 151:191–203

Tsai Ch, Liou JG (2000) Eclogite-facies relics and inferred ultrahigh-pressure metamorphism in the North Dabie Complex, central-eastern China. Am Miner 85:1–8

Wang X, Liou JG (1991) Regional ultrahigh-pressure coesite-bearing eclogite terrane in central China: evidence from country rocks, gneiss, marble and metapelite. Geology 19:933–936

Xiao YL, Hoefs J, Van Den Kerkhof AM, Li SG (2001) Geochemical constraints of the eclogite and granulite facies metamorphism as recognized in the Raobazhai complex from North Dabieshan, China. J Metamorph Geol 18:3–19

Xu S, Liu Y, Jiang L, Su W, Ji S (1994) Tectonic regime and evolution of Dabie Mountains. Science Press, Beijing pp 1–175

Xu ST, Okay A, Ji S, Sengör AMC, Su W, Liu Y, Jiang L (1992) Diamond from Dabie Shan metamorphic rocks and its implication for tectonic setting. Science 256:80–82

Xue F, Rowley DB, Tucker RD, Peng Zh (1997) U-Pb zircon ages of granitoids rocks in the North Dabie Complex, eastern Dabie Shan, China. J Geol 105:744–753

Ye K, Cong B, Ye D (2000) The possible subduction of continental material to depths greater than 200 km. Nature 407:734–736

Yuan XC, Klemperer SL, Teng WB, Liu LX, Chetwin E (2003) Crustal structure and exhumation of the Dabie Shan ultrahigh-pressure orogen, eastern China, from seismic reflection profiling. Geology 31:435–438

Zhai M, Cong B, Zhang Q, Wang Q (1994) The northern Dabieshan terrain: a possible Andean-type arc. Int Geol Rev 36:867–883

Zhang LS, Schärer U (1999) Age and origin of magmatism along the Cenozoic Red River shear belt, China. Contrib Miner Petrol 134:67–85

Zhang RY, Liou JG, Tsai CH (1996) Petrogeneses of a high temperature metamorphic terrane: a new tectonic interpretation for the north Dabieshan, Central China. J Metamorph Geol 14:319–333

Figures

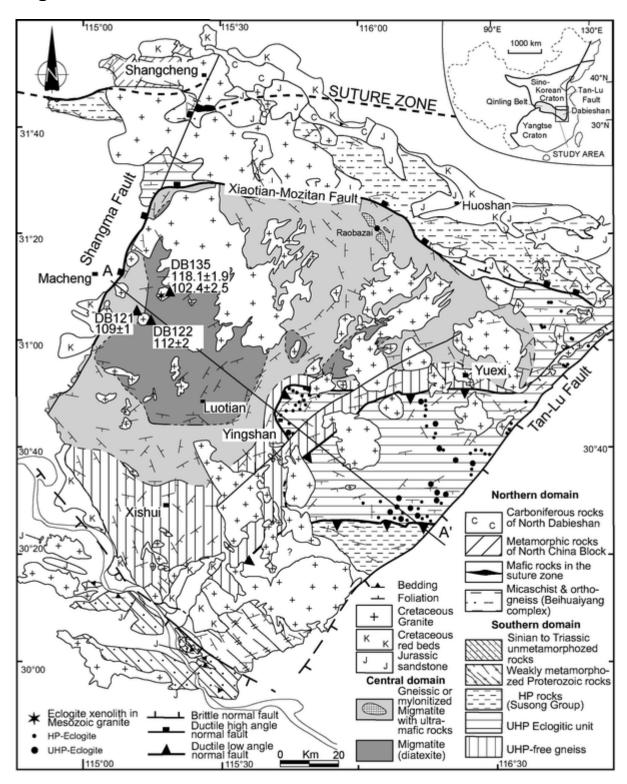


Fig. 1 Structural geological map of the Dabieshan (modified from Faure et al. 1999)

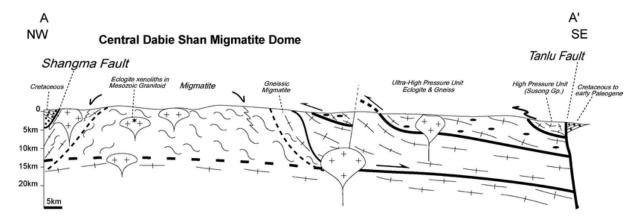


Fig. 2 Crustal scale cross-section of the Dabieshan parallel with the direction of regional kinematics




Fig. 3 Field-scale photographs. **a** Diatectic migmatite with restitic amphibolite, note the desultory arrangement of the amphibolite (North of Luotian city). The *arrows* show the restitic amphibolite; **b** Gneissic migmatite with restitic amphibolite, amphibolite oriented as boudins and rootless folds (South of Luotian city); **c** Eclogite and amphibolite xenoliths in the Cretaceous granodiorite of Central Dabieshan Domain, *E* eclogite, *A* amphibolite (West of Macheng city)




Fig. 4 Textural relationships of major phases in an eclogite xenolith from the Central Dabieshan Domain. a Back-scattered electron image showing the textural relationships among major constituent minerals. b NaK α , c CaK α , d AlK α and e FeK α X-ray mapping images of zoned glaucophane-barroisite-katophorite grain. *Brighter shades* indicate higher concentrations of element




Fig. 5 Back-scattered electron image showing textural relationship between barroisite and taramite in an eclogite xenolith from the Central Dabieshan. Taramite occurs as film at interface between garnet and barroisite and as vein phase

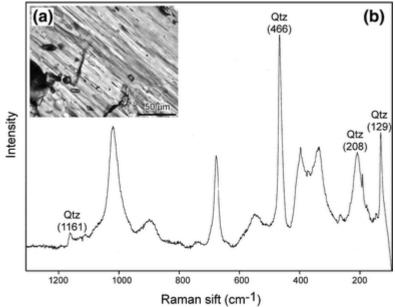


Fig. 6 a Photomicrograph of omphacite containing needle-like lamellae of quartz and b Raman spectrum of the quartz lamellae in an eclogite xenolith from the Central Dabieshan Domain. *Number in parenthesis* indicates major Raman shift of quartz




Fig. 7 a MgK α , b CaK α , c FeK α and d MnK α ?X-ray mapping images and e step scanning analyses of euhedral garnet in an eclogite xenolith from the Central Dabieshan Domain. *Brighter shades* indicate higher concentrations of element

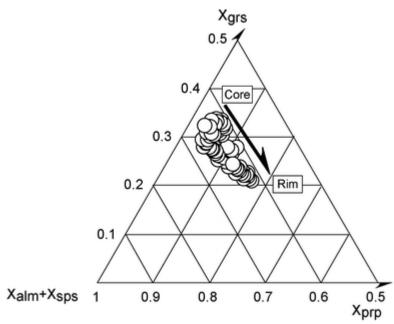


Fig. 8 Chemical composition of garnet in an eclogite xenolith from the Central Dabieshan Domain

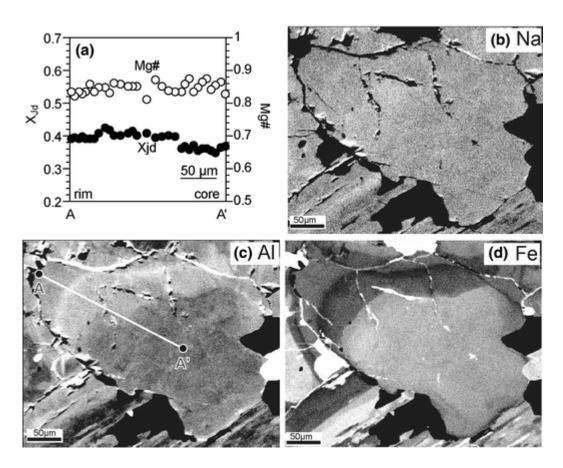


Fig. 9 a Step scanning analyses and b $NaK\alpha$, c $AlK\alpha$ and d $FeK\alpha$ X-ray mapping images of zoned sodic pyroxene in an eclogite xenolith from the Central Dabieshan Domain. *Brighter shades* indicate higher concentrations of element

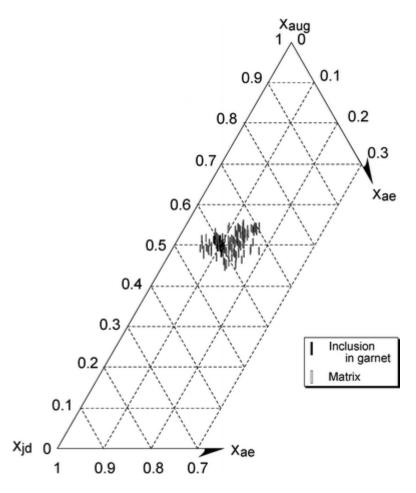


Fig. 10 Chemical compositions of sodic pyroxene in an eclogite xenolith from the Central Dabieshan Domain

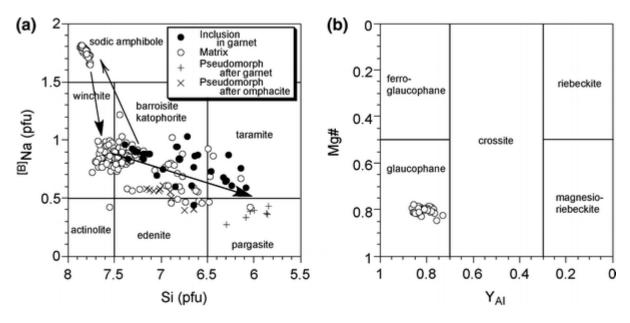


Fig. 11 a Chemical compositions of amphibole and **b** sodic amphibole in an eclogite xenolith from the Central Dabieshan Domain. *Simple arrows* show the prograde trajectory of the metamorphism and *black arrows* show the retrograde trace

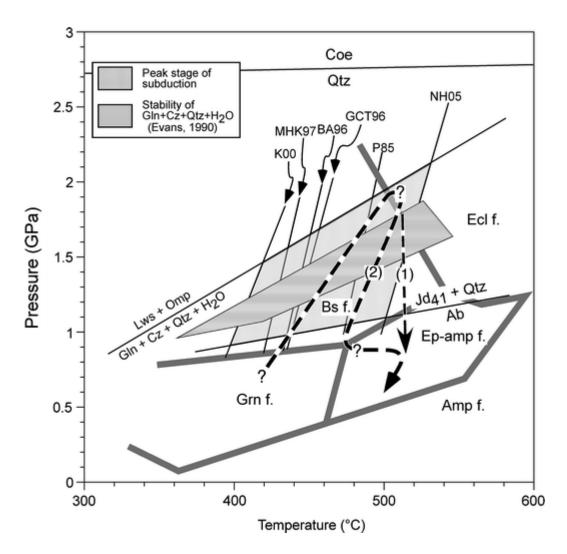


Fig. 12 *P–T* estimate for peak stage and inferred *P–T* path recorded in an eclogite xenolith from the Central Dabieshan Domain. Garnet-clinopyroxene geothermometers: A94, Ai (1994); K00, Krogh Ravna (2000); NH05, Nakamura and Hirajima (2005); BA96, GCT96 and MHK97, Ellis and Green (1979) calibration with garnet activity models of Berman and Aranovich (1996), Ganguly et al. (1996) and Mukhopadhyay et al. (1997) for garnet, respectively (see text). *Grn f* greenschist facies, *Ep-amp f* epidote–amphibolite facies, *Amp f* amphibolite facies, *Bs f* blueschist facies, *Ecl f* eclogite facies. Metamorphic facies boundaries are taken from Peacock (1993)

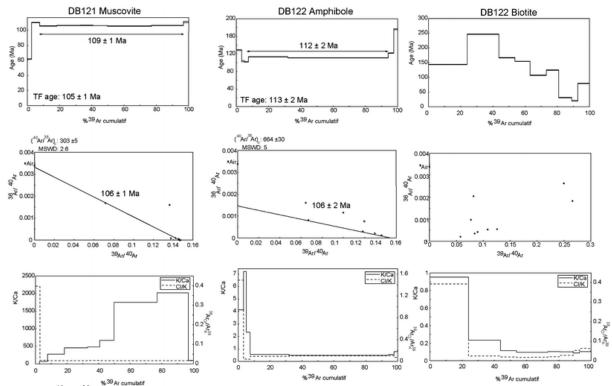


Fig. 13 ⁴⁰Ar/³⁹Ar age spectra, isochron result and Ca/K diagrams of muscovite from a marble restite in migmatite (DB 121), biotite and amphibole from that granodiorite (DB 122) which includes the eclogitic xenolith described in this paper. The samples coming from the Central Dabieshan Domain are located in Fig. 1. In spite of poorly defined plateau for the biotite, Cretaceous ages are indicated by muscovite and amphibole

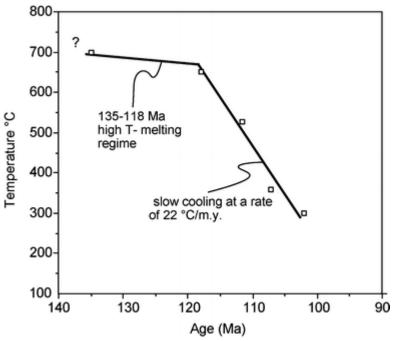


Fig. 14 Late Mesozoic thermal history of the Central Dabieshan Domain. The first stage from 135 to 118 Ma indicates high temperature conditions coeval with crustal melting and migmatization. The second part from 118 to 100 Ma corresponds to the slow cooling rate of 22°C/my. Temperature of 650°C was used for the U/Pb system in titanite (Zhang and Schärer 1999), 530°C for the K–Ar chronometer in amphiboles, 350°C for muscovite (Purdy and Jäger 1976), and 300°C for Rb/Sr in biotite

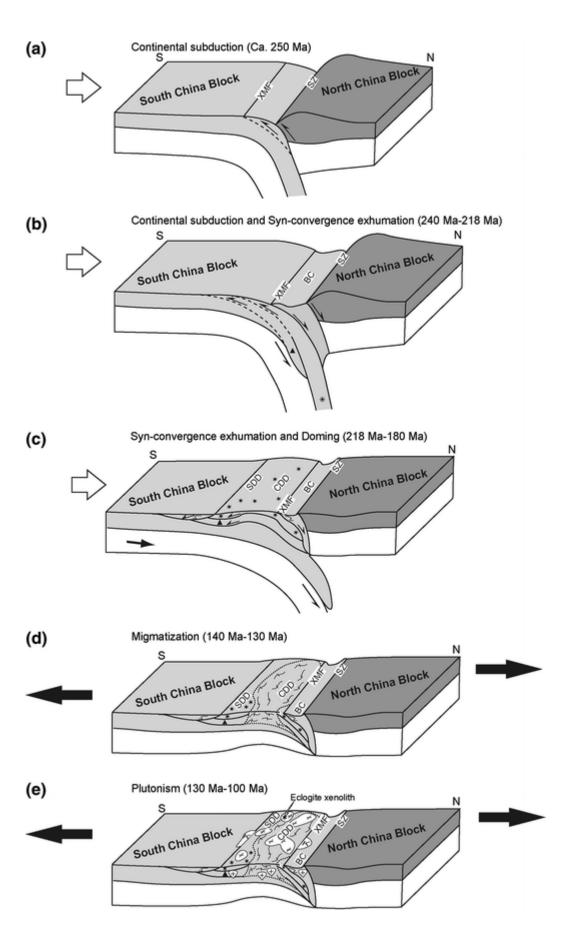


Fig. 15 Tentative geodynamic model of the Dabieshan with emphasis on the basis of the eclogite xenolith in the Mesozoic granite of Central Dabieshan Domain, the convergence between North and South China Block leads to oceanic (a) and continental subduction (b). c During the convergence and exhumation, the doming forms in the

Central domain. The eclogitized continental crust occupied the area corresponding to the Central and South Domain. **d**, **e** the final architecture of the Dabieshan massif was completed during the Cretaceous through migmatization and plutonism. The Moho offsets below the suture and the southern boundary of the Dabieshan orogen were inferred from the geophysical surveys (Yuan et al. <u>2003</u>; Dong et al. <u>2004</u>) (*Triangle* and *star-shape* symbol show different situations and eclogite during the plate subduction; *BC* Beihuaiyang Complex, *CDD* Central Dabieshan Domain, *SDD* South Dabieshan Domain, *SZ* Suture Zone, *XMF* Xiaotian-Mozitan fault)

Tables

Table 1 Representative analyses of garnet, omphacite and epidote in an eclogite xenolith from the Central Dabieshan Domain

Minetal mode	Garnet	t		Ompl	hacite	Epidote matrix	
Milletai moue	Core	Mantle	Rim	inc	Matrix		
wt%							
SiO ₂	37.8	37.9	38.0	55.2	55.9	37.7	
TiO ₂	0.18	0.08	0.01	0.09	0.04	0.09	
Al ₂ O ₃	21.2	21.2	21.5	9.42	9.75	25.6	
Cr ₂ O ₃	0.00	0.00	0.00	0.00	0.00	0.02	
Fe ₂ O ₃ ^c						10.1	
FeO ^a	25.6	28.2	27.6	6.50	5.40		
MnO	3.64	0.25	0.34	0.01	0.04	0.12	
MgO	0.97	2.76	4.03	8.14	8.36	0.05	
CaO	10.83	9.18	7.63	12.9	12.9	22.9	
Na ₂ O	0.00	0.00	0.00	7.31	7.11	0.00	
K ₂ O	0.00	0.00	0.00	0.00	0.00	0.00	
Total	100.22	99.57	99.11	99.57	99.50	96.58	
Formulae							
Si	3.01	3.01	3.01	1.98	2.00	3.00	
Ti	0.01	0.01	0.00	0.00	0.00	0.01	
Al	1.99	1.98	2.01	0.4	0.41	2.40	
Cr	0.00	0.00	0.00	0.00	0.00	0.00	
Fe ³⁺				0.11^{b}	0.08^{b}	0.61 ^c	
Fe ^{2+ a}	1.70	1.87	1.83	0.09^{b}	0.08^{b}		
Mn	0.25	0.02	0.02	0.00	0.00	0.01	
Mg	0.12	0.33	0.48	0.44	0.45	0.01	
Ca	0.92	0.78	0.65	0.50	0.49	1.95	
Na	0.00	0.00	0.00	0.51	0.49	0.00	
K	0.00	0.00	0.00	0.00	0.00	0.00	

inc inclusion in garnet mantle aTotal iron as FeO bCalculated values (see text) cTotal iron as Fe₂O₃

Table 2 Representative analyses of amphiboles in an eclogite xenolith from the Central Dabieshan Domain

Mode	inc	(Core)) Matrix			(Rim)	omp	Grt
Mineral	Bar	Gln	Win	Bar	Kat	Tar	Ed	Prg
wt%								
SiO ₂	SiO ₂ 50.9 57.8		54.3	51.8	46.8	43.3	45.4	38.9
TiO ₂	0.16	0.01	0.09	0.07	0.12	0.30	0.10	0.00
Al ₂ O ₃	8.35	11.0	6.83	8.07	12.6	15.0	12.0	19.2
Cr2O3	0.01	0.00	0.04	0.00	0.00	0.02	0.00	0.03
FeO ^a	14.8	7.52	10.4	10.6	12.5	21.0	11.8	19.8
MnO	0.16	0.01	0.03	0.04	0.06	0.10	0.00	0.04
MgO	11.8	12.5	14.1	14.4	11.9	5.69	13.0	5.70
CaO	7.15	1.34	7.42	7.52	8.51	7.18	10.2	9.82
Na ₂ O	4.02	7.03	3.82	4.11	4.39	5.38	3.80	4.27
K ₂ O	0.06	0.04	0.02	0.05	0.09	0.04	0.03	0.06
Total	97.41	97.25	97.04	96.62	96.98	98.05	96.29	97.82
Formulae	•							
Si	7.27	7.85	7.66	7.34	6.76	6.44	6.65	5.84
Ti	0.02	0.00	0.01	0.01	0.01	0.03	0.01	0.00
Al	1.41	1.76	1.14	1.35	2.15	2.63	2.07	3.40
Cr	0.00	0.00	0.00	0.00	0.00	0.00	0.00	0.00
Fe ^{3+ b}	0.69	0.29	0.22	0.54	0.40	0.57	0.32	0.50
Fe ^{2+ b}	1.08	0.57	1.01	0.71	1.11	2.05	1.12	1.98
Mn	0.02	0.00	0.00	0.01	0.01	0.01	0.00	0.01
Mg	2.51	2.53	2.97	3.04	2.56	1.26	2.84	1.28
Ca	1.10	0.20	1.12	1.14	1.32	1.15	1.60	1.58
Na	1.11	1.85	1.05	1.13	1.23	1.55	1.08	1.24
K	0.01	0.01	0.00	0.01	0.02	0.01	0.01	0.01

inc inclusion in garnet, omp pseudomorph after omphacite, grt pseudomorph after garnet, Bar barroisite, Gln glaucophane, Win winchite, Kat katophorite, Tar taramite; Ed edenite, Prd pargasite a Total iron as FeO

^bCalculated values (see text)

Table 3 Mineral parageneses for the different stages of evolution of eclogite xenolith from the Central Dabieshan Domine

	Subduction	Exhumation
Garnet Omphacite Amphibole Epidote Chlorite Rutile Titanite Albite	barroisite glaucophane (?)	barroisite — edenite/taramite (?) (?) (?)

Table 4 40 Ar/39 Ar analytical results from the anatextic granite and marble of Central Dabieshan Domain

Temp	⁴⁰ Ar/ ³⁹ Ar	³⁸ Ar/ ³⁹ Ar	³⁷ Ar/ ³⁹ Ar	36 Ar/ 39 Ar (10 $^{-3}$)	³⁹ Ar (10 ⁻¹⁴ mol)	F ³⁹ Ar (released)	% 40 Ar*	40Ar*/39Ar	Age (Ma)	± 1s (Ma)
DB 121	Muscovite $(J = 0.0089360)$									
688	7.323	0.396	1.156	11.904	1.61	2.57	46.49	3.91	61.99	0.41
807	7.261	0.015	0.025	0.603	3.17	7.62	90.54	7.06	110.32	0.27
855	6.781	0.014	0.007	0.000	6.73	18.34	96.04	6.75	105.66	0.32
917	6.832	0.014	0.004	0.000	9.22	33.02	97.03	6.80	106.45	0.28
949	6.841	0.014	0.004	0.000	4.85	40.75	94.92	6.81	106.58	0.43
999	6.827	0.014	0.003	0.000	5.63	49.72	95.59	6.80	106.37	0.20
1109	6.864	0.014	0.001	0.336	17.14	77.00	96.84	6.74	105.45	0.35
1208	7.018	0.014	0.001	0.616	12.45	96.82	95.33	6.81	106.55	0.36
1422	13.964	0.018	0.019	23.549	1.99	100.00	48.29	7.10	111.05	1.12
DB 122	Amphibole $(J = 0.0089360)$									
693	15.506	1.493	0.466	24.949	0.22	3.38	50.13	8.27	128.64	1.09
781	10.006	0.047	0.267	11.631	0.11	5.09	55.54	6.62	103.67	1.22
893	8.340	0.039	0.827	6.384	0.16	7.44	67.08	6.51	102.02	0.80
1004	7.688	0.097	3.442	2.205	1.63	31.97	92.41	7.24	113.13	0.43
1107	7.324	0.105	3.946	1.578	4.12	94.05	95.74	7.09	110.85	0.28
1212	8.420	0.103	3.578	2.824	0.23	97.59	80.37	7.80	121.63	0.61
1425	14.921	0.073	2.477	12.446	0.16	100.00	65.75	11.45	175.75	1.22
DB 122	Biotite ($J = 0.0089360$)									

Temp	⁴⁰ Ar/ ³⁹ Ar	³⁸ Ar/ ³⁹ Ar	³⁷ Ar/ ³⁹ Ar	36 Ar/ 39 Ar (10 $^{-3}$)	³⁹ Ar (10 ⁻¹⁴ mol)	F ³⁹ Ar (released)	% 40 Ar*	40Ar*/ ³⁹ Ar	Age (Ma)	± 1s (Ma)
659	12.954	0.396	2.025	13.016	1.03	24.02	70.89	9.28	143.78	0.69
774	17.241	0.025	8.305	4.887	0.84	43.70	93.47	16.39	246.62	0.60
835	11.713	0.021	17.241	6.959	0.43	53.72	88.79	10.84	166.73	0.81
893	11.013	0.019	20.434	8.088	0.40	63.04	86.60	10.01	154.57	0.52
946	7.835	0.020	20.555	7.839	0.44	73.16	82.55	6.86	107.38	0.66
1000	9.107	0.022	18.778	7.959	0.34	80.97	82.38	8.00	124.59	0.81
1106	3.707	0.030	19.447	10.074	0.34	88.86	44.74	1.94	31.01	0.71
1210	3.940	0.055	22.346	13.741	0.17	92.77	23.57	1.27	20.43	1.36
1400	12.017	0.068	18.902	28.044	0.31	100.00	38.30	5.05	79.66	0.86