



An integrated palaeoenvironmental investigation of a 6200 year old peat sequence from Ile de la Possession, Iles Crozet, sub-Antarctica

N. van Der Putten, J.P. Hébrard, C. Verbruggen, B. van de Vijver, Jean-Robert Disnar, S. Spassov, Jacques-Louis de Beaulieu, M. de Dapper, Didier Kéravis, Jozef Hus, et al.

► To cite this version:

N. van Der Putten, J.P. Hébrard, C. Verbruggen, B. van de Vijver, Jean-Robert Disnar, et al.. An integrated palaeoenvironmental investigation of a 6200 year old peat sequence from Ile de la Possession, Iles Crozet, sub-Antarctica. *Palaeogeography, Palaeoclimatology, Palaeoecology*, 2008, 270 (1-2), pp.179-195. <10.1016/j.palaeo.2008.09.014>. <insu-00342423>

HAL Id: insu-00342423

<https://insu.hal.science/insu-00342423v1>

Submitted on 27 Nov 2008

HAL is a multi-disciplinary open access archive for the deposit and dissemination of scientific research documents, whether they are published or not. The documents may come from teaching and research institutions in France or abroad, or from public or private research centers.

L'archive ouverte pluridisciplinaire **HAL**, est destinée au dépôt et à la diffusion de documents scientifiques de niveau recherche, publiés ou non, émanant des établissements d'enseignement et de recherche français ou étrangers, des laboratoires publics ou privés.



HAL Authorization

An integrated palaeoenvironmental investigation of a 6200 year old peat sequence from Ile de la Possession, Iles Crozet, sub-Antarctica

N. Van der Putten^{a, b,}, J.-P. Hébrard^{b,}, C. Verbruggen^{a,}, B. Van de Vijver^{c,}, J.-R. Disnar^{d,}, S. Spassov^{e,}, J.-L. de Beaulieu^{b,}, M. De Dapper^{a,}, D. Keravis^{d,}, J. Hus^{e,}, N. Thouveny^f and Y. Frenot^g

^aGeography Department, Ghent University, Krijgslaan 281, S8/B2, 9000 Ghent, Belgium

^bIMEP, CNRS UMR 6116, Université Paul Cézanne, Europôle Méditerranéen de l'Arbois, Bâtiment Villemin, Avenue Philibert BP 80, F-13545 Aix-en-Provence Cedex 04, France

^cNational Botanic Garden of Belgium, Department of Cryptogamy (Bryophyta & Thallophyta), Domein van Bouchout, 1860 Meise, Belgium

^dInstitut des Sciences de la Terre d'Orléans (ISTO), UMR 6113 - CNRS/Université d'Orléans, 1A, rue de la Férollerie, 45071 Orléans, France

^eSection du Magnétisme Environnemental, Centre de Physique du Globe de l'Institut Royal Météorologique de Belgique, B-5670, Dourbes (Viroinval), Belgium

^fCEREGE, Europôle Méditerranéen de l'Arbois, BP 80, F-13545 Aix-en-Provence Cedex 04, France

^gUMR ECOBIO, CNRS, Université de Rennes I et Institut Polaire Français Paul Émile Victor (IPEV), Technopôle Brest Iroise, BP75, 29280 Plouzané, France

Abstract

A 6200 year old peat sequence, cored in a volcanic crater on the sub-Antarctic Ile de la Possession (Iles Crozet), has been investigated, based on a multi-proxy approach. The methods applied are macrobotanical (mosses, seeds and fruits) and diatom analyses, complemented by geochemical (Rock-Eval6) and rock magnetic measurements. The chronology of the core is based on 5 radiocarbon dates.

When combining all the proxy data the following changes could be inferred. From the onset of the peat formation (6200 cal yr BP) until ca. 5550 cal yr BP, biological production was high and climatic conditions must have been relatively warm. At ca. 5550 cal yr BP a shift to low biological production occurred, lasting until ca. 4600 cal yr BP. During this period the organic matter is well preserved, pointing to a cold and/or wet environment. At ca. 4600 cal yr BP, biological production increased again. From ca. 4600 cal yr BP until ca. 4100 cal yr BP a “hollow and hummock” micro topography developed at the peat surface, resulting in the presence of a mixture of wetter and drier species in the macrobotanical record. After ca. 4100 cal yr BP, the wet species disappear and a generally drier, acidic bog came into existence. A major shift in all the proxy data is observed at ca. 2800 cal yr BP, pointing to wetter and especially windier climatic conditions on the island probably caused by an intensification and/or latitudinal shift of the southern westerly belt. Caused by a stronger wind regime, erosion of the peat surface occurred at that time and a lake was formed in the peat deposits of the crater, which is still present today.

Keywords: Palaeoecology; Palaeoclimate; Macrofossil record; Rock magnetism; Geochemical analysis; Diatoms; Iles Crozet; Sub-Antarctic; Holocene

1. Introduction

For the last decade, climatic connections between the northern and southern hemisphere and the driving mechanism behind were important issues in research on past climate and environmental change ([Bard et al., 1997], [Denton et al., 1999], [Blunier and Brook, 2001] and [Steig and Alley, 2002]). This research focused mainly on data from the Last Glacial Period and Glacial-Interglacial transition. Evidence from ice cores showed an asynchronous pattern of climate change in the Antarctic and the northern hemisphere (Blunier et al., 1998). The Antarctic Taylor Dome ice core (western Ross Sea sector), however, showed synchronous climatic changes between both hemispheres during the last deglaciation (Steig et al., 1998). Correlation of ice-core records from Greenland and marine records in the North Atlantic has revealed that thermohaline circulation, induced by the formation of North Atlantic Deep Water, plays an important role in the Earth's climate system (Bond et al., 1993). More recently, it became clear that the Southern Ocean plays a more prominent role in this context than was thought before (Knorr and Lohmann, 2003). The Southern Ocean forms the only connection between the Atlantic, Indian and Pacific Oceans and is characterized by several oceanic fronts of which the Polar Frontal Zone (also Antarctic Convergence), where cold northward-flowing Antarctic water masses confront and sink beneath warmer sub-Antarctic water masses, seems to be the most important. The Polar Frontal Zone (PFZ) has been proposed as the boundary between Antarctica's climate and that of the rest of the world ([Broecker, 1996], [Bard et al., 1997] and [Domack and Mayewski, 1999]). From an atmospheric point of view, sub-Antarctic islands are situated in these latitudes that are constantly influenced by the southern westerly belt. The modern location of the Southern

Westerlies is strongly related to the steepest Sea Surface Temperatures (SST) within the Antarctic Circumpolar Current (ACC) (Lamy et al., 2002), and thus also with the PFZ.

Till today, palaeoclimatological records from the mid- and high-southern latitudes are scarce compared to the data available for the same latitudes in the northern hemisphere, especially for the Holocene. Terrestrial records on the Antarctic continent were reviewed by Ingolfsson et al. (1998) and Hodgson et al. (2004). Several papers on marine records have been published during the last decade. Most of these marine cores were taken in the Antarctic Peninsula region or near the coast of the Antarctic continent. Some of them, however, were cored in the area of the Polar Frontal Zone ([Hodell et al., 2001] and [Nielsen et al., 2004]). Sub-Antarctic islands are the only terrestrial archives present in the circum-Antarctic ocean which makes them an interesting source for palaeoenvironmental and palaeoclimatological data. Especially, comparison of palaeoclimatic records of islands lying south and north of the Polar Frontal Zone can provide information on its role in the Earth's climate system.

Until now, the best studied sub-Antarctic island is South Georgia (south of the PFZ). Geochemical and geophysical, geomorphological and palaeobotanical proxy data exist for this island. Palynology, the most used palaeobotanical method gives only restricted palaeoecological and climatological information on South Georgia ([Barrow and Lewis-Smith, 1983] and [Van der Putten et al., 2004] and references therein). Macrofossil analysis on Holocene organic sediment cores, however, produced data that could be interpreted in terms of environmental and climatic changes ([Van der Putten et al., 2004] and [Van der Putten et al., in press]). Macrofossil analysis, in contrast to pollen analysis, records changes of both phanerogam and moss vegetation, the latter being one of the major components of the present-day plant communities of sub-Antarctic islands. Many bryophyte species occupy restricted ecological niches, are sensitive to ecological and climatic change, and can, therefore, be extremely useful indicators for environmental reconstruction (Jonsgard and Birks, 1995).

This paper aims to reconstruct the palaeoenvironmental and palaeoclimatological history of the last 6200 years of the sub-Antarctic Ile de la Possession, Iles Crozet (north of the PFZ) in the Southern Indian Ocean, based on a multi-proxy record of a peat sequence. The methods applied are macrobotanical and diatom analyses, and geochemical and rock magnetic measurements. The chronology of the core is based on radiocarbon dating.

2. The site investigated

Land in the sub-Antarctic region is restricted to six islands or island groups, dispersed in the vast circum-Antarctic Southern Ocean: South Georgia, the Prince Edward Islands, Iles Crozet, Iles Kerguelen, the Heard Island group and Macquarie Island (Fig. 1). Due to their geographic location, all of them are exposed to a cool oceanic climate. Islands south of the PFZ (South Georgia and the Heard Island group) have a harsher climate compared to the others, which is expressed by the presence of permanent ice, covering more than 50% of their area. A generally depauperate flora and tundra-like vegetation devoid of trees is typical. Bryophytes are a major component of sub-Antarctic plant communities.

The climatic conditions are very suitable for peat formation, and an extensive peat cover has developed on these islands at low altitudes.

The Iles Crozet are located in the sub-Antarctic part of the Indian Ocean between 46° and 46°30' S and 50° and 52°30' E. They comprise five islands or island groups distributed from the West to the East: Ile aux Cochons, Ile des Pingouins, Ilots des Apôtres, Ile de la Possession and Ile de l'Est. A scientific station was established in 1962 on Ile de la Possession (46°25'S–51°45 E) which is by far the best-studied island of the archipelago.

Ile de la Possession has a surface of ca. 146 km² and culminates at the Pic du Mascarin (934 m a.s.l.) (Fig. 1). The island can be divided into two parts. The eastern part is characterised by several plateaus intercepted by huge valleys (Vallée des Branloires, Baie de la Hébé, Baie du Petit Caporal) with steep slopes, probably of glacial origin (Chevallier, 1981). The western part of Ile de la Possession has a more mountainous topography. The littoral is mainly formed by steep cliffs although some coastal plains are present at the end of valleys (Baie du Marin, Baie Américaine, Baie de la Hébé) in the eastern part of the island.

The climate of Ile de la Possession can be described as cool oceanic with strong winds and subject to rapid changes. The mean annual temperature is + 5 °C and seasonal variation is very small (mean temperature of the coldest month is + 2.9 °C and this of the warmest month is + 7.9 °C) (Frenot, 1986). The annual precipitation is high (2391 mm) as well as the mean wind velocity (9.6 m/s).

The Iles Crozet are of volcanic origin and the age of Ile de la Possession is about 8 myr (Giret, 1987). The volcanic history of the island is complex and can be summarized in five phases (Chevallier, 1981). The most recent phase V is characterised by a strombolian type of volcanism. Several small red cones were formed (Mont des Cratères, Mont Branca, Morne Rouge etc.), which are dispersed over the island and which are supposed to be very recent (5000 to 10,000 yr BP) (Chevallier, 1981).

Field surveys and radiocarbon dating (some dates are reported in this paper) provide evidence that volcanic activity terminated before 5800 ¹⁴C yr BP. One of the cones of the volcanic phase V, the Morne Rouge (116 m above sea level), is situated at the exit of the huge U-shaped Vallée des Branloires (Fig. 1), more or less in the middle of the transverse coastal profile of the valley. A small lake (maximum water depth is 4 m) has formed in the crater of this volcano at an altitude of approximately 50 m above sea level (Fig. 2). The north-eastern crater rim is steep and descends nearly directly into the lake. Only a very narrow stony shore is present. On the south-western part, the lake is bordered by a mire, approximately 30 m wide.

3. Methods

3.1. Fieldwork

A geomorphological survey was carried out in Vallée des Branloires and the thickness of the peat cover was determined with a hand coring equipment. In the Morne Rouge crater, coring has been done in the swampy mire near the lake as well as in the lake itself (Fig. 2). To check the thickness and the nature of the lake sediments and to sample the base of the lake infilling for radiocarbon dating, coring has been done from a raft, using the same hand coring equipment as before. The peat sequence near the lake was sampled by drilling in two 11 cm and one 7 cm diameter PVC tubes.

3.2. Sediment stratigraphy, rockmagnetic and geochemical analyses

In the laboratory, the tubes were split into two halves and the cores were described. Before subsampling, the magnetic low field volume susceptibility (MS) was measured at 2 cm intervals, using a Bartington® MS2 susceptibility meter connected to a MS2E1 contact probe having a sensitivity of $\pm 1.10^{-5}$ SI unit and a spatial resolution of ~ 1.5 cm.

Susceptibility measurements were complemented by hysteresis measurements of selected peat and pure scoriae samples performed in a rotation magnetometer ([Burov et al., 1986] and [Jasonov et al., 1998]) aiding the interpretation of the magnetic susceptibility variations.

The weight of the minerogenic material present in 20 peat samples dispersed over the core (except for the lowest meter as there was not enough sediment left), was determined by loss on ignition (LOI). Slices of 1 cm thickness were cut out and the volume of each sample was measured by water displacement in order to obtain an identical volume for all the samples. Samples were dried overnight (110 °C) in an air-circulation oven, cooled and the temperature was increased slowly to 550 °C and then heated for 4 h.

Samples for geochemical analysis (Rock-Eval6 analysis, RE6) were taken every 5 cm. A total of 105 samples was dried overnight in an oven at 40 °C and then pulverised. The samples had a dry weight between 0.5 and 2.5 g. The pyrolysis program starts with an isothermal stage of 2 min at 200 °C. Then, the pyrolysis oven temperature was raised at 30 °C/min to 650 °C, and held for 3 min at this temperature. The oxidation phase, performed in a second oven under an air stream, starts at an isothermal stage at 400 °C, followed by an increase to 850 °C at 30 °C/min and held at final temperature for 5 min (Jacob et al., 2004).

Rock-Eval parameters are described by Espitalié et al. (1977) and specific parameters provided by the new RE6 by Lafargue et al. (1998).

3.3. Radiometric dating

Five samples for AMS ^{14}C dating of the Morne Rouge peat sequence were taken from the residues of counted samples of the macrofossil analysis, taking into account the macrofossil stratigraphy. Two additional bulk samples were sent to date the base of the two cores from the lake (Fig. 2). Samples were pre-treated by routine acid alkali acid (AAA) method and AMS targets were prepared by routine methods (van Strydonck and van der Borg, 1990–1991) at the Royal Institute for Cultural Heritage (Brussels, Belgium). The KIA samples were measured at the laboratory of Leibniz-Labor für Altersbestimmung und Isotopenforschung (Kiel, Germany). The NZA sample was measured at the Rafter Radiocarbon Laboratory (Lower Hutt, New Zealand).

Calibration of radiocarbon dates was performed using the Calib ver. 5.0.1 program (Stuiver and Reimer, 1993) and the Southern Hemisphere calibration dataset (McCormac et al., 2004). In order to construct an age-depth model, central point estimates of the calibrated radiocarbon dates were made. As intercept-based methods should be avoided (Telford et al., 2004), a single central point estimate was determined by the median of the probability distribution. An age-depth model (polynomial function of the 4th order) was built.

3.4. Macrofossil analysis

Samples (slices with a thickness of 1 cm and a volume of 10–20 cm³) for macrofossil analysis were generally taken at an interval of ca. 15 cm except for the basal 85 cm of the sequence where samples were taken at more irregular distances. A total of 37 samples has been analysed. Each fresh sample was weighed and the volume was determined by immersing the sample in a known volume of water. The samples were heated for five minutes in a 5% KOH solution near boiling point ([Grosse-Brauckmann, 1986] and [Wasylikowa, 1986]) and were washed gently through a 250 µm mesh sieve. After sieving, the plant macrofossils were stored in a known volume of water (e.g. 200 ml). In that way, if in a given sample one or more bryophyte species were dominant, a subsample of a known volume could be taken (after stirring) in order to quantify this species ([Janssens, 1983] and [Van der Putten et al., 2004]). The sample material was systematically examined at 15 × magnification using a stereomicroscope. Seeds, fruits, and fragments of mosses were picked out and counted; leaves and branches of mosses were counted separately. When calculating the number of remains of a taxon, branches were given a weight of 5 and leaves a weight of 1. The species were identified using a microscope at a magnification of 400×. For all samples, the absolute number of each species of seed, fruit or moss was calibrated for a standard sample volume of 10 ml.

The bryophyte nomenclature follows Desplanques and Hébrard (1972), Hébrard (1970) and Ochyra (1998); angiosperm nomenclature follows Davies and Greene (1976). All remains are stored at the Geography Department, Ghent University.

All diagrams were constructed using the Tilia Graph (TGView version 2.0.2.) software (Grimm, 2004). The diagrams were zoned, using a constrained cluster analysis (CONISS; Grimm, 1987).

3.5. Diatom analysis

Samples for diatom analysis were dried for 24 h at 90 °C, and approximately 0.1 mg of the dried material was prepared for further analysis. Diatom slides were prepared following the method of Van der Werff (1955). A small sample was treated with H₂O₂ and KMnO₄ in order to remove all organic material. To speed up the reaction, samples were heated on a boiling plate for a short period. Addition of known quantities of exotic *Lycopodium* spores permitted total diatom concentration estimates (Stockmarr 1976) expressed as valves per g dry sediment (VGS). Following centrifugation, the resulting clean material was diluted with distilled water avoiding excessive concentrations of diatom valves that might obstruct the counting. Cleaned diatom valves were mounted in Naphrax®. In each sample a total of 500 diatom valves was counted on random transects using an Olympus BX51 microscope equipped with Differential Interference Contrast optics. Light micrographs were taken to identify difficult taxa. Samples and slides are stored at the Department of Bryophyta and Thallophyta of the National Botanical Garden of Belgium in Meise.

Identifications and taxonomy were based mainly on (Van de Vijver et al., 2002a) and (Van de Vijver et al., 2004). The ecological information of sub-Antarctic taxa was based on (Van de Vijver and Beyens, 1999a) and (Van de Vijver and Beyens, 1999b) and Van de Vijver et al., (2002b).

4. Results

4.1. Fieldwork

A 5.36 m long peat sequence was retrieved (Fig. 2). The first PVC tube contained 235 cm of peat (CMR1). In the second one an additional 216 cm of peat was sampled (CMR2) and the deepest part of the sequence (85 cm) was sampled with the 7 cm diameter PVC tube (CMR3), mounted on hand-coring equipment. The total length of the Morne Rouge sequence is 536 cm.

Cores were taken in the deepest part of the lake at about 4 m of water depth, which is more or less the deepest part of the crater basin. No lacustrine sediments were found, both cores (of 4.20 m and 3.40 m length) being entirely composed of peat. The radiocarbon dates obtained for the bases of the cores are reported on Fig. 2 and Table 2. As the ages of these bases point to simultaneous start of peat growth in the whole crater, the 5.36 m long peat sequence near the lake is the longest and most complete sequence and is therefore the subject of this study.

4.2. Sediment stratigraphy, rockmagnetic and geochemical analyses

Although the sequence consists entirely of peat, except for the deepest 6 cm (organic silt and gravel), differences in colour and structure are visible. The description is presented in Fig. 3 and with the diagrams (Fig. 4, Fig. 5 and Fig. 6). Red small dispersed scoriae are visible along the whole sequence. The scoriae form a distinct layer at a depth between 110–114 cm.

Before describing the results of the magnetic susceptibility and Rock-Eval analyses, we want to remark that at the very base of the sequence, between 530 and 536 cm, the values of all measured parameters diverge considerably, as the sediment consists of organic silt and gravel (Fig. 3). However, in the description we do not consider this single sample as a separate unit.

To facilitate the description of the parameters presented in Fig. 3, units and sub-units are defined. In general, all curves can be subdivided in two major units (except for the hydrogen index (HI) and the TpS2 curves): Unit 1 from 530 to 287 cm and Unit 2 from 287 to 0 cm (Fig. 3). Eight sub-units can be recognised, mainly based on the total organic carbon (TOC), the HI and to a lesser extent on the oxygen index (OIRE6) curves. Magnetic susceptibility and geochemical parameters will be described as much as possible in relation to the units and sub-units defined here (Fig. 3).

Positive susceptibility values are observed over the entire investigated peat profile, with generally low values in Unit 1 and higher values in Unit 2. Distinct susceptibility peaks occur in both units. The peak susceptibility values are smaller in Unit 1 than in Unit 2 (Fig. 3). Additional rock magnetic measurements on single peat and scoriae samples (Table 1) indicate low paramagnetic contributions in peat while this is not the case for scoriae. The latter have also enhanced magnetic remanence values.

The Rock-Eval parameters represented in this study are the following: (i) Total Organic Carbon (TOC, %); (ii) Hydrogen Index (HI, in mg HC/g TOC); (iii) Oxygen Index OIRE6 (in mg O₂/g TOC) and (iv) TpS2 (°C).

TOC values give the total amount of organic matter (OM) in the sediment sample. Generally, in Unit 1, a relatively high content of OM (between 10 and 30%) is present while in Unit 2 lower values (between 5 and 15%) of TOC have been measured. Further subdivision of both

units in sub-units can be made as indicated with characters from A until H on Fig. 3. The highest TOC values are present in the lowest part of the core (sub-unit A).

The Hydrogen Index (HI) is the amount of hydrocarbonaceous (HC) products released during pyrolysis normalized to TOC. HI values of 250–350 mg HC/g TOC are typical of well preserved higher plant OM (Jacob et al., 2004). The HI varies between 150 and 450 mg HC/g TOC with mean values around 250 mg HC/g TOC. The subdivision into two units is not as obvious with HI as for MS and TOC. However, the same sub-units as in the TOC curve with the same evolution can be recognised in the HI curve, except for sub-unit A where values are lower than in sub-unit B in contradiction with the TOC curve.

The Oxygen Index Rock-eval 6 (OIRe6) is an estimate for the oxygen content of the OM. OIRe6 varies between 110 and 210 mg O₂/g TOC. The two principal units are present in the OIRe6 curve with generally lower values in Unit 1 than in Unit 2. The sub-units recognised in the TOC and HI curves are observable in unit 1 but are less pronounced in unit 2.

Opposite trends in the HI and OIRe6 curves are used as an indicator for the degree of preservation of the OM (e.g. high HI and low OIRe6 point to a good preservation of the OM).

TpS2 is the temperature measured in the oven at the top of peak S2, which thus corresponds to the maximum release of hydrocarbonaceous products during pyrolysis. TpS2 (and the previous used and directly related parameter Tmax), is a well-known OM maturity indicator in ancient sediments (Espitalié et al., 1985). In recent sediments and soils, TpS2 varies in a step-wise fashion with the degree of OM preservation (Disnar et al., 2003). TpS2 values generally vary between 300 and 470 °C. In the present study they remained around 465 °C except in a few levels near the base and top of the core where much lower values (ca. 300 °C) might denote notable proportions of well preserved labile biopolymers (e.g. carbohydrates; [Disnar et al., 2003] and [Jacob et al., 2004]).

4.3. Radiometric dating

Laboratory code-numbers, depths, dates, calibrated ages (1 σ and 2 σ ranges) and the central point estimates of the dates used in the age-depth model are shown in Table 2. The age-depth model (polynomial function of the 4th order) is represented in Fig. 3 and on the diagrams (Fig. 4 and Fig. 5).

The central point estimates used in the age-depth model were determined by the median of the probability distribution.

4.4. Macrofossil analysis

4.4.1. Vascular plant remains

Nine different types of macrofossil remains of vascular plants have been identified in the samples. Most of them are seeds except for *Azorella selago* leaf remains and *Montia fontana* fruit remains (perianth). All have been identified to species level except for the grass species (*Poaceae*) and *Juncus scheuchzerioides/pusillus*. Even after “artificial fossilisation” of modern material, it was not possible to identify the grass seeds to species level. Concerning the *Juncus* seeds, comparison with reference material suggests they are *Juncus scheuchzerioides* but the presence of *J. pusillus* may not be excluded. Further in the text we

will use *Juncus* sp. to designate these species. Total phanerogam plant remains for a constant volume of sample (10 ml) are represented on Fig. 5.

4.4.2. Mosses

Eighteen moss taxa have been identified, mostly to species level. Too degraded remains were only identified to genus level (*Bryum* sp., *Campylopus* sp. *Polytrichum* sp. *Bucklandiella* sp. and *Hymenoloma* sp.). Sometimes it is necessary to examine the complete moss plant to differentiate between two species, which is never the case in the fossil record. Therefore both possible determinations are given (e.g. *Distichophyllum imbricatum/fasciculatum*, *Polytrichum juniperinum/piliferum*, *Ditrichum strictum/immersum*, *Pohlia nutans/mielichhoferia*). Total moss remains for a known volume of sample (10 ml) are represented on Fig. 4.

4.4.3. Zonation

Vascular plant macroremains and moss remains are presented in two separate diagrams (Fig. 4 and Fig. 5). Zonation of the diagrams is based on a constrained cluster analysis of the moss data. Four main zones can be recognized, characterized by specific species assemblages: zone 1 (535–476 cm), zone 2 (476–287 cm), zone 3 (287–176.5 cm) and zone 4 (176.5–100 cm). Zones 2 and 4 are subdivided in three sub-zones.

4.4.3.1. Zone 1 (535–476 cm)

The first zone, the base of the sequence, is characterised by four moss species: *Bryum* sp., *Breutelia integrifolia*, *Campylopus* sp. and *Philonotis tenuis*. All four species have their maximal number in zone 1. No other moss species is present except for a small number of *Sanionia uncinata* in the top sample. Noteworthy is that no moss remains have been found in the deepest sample (529 cm) of the sequence.

All higher plant remains encountered in the whole sequence, are present in zone 1 except for *Callitriche antarctica* and *Limosella australe*. *Azorella selago* leaves are very prominent in two samples (519 and 510 cm). *Montia fontana* seems to have its highest occurrence, especially in the three basal samples. In the top sample of zone 1, *Juncus* sp. and *Ranunculus biternatus* become more important, while *Azorella selago* nearly disappears and *Montia fontana* decreases.

4.4.3.2. Zone 2 (476–287 cm)

Zone 2 can be subdivided in three sub-zones. This subdivision is rather based on visual examination of both the moss and the phanerogam diagrams, the geochemistry and the MS data, than on the results of the constrained cluster analysis.

In sub-zone 2a (476–412.5 cm), the four moss species, characteristic for the first zone, disappear (except for *Campylopus* sp. which is still abundantly present in the lowest sample of sub-zone 2a). It is generally characterised by a very low number of moss remains. Only in the lowest sample (37), mosses are abundant. *Ptychomnium densifolium*, *Distichophyllum imbricatum/fasciculatum* and *Bartramia* cf. *patens* occur for the first time in the sequence in this sample, but disappear nearly completely in the samples above. In sub-zone 2b (412.5–377.5 cm) *Ditrichum conicum* and *Pohlia wahlenbergii* occur. The latter species is only

present in this sub-zone and *Bartramia* cf. *patens* has its highest number here. The species characteristic for zone 1 are also present (*Bryum* sp., *Breutelia integrifolia*, *Philonotis tenuis*). In sub-zone 2c (377.5–287 cm), *Bryum* sp., *Breutelia integrifolia*, *Philonotis tenuis* and *Pohlia wahlenbergii* disappear. *Ptychomnium densifolium*, *Distichophyllum imbricatum/fasciculatum*, *Bartramia* cf. *patens*, *Sanionia uncinata* and *Ditrichum conicum*, already encountered in the previous sub-zone, are still present. In the samples at a depth of 326 and 310 cm, *Polytrichum* sp., *Polytrichum juniperinum/peliferum* and *Bucklandiella* sp. are present.

The most characteristic vascular plant remains found in zone 2 are seeds of *Juncus scheuzerioides/pusillus*, with its highest representation in the lowermost sample of this zone. From sub-zone 2b on, *Azorella selago* and *Montia fontana* occur. Poaceae are present in low quantities in only two samples (464 and 405 cm). One sample (405 cm) is notably rich in vascular plant species.

4.4.3.3. Zone 3 (287–176.5 cm)

All moss species typical for zone 2 disappear in zone 3, except for *Ptychomnium densifolium*. Two species (*Bryum* sp. and *Breutelia integrifolia*) abundantly present in the first zone re-appear and are important in zone 3. *Bucklandiella* sp. occurs in two samples (230 and 214 cm). Zone 3 is quite rich in vascular plant remains. The first occurrence of *Limosella australis* happens in zone 3 and in the lower part *Azorella selago* leaves are abundant and form a second peak in the sequence. *Juncus* sp. is present in all the samples but the numbers of seeds found are clearly lower than in zone 2.

4.4.3.4. Zone 4 (176.5–0 cm)

Zone 4 can be subdivided in three sub-zones.

In the first sample of sub-zone 4a (176.5–135 cm) *Bryum* sp. is still abundantly present but it decreases in the sample above to finally disappear in the top sample of sub-zone 4a. *Breutelia integrifolia* occurs but in very low quantities throughout this sub-zone. Sub-zone 4b (135–101.5 cm) is characterised by *Ditrichum strictum/immersum* which occurs for the first time and by *Bucklandiella* sp. showing its most important occurrence. *Ptychomnium densifolium* disappears completely in these two sub-zones. Two vascular plant species are well and constantly represented in sub-zones 4a and 4b; *Azorella selago* leaves and fruits and *Juncus* sp.

In sub-zone 4c (101.5–0 cm), *Bryum* sp. and *Breutelia intergifolia* re-appear and are well represented. *Ptychomnium densifolium* absent in sub-zones 4a and 4b re-appears as well. Zone 4c is characterised by the occurrence in some samples and in very low quantities, of a number of species as *Ditrichum strictum/immersum*, *Pohlia nutans/mielichhoferia*, *Racomitrium lanuginosum* and *Dicranella hookeri*. *Bucklandiella* sp., although in very low numbers, is present in most of the samples in zone 4c. In this sub-zone the species richness of zone 3 is re-installed and all vascular plant species are present. *Azorella selago* and *Juncus* sp. stay prominent. *Montia fontana* and Poaceae re-appear while *Callitriche antarctica* is present in two samples and *Limosella australis* occurs in four samples.

4.5. Diatom analysis

The diatom diagram can be divided into 3 well-separated zones (Fig. 6).

Zone 1 (535–476 cm) is characterised by high concentrations of *Psammothidium confusiforme* Van de Vijver & Beyens, *Adlafia bryophila* (Petersen) Lange-Bertalot and *Achnanthydium minutissimum* (Kützing) Czarnecki. Other species such as *Chamaepinnularia soehrensensis* var. *musciicola* (Petersen) Lange-Bertalot & Krammer are present but only in minor abundances.

Zone 2 (476–274.5 cm) starts with a sudden shift in the diatom composition resulting in a short dominance of several *Pinnularia* species [*P. acidicola* Van de Vijver & Le Cohu, *P. carteri* Krammer, *P. crozetii* Van de Vijver & Le Cohu and *P. divergentissima* (Grunow) Cleve] followed by an overall dominance of *Eunotia paludosa* Grunow var. *paludosa* with *Chamaepinnularia soehrensensis* var. *musciicola* as a subdominant species. *Achnanthydium minutissimum*, *Adlafia bryophila* and *Psammothidium confusiforme* do not disappear entirely but occur at several levels in the core (e.g. around 400 cm).

At the beginning of Zone 3 (274.5 cm-top), almost all dominant species of the previous zone disappear completely and are replaced by a more diverse flora with species such as *Planorthisidium aueri* (Krasske) Lange-Bertalot, *Psammothidium confusiforme*, *Stauroforma exiguiiformis* (Lange-Bertalot) Flower, Jones & Round, *Aulacoseira* cf. *distans* (Ehrenberg) Simonsen, *Chamaepinnularia evanida* (Hustedt) Lange-Bertalot, *C. australomediocris* (Lange-Bertalot & Schmidt) Van de Vijver, *Adlafia bryophila* (Manguin) Van de Vijver and *Achnanthydium minutissimum*.

5. Interpretation of the multi-proxy data

When comparing the zonation of the moss diagram and the diatom diagram, one sees that the boundary between sub-zone 2c and zone 3 in the moss diagram is located between the samples at a depth of 279 and 295 cm (287 cm; 2770 cal yr BP), whereas the boundary between zone 2 and 3 in the diatom diagram is located between the samples at a depth of 270 and 279 cm (274.5 cm; 2600 cal yr BP). Based on the age-depth model, the time difference between the boundaries is ca. 170 calibrated years.

Taking into account sediment stratigraphy, geochemical and MS data, the cluster analysis constrained zonation of moss data is used in the following discussion.

The terms zone and sub-zone followed by a number (e.g. sub-zone 2a) refer to the zones defined and presented on the moss diagram (Fig. 4) and transposed to the phanerogam macrofossil diagram (Fig. 5) and the diatom diagram (Fig. 6). When unit and sub-unit followed by a character (e.g. sub-unit A) is used, we refer to the divisions of the curves of the geophysical and geochemical analyses presented in Fig. 3. In Fig. 7 the results of all proxy-data are summarised.

5.1. Rockmagnetic analyses

Wet peat mainly consists of organic material and water, and should hence possess diamagnetic properties (i.e. negative magnetic susceptibilities). This, however, is not the case in the Morne Rouge core; the susceptibility values are positive over the entire section (Fig. 3). The record shows distinctive peaks in samples containing large pieces of scoriae as for

instance at 100 to 110 cm depth (cf. Fig. 3). These scoriae contain more magnetic minerals than the peat as reported by the higher magnetisation values in Table 1. It is therefore assumed that small ferrimagnetic grains contained in scoriae pieces, which occur in different size and quantity, cause the general positive susceptibility signal.

The small high-field susceptibility in peat indicates an absence of paramagnetic minerals, such as clay minerals, confirming the absence of pedogenic processes. The enhanced paramagnetic susceptibilities of scoriae samples, however, are possibly due to mafic minerals such as olivine, pyroxenes, which are apparently not affected by the rather acid environmental conditions.

The additional rockmagnetic experiments confirm that the susceptibility signal of the peat sequence is caused by minerogenic input from the surrounding crater slopes and that susceptibility peaks are caused by larger scoriae pieces. Fig. 3 shows that the susceptibility is generally lower between 287 and 535 cm (Unit 1), which can be explained by a lower input of minerogenic material. This is supported by the weight of the minerogenic material (see Fig. 3) which is also lower between 287 and 535 cm (Unit 1). However, a higher input of organic matter during the corresponding time interval may have a diluting effect on the susceptibility signal.

5.2. Palaeoenvironmental history of the Morne Rouge site

Zone 1 (6200–5560 cal yr BP) is characterised by high numbers of botanical macroremains. The start of plant growth in the Morne Rouge crater was rather diverse. In the lowest sample (529 cm), only *Montia fontana*, Poaceae and *Ranunculus bitermatus* were found. No mosses were present. *M. fontana* and *R. bitermatus* grow in or on the edges of small pools. One can imagine a micro-relief in the crater with small pools and drier rock outcrops between them. This is consistent with the diatom data. *Psammothidium confusiforme* and *Adlafia bryophila* are most abundant on Ile de la Possession today close to the water edge of pools and lakes (Van de Vijver and Gremmen, unpublished data) or even in the first centimetres of the water. From the sample at a depth of 519 cm the rocky outcrops between the small pools were colonised by *Azorella selago* and *Campylopus* sp., which are characteristic of rock outcrops. In the pool depressions, peat formation started with species like *Breutelia integrifolia*, *Philonotis tenuis* and *Juncus* sp. The TOC values (around 30%) recorded in sub-unit A are the highest for the whole Morne Rouge record. The OM is rather well preserved in the lower part of sub-unit A (HI around 320 mg HC/g TOC and OI around 120 O₂/g TOC) but less well preserved in the upper part (HI ca. 230 mg HC/g TOC and OI ca. 180 O₂/g TOC). The very high number of macrobotanical remains is probably responsible for the high TOC values. The abundance of *Azorella selago* leaf remains is especially striking. MS values are the lowest for the whole core, pointing to the presence of low quantities of minerogenic material at the base of the sequence.

Sub-zone 2a (5560–4630 cal yr BP) starts with the presence of *Distichophyllum imbricatum/fasciculatum*, *Campylopus* sp., *Bartramia* cf. *patens* and *Sanionia uncinata* (Fig. 4). The former three species are usually found on rock outcrops and ledges, stony ground and wet soil, although they can occasionally occur on peat ([Hébrard, 1970] and [Ochyra, 1998]). At the same time, a change in the composition of the phanerogam vegetation occurred. *Juncus* sp. became very prominent and has its highest abundance in the lowest sample (464 cm) of sub-zone 2a. *Azorella selago*, disappeared from the record as well as *Montia fontana* and Poaceae. The micro-relief of small pools and rock outcrops was probably completely covered

by peat at that time. It is striking that no bryophyte remains are present in the fossil record of this sub-zone above 464 cm (Fig. 4). Two reasons can be proposed for this phenomenon: (i) no mosses were growing on the site at that moment or (ii) the moss remains were not preserved in the peat. However, in sub-unit B (Fig. 3), the low OIR6 and relatively high HI values indicate well preserved OM and in consequence, one could conclude that mosses were not present on the site at that time and that the OM was entirely built up by *Juncus* sp. Probably the absence of mosses is the reason for the lower TOC values in sub-unit B in comparison with sub-unit A, together with the absence of the cushion forming *Azorella selago*. A sudden rise of the water table in the mire as a result of more precipitation and/or less evapotranspiration could explain the vegetation change in sub-zone 2a and especially the good preservation of the OM. On the “neighbouring” Marion Island (Gremmen, 1982) a community characterised by the dominance of *Juncus scheuchzerioides* grows in very wet conditions. Bryophytes play a very minor role in this association which has a very open character. In general, in sub-zone 2a, less OM is produced than in zone 1, which is attested by low numbers of macroremains found (Fig. 3). This could point to colder climate conditions, favouring a good preservation of the OM. The peat formation, started in zone 1, resulted in a drastic shift in the diatom composition. Several *Pinnularia* species, known to prevail in and on peaty soils (Van de Vijver et al., 2002b), became dominant at the beginning of zone 2a. Due to the presumably very acidic conditions caused by the peat formation, *Eunotia paludosa* var. *paludosa* quickly started to dominate. This species is known for its ability to tolerate very acidic conditions and hence is typical for wet, peaty soils on Ile de la Possession (Van de Vijver et al., 2002b).

The mosses *Distichophyllum imbricatum/fasciculatum*, *Campylopus* sp. and *Bartramia* cf. *patens* in the sample at 464 cm depth were probably brought in by run-off water from the adjacent slopes at the start of this wetter and/or colder period. The relatively restricted presence of *Planothidium aueri*, *Stauroforma exiguiiformis* and *Staurosira pinnata* in the diatom diagram can also be seen in this light since these species have never been found co-appearing with the peat-preferring diatoms that dominate this period (Van de Vijver et al., 2002a). In the MS curve a small peak at 456 cm depth, points to an increased in-wash of minerogenic material, which could support this hypothesis. In general MS values are slightly higher in the core from sub-unit B (Fig. 3) on, which could also contribute to the lower TOC values in this sub-unit.

In sub-unit C (Fig. 3), which corresponds well with sub-zone 2b in Fig. 4 and Fig. 5 (4630–4090 cal yr BP), TOC values decrease again and attain their lowest values within unit 1. At the same time HI values are low and OIR6 values are high, indicating bad preservation of the OM. The diversity of the flora is higher than in the previous sub-zone and from the plant macrofossil record, one could conclude that the environmental conditions became slightly drier. In the diatom diagram, several species of zone 1 reappear together with *Chamaepinnularia australomediocris* and reduce the dominance of *Eunotia paludosa*. The diversity of the flora might be explained by the existence of a bog with ponds or small very wet depressions, and hummocks. *Montia fontana*, *Ranunculus bitermatus*, *Philonotis tenuis* and the diatom *Achnanthes minutissimum* are associated with these ponds while *Breutelia integrifolia*, *Eunotia paludosa* var. *paludosa* and *Chamaepinnularia soehrensii* var. *musciicola* grew in the wet depressions. *Ptychomnium densifolium*, *Bartramia* cf. *patens*, *Sanionia uncinata*, *Pohlia wahlenbergii*, *Ditrichum conicum* and the diatoms *Psammodictyon confusiforme* and *Adlafia bryophila* would have occupied the drier hummocks in the bog. *D. conicum* and *Azorella selago* can also be brought in to the bog by run-off water or wind. The slightly drier conditions can be responsible for the lower TOC values and the relatively bad

OM preservation. The relatively lower TOC values in sub-unit C can partly be a result of slightly higher MS values.

In sub-unit D (Fig. 3), TOC values increase, but are very fluctuating. The HI and OI are generally higher and lower respectively than in sub-unit C, but show also prominent fluctuations in comparison with the sub-units described before and so preservation of the OM is somewhat better but “unstable”. MS values are somewhat lower than in the previous sub-unit. In sub-zone 2c (4090–2770 cal yr BP) the same species as in sub-zone 2b are present except for *Bryum* sp., *Breutelia integrifolia*, Poaceae and *Ranunculus biternatus*. The generally drier conditions in the bog, which have started in sub-zone 2b, continue in sub-zone 2c and are maybe more accentuated. The species associated with bog ponds or very wet depressions (*Breutelia integrifolia*, *Philonotis tenuis*, *Achnanthidium minutissimum*, *Psammothidium confusiforme* and *Ranunculus biternatus*) disappear, pointing to the disappearance of the “hollow and hummock” micro-topography. From the macrofossil record it can be concluded that the site was covered by a relatively drier terrestrial moss vegetation with some *Juncus* sp. In the upper part of sub-zone 2c *Polytrichum* sp., *Polytrichum juniperinum/piliferum* point to more acidic conditions on the peat bog. These acidic conditions could explain the somewhat better preservation of the OM in the upper part of sub-unit D. The increased percentages of *Eunotia paludosa* and *Chamaepinnularia soehrensii* var. *musciola* confirm these acidic conditions.

In Unit 2, the sub-units registered in the geochemical and magnetic susceptibility parameters and the zones defined in the moss and phanerogam diagrams are less coincident. However, the coincidence of the boundaries between Unit 1 and Unit 2 and between the botanical zones 2c and 3 is striking. This boundary probably represents a major environmental change in the Morne Rouge record. In general, background MS values are clearly higher in Unit 2 compared to Unit 1, pointing to a higher minerogenic input in Unit 2. As a consequence, the lower TOC values in Unit 2 are probably, as least partly, due to the dilution of the OM by the higher input of minerogenic material (Thouveny et al., 1994). The peaks in the MS curve are due to the presence of scattered scoriae (except at a depth between 110 and 114 cm where the scoriae are accumulated in a layer) originating from the crater slopes. As the core site is situated in a volcano crater, there are only two ways to explain a higher input of minerogenic material: (i) erosion and transport of sediment by run-off from the crater slopes and (ii) transport of sediment by wind from the crater slopes. In the first hypothesis, one could expect moss species typical for rocky and stony habitats to be found in the macrofossil record, washed into the bog from the adjacent slopes. As this is not the case, a more pronounced wind regime prevailing on the island from ca. 2800 cal yr BP on, seems the most probable explanation.

When looking at the macrofossil record, a clear vegetation change occurs at the transition from zone 2 to zone 3 (2770–1510 cal yr BP). The drier acidic (oligotrophic) species of zone 2 disappear and *Bryum* sp and *Breutelia integrifolia* are constantly present, except for two samples (184 and 199 cm) and in sub-zone 4b (1150–870 cal yr BP). In the samples at 184 and 199 cm the two former species are replaced by *Ptychomnium densifolium* which is also present in sub-zone 4c (870–0 cal yr BP). *Juncus* sp. still occurs in zones 3 and 4 but in lower quantities than in zone 2. Also *Azorella selago* is constantly present in both these zones with a second peak in the presence of leaf remains in the lower part of zone 3. When looking at the MS curve the highest values occur in sub-unit E. When accepting the stronger wind regime hypothesis, the period between ca. 2800 and 2000 cal yr BP was probably characterised by the strongest winds in the whole record. This could explain the greater abundance of *A. selago* as

this is a typical cushion forming fell-field species, whose growth form is adapted to very strong winds. Another possibility is that *A. selago* was blown into the crater due to the stronger wind regime. Parts of this plant (stems) are regularly found in quite big quantities in insect traps on the island, proving the ability of transport by wind of this species (B. Van de Vijver, pers. comm.). *Limosella australis* appears for the first time in the sequence in the lower part of zone 3. It is also clearly represented in sub-zones 4b and 4c. This species grows in wet conditions, usually on a thin layer of organic mud (Gremmen, 1982). Also *B. integrifolia* and *Bryum* sp. are species which can indicate more minerotrophic conditions and availability of nutrients in the peat bog (Gremmen, 1982). This is consistent with a higher content of minerogenic material in the Morne Rouge record after ca. 2800 cal yr BP, expressed by generally higher MS values and consequently lower TOC values.

The diatom composition reflects the presence of an open water body near the coring site. *Aulacoseira* cf. *distans*, *Stauroforma exiguiiformis* and *Staurosira pinnata* are typically found nowadays on the sub-Antarctic islands in larger (shallow) pools and small lakes (Van de Vijver et al., 2001). The combination of these aquatic diatoms with more bryophilic species such as *Chamaepinnularia evanida*, *C. australomediocris* and *Planothidium aueri* may indicate that the exact location of the waterbody did not entirely coincide with the coring site, but was situated at a certain distance, with lake water flooding the site from time to time. The presence of *Aulacoseira* cf. *distans*, frequently reported as an indicator for continuous mixing of the water column, can confirm the idea of increased wind activity. *Adlafia bryophila*, *Achnantheidium minutissimum* and *Psammothidium confusiforme* regain a subdominant position which may point to the fact that the open water body was surrounded by moss vegetation as was the case in the earliest samples of this core.

As already mentioned above, sub-zone 4b can be distinguished by the absence of *Bryum* sp. and *Breutelia integrifolia* and the presence of *Bucklandiella* sp. and *Ditrichum strictum/immersum*. This sub-zone is also characterised by the presence of a scoriae layer which coincides with a broad peak in the MS curve. TOC values are very low in sub-zone 4b and especially in the upper part of this sub-zone, consistent with the scoriae layer, HI values are low and OIRE6 values are higher than 200 mg O₂/g TOC pointing to a bad preservation of the OM. This is also supported by TpS2 values which attain their highest values for the whole record (> 470 °C). Superimposed on the stronger wind regime, a wet event could have occurred roughly between 1150 and 870 cal yr BP culminating in the deposition of a scoriae layer around 900 cal yr BP. Stronger precipitation could have facilitated slope erosion and the free drainage of coarse scoriae. The presence of *Bucklandiella* sp. and *D. strictum/immersum*, characteristic species for rocky habitats, points in the same direction. Within the diatom composition, typical moss-inhabiting species such as *P. aueri* temporarily disappear and are replaced by a dominance of aquatic species. *Diatomella balfouriana*, normally growing on dry soils and very dry mosses (Van de Vijver et al., 2002a), presents its highest abundance here. The composition seems to confirm the hypothesis of a wetter event causing more run-off and erosion.

Referring to the cross section of the Morne Rouge crater and the results of the three cores (Fig. 2), one can conclude that the lake was not present from the beginning of the infilling of the crater basin. The maximum coring depth reaches 8.20 m and the sediment found in the three cores consists of peat, which started to accumulate between ca. 6500 and 6220 calibrated years ago. This means that, initially, the complete crater basin was covered with vegetation during several thousands of years resulting in a peat deposit of a considerable thickness. The Morne Rouge crater (and consequently also the lake present nowadays) is a

closed basin without any inlet or outlet and the water balance depends entirely on precipitation and evaporation. The question can be asked why and when the lake was formed. One hypothesis could involve the onset of the stronger wind regime at ca. 2800 cal yr BP. At that time, diatom species characteristic of open water bodies start to occur in the Morne Rouge record, in combination with more bryophilic species, pointing to the presence of a lake near the coring site. Field survey on the island, and especially in the Vallée des Branloires (Fig. 1) where many “lakes” are present, revealed that all of them are formed by wind erosion of the vegetation and underlying peat deposits due to the strong winds on the island. As the ground water table is at or nearly at the soil surface, open water bodies come into existence which can persist as no vegetation is present on the island able to overgrow and fill in a water body, an ecological phenomenon well known in the Northern Hemisphere. The difference in depth where the start of the stronger wind regime is situated in the peat core (287 cm) and the water depth in the middle of the lake (ca. 4 m) gives a difference of more than 1 m, which can be explained by supposing erosion of the peat surface when the lake was formed. The lake was bordered by a peat bog which continued growing and accumulating, resulting in a lake that shows nowadays a maximum depth of ca. 4 m.

6. Palaeoclimatic implications

Based on the multi-proxy data from the Morne Rouge sequence, an attempt can be made to infer climatic changes during the last ca. 6200 years on Ile de la Possession (Iles Crozet) (Fig. 7). The first period, starting at ca. 6200 cal yr BP and lasting to ca. 5560 cal yr BP, is probably a period in which relatively warm climatic conditions prevailed. Biological production (plants and diatoms) was high, resulting in the highest TOC values of the core. At the end of this period, a first major change occurs in the species assemblage of the macrobotanical as well as in the diatom record. Based on the geochemical and magnetic susceptibility data, a clear boundary is present around 5560 cal yr BP. On the one hand, biological production decreases suddenly and mosses are hardly present, especially above the sample at 464 cm. On the other hand, the OM is better preserved in this part of the core (ca. 470–415 cm). From a botanical point of view, this change could be interpreted as a phase in an ecological succession, evolving from an open patchy vegetation with the presence of small ponds and rock outcrops, to a wet, acidic closed vegetation on a peaty soil, consisting nearly entirely of *Juncus* sp. However, taking into account all the proxy data, a hypothesis of a more general environmental change can be proposed in order to explain the sudden shift in all the records. As the sequence was sampled in a volcano crater, forming a “closed” basin, environmental change can be considered as climatic change. A colder period can explain the low biological production and also the good preservation of the OM. The latter can also be achieved by a sudden rise of the water table due to wetter climate.

This cold and/or wet period lasted until ca. 4630 cal yr BP. After that, the moss vegetation re-developed and biological production increased. Diatom evidence suggests a similar situation, as attested by the presence of *Adlafia bryophila* and *Psammothidium confusiforme*, two species preferring wet moss habitats. Between ca. 4630 and 4090 cal yr BP a “hollow and hummock” micro-topography developed at the peat surface, with wetter depressions and drier hummocks. After 4090 cal yr BP the wetter species disappeared and a generally drier, acidic bog came into existence. During these two latter phases, drier and maybe warmer climatic conditions prevailed on the island.

At ca. 2780 cal yr BP, a second major change occurred in the Morne Rouge record, clearly visible in all the proxy data. Macrobotanical remains and diatoms point to wetter conditions

on the site. However, the most striking feature is perhaps the increase of mineral input (scoriae) and the, at least partly, related TOC decrease. Probably, wetter but above all windier climatic conditions prevailed on the island. As a result of the stronger wind regime starting at 2800 cal yr BP, the lake in the peat bog of the Morne Rouge crater came into existence.

Palaeobotanical studies are rather scarce in the sub-Antarctic. For Ile de la Possession (Iles Crozet) only two studies were published ([Bellair-Roche, 1972] and [van Zinderen Bakker, 1972]). The studied sequences were not or not well enough chronologically constrained to infer a climate history. Maybe one of the best dated palynological studies of the southern Indian Ocean islands was made on the Iles Kerguelen (Young and Schofield, 1973), spanning the last glacial-interglacial transition and the Holocene. At 5000 ^{14}C yr BP (ca. 5700 cal yr BP), a shift from a warm climate to colder conditions was inferred from the pollen data. Although the Morne Rouge sequence started only at about 6200 cal years ago, a similar shift from a warm to a colder climate seems also to be present in the Morne Rouge record at 5560 cal yr BP. However, taking into consideration the treeless and phanerogam-poor flora of sub-Antarctic islands, it can be questioned whether palynology alone can be used as a climate proxy as Young and Schofield (1973) did (Birks and Birks, 2000; see also Van der Putten, 2008).

Based on radiocarbon dating of organic deposits exposed following the recent (since the 1970's) retreat of the Ampère glacier on Iles Kerguelen, three different periods of glacier retreat, corresponding to warm periods, were defined by Frenot et al. (1997). One occurred at ca. 4600 ^{14}C yr BP (ca. 5160 cal yr BP). The warm period at 5160 cal yr BP seems not to be consistent with the shift to colder conditions deduced by Young and Schofield (1973) at ca. 5700 cal yr BP and in the Morne Rouge sequence between 5560 and 4630 cal yr BP. Glacier fluctuations however, are not only governed by temperature changes. Hydrological changes are as important in the context of expansion or retreat of glaciers, even without any important temperature change. Changes in glacier expansion can also be inherent in the glacier dynamics itself. Glaciers terminating in lakes or in tidewater for example, are subject to instabilities associated with calving termini (Porter, 2000).

A major widespread climatic change, with possible equivalents in many records from various regions in both hemispheres, is dated to 5600–5000 cal yr BP and corresponds to global cooling and contrasting patterns of hydrological change (Magny and Haas, 2004). Two Holocene marine cores situated near the PFZ, in the South Atlantic Ocean ([Hodell et al., 2001] and [Nielsen et al., 2004]) show a climatic optimum in the first half of the Holocene, after which a neoglacial cooling was registered. In Hodell et al. (2001) the neoglacial started abruptly at 5000 cal yr BP and lasted until 3000 cal yr BP when Sea Surface Temperatures warmed slightly for a period of 1000 calibrated years. Nielsen et al. (2004) concluded from their data that the neoglacial started more gradually at 6000 cal yr BP and lasted until 2900 cal yr BP after which a late-Holocene warming occurred. Based on our data, the cool/wet period starting at 5560 cal yr BP, does not last as long as registered in the marine cores. From ca. 4600 cal yr BP slightly drier conditions prevailed on the site and biological production increased, probably pointing to less harsh climatic conditions.

The most striking change in all proxy data in the Morne Rouge record occurs at ca. 2800 cal yr BP. This date is consistent with the end of the neoglacial in the marine records ([Hodell et al., 2001] and [Nielsen et al., 2004]). However, we were not able to interpret the change in our data as a climatic warming as inferred from the marine data. Windier and wetter conditions, caused by an intensification of the Southern Westerlies, are a more probable scenario to

explain the proxy record of the Morne Rouge. The late Holocene warming in the marine records of Hodell et al. (2001) and Nielsen et al. (2004) is “exceptional” in comparison with other records in the Southern Ocean. Late Holocene neoglacial cooling, starting somewhere between 3000 and 2400 ¹⁴C yr BP (ca. 3100 and 2350 cal yr BP), has been found in various marine sediment sequences from the Antarctic Peninsula region and the Scotia sea ([Domack et al., 2001], [Yoon et al., 2002] and [Bak et al., 2007]) and also from the Ross Sea (Cunningham et al., 1999). Ingolfsson et al. (1998) reviewed the record on land of the Antarctic continent and concluded that the end of a climatic optimum and a shift to neoglacial readvances occurred around 3000 ¹⁴C yr BP (3100 cal yr BP) on the Antarctic Peninsula and around 2600 ¹⁴C yr BP (2600 cal yr BP) in coastal Victoria Land (Ross sea area). Although the timing of this late Holocene neoglacial in the high southern latitudes seems not to be entirely consistent and precisely dated, a climate change to cold and/or wetter conditions about 2600–2800 cal yr BP is a well known feature in North-West Europe (van Geel and Renssen, 1998). It also seems to be widespread and has been described for several sites outside the North Atlantic region ([van Geel et al., 2000], [Chambers et al., 2007] and [Kroonenberg et al., 2007]) and is consistent with the change to more windy and maybe wetter environmental conditions on Ile de la Possession (Iles Crozet).

Recently, several studies were published on the Holocene history of latitudinal shifts and/or changes in the intensity of the Southern Westerlies in southern South America. Results from a multi-proxy Holocene lake record at 33° 50' S in Central Chile (Jenny et al., 2002) indicate an arid early to mid-Holocene period (9500–5700 cal yr BP) as a result of a southward deflection of the westerly belt. After 5700 cal yr BP, effective moisture increased progressively and, around 3200 cal yr BP, modern humid conditions were established related to intensified Westerlies.

Based on a marine sediment core from the Chilean continental slope at 41°S, Lamy et al. (2001) found generally more arid conditions during the middle Holocene (7700 to 4000 cal yr BP) compared to the late Holocene (4000 to present) as a result of a more poleward located Westerly belt. From 4000 cal yr BP a more stable westerly influence was established. In contrast, Moreno (2004) concluded from a pollen record from a lake core at the same latitude (41°45' S), that a mid-Holocene cooling occurred, concomitant with an increase in humidity, starting from 7600 cal yr BP and lasting until ca. 2900 cal yr BP, brought on by an equatorward shift and/or intensification of the Westerlies. Cooling events were found at 7600, 6900 and 5700 cal yr B. Subsequent warming occurred at ca. 2900 cal yr BP, followed by a rise in precipitation at 1800 cal yr BP.

Pollen and charcoal records from a small mire in southern Chile at 51° S (Villa-Martinez and Moreno, 2007) are interpreted as indicative of variations in the amount of precipitation of westerly origin. Between 10800 and 6800 cal yr BP warm and highly variable moisture conditions occurred due to a highly variable position and/or intensity of the Westerlies. At 6800 cal yr BP a stronger and more stable influence of the Westerlies was established and precipitation increased further in pulses at 5100 and 2400 cal yr BP.

The picture of the Holocene latitudinal shifts and/or intensification of the Westerlies in southern South America is not straightforward. However, the most striking changes in the Morne Rouge sequence, at ca. 5550 and 2800 cal yr BP are consistent with some of the data summarised above. The stronger influence of the Westerlies at 34° S deduced from an increase in effective moisture starting at 5700 cal yr BP, and the establishment of modern humid conditions at 3200 (Jenny et al., 2002) can be tentatively correlated with the results in

the Morne Rouge sequences. Although in the study of Villa-Martinez and Moreno (2007) a more stable influence was established already at 6800 cal yr BP at 51°S, precipitation increased further in pulses at 5100 and 2400 cal yr BP.

van Geel et al. (2000) summarised evidence for cooler and more humid conditions in the Andean region, starting at about 2700–2800 cal yr BP, from palynological, palaeolimnological and glacial records. A more equatorward relocation of the Westerlies is assumed in order to explain the increase of effective precipitation at the northern border of the westerly circulation belt. van Geel et al. (2000) suggest that this climate change occurs on a global scale (see also van Geel et al., 1996) probably caused by solar forcing. An intensification of the westerly activity is also found in the Morne Rouge core at c. 2800 cal yr BP, as proved by a higher input of minerogenic material caused by windier conditions.

On South Georgia (at ca. 55°S in the Atlantic Ocean), late Holocene cooler and/or wetter conditions were found in two organic peat deposits from the Stromness Bay/Husvik Harbour area, based on a macrofossil record ([Van der Putten et al., 2004] and [Van der Putten et al., in press]). Although in one sequence a change to wetter conditions was inferred from the sediment stratigraphy of the core around 2800 cal yr BP (Van der Putten et al., 2004) the virtual vegetation change in both cores is dated around 2000 and 2200 cal yr BP ([Van der Putten et al., 2004] and [Van der Putten et al., in press]). Also in the Stromness Bay/Husvik Harbour area (South Georgia), Rosqvist and Schubert (2003) found, based on loss-on-ignition and grey scale density measurements of a lake sequence, a cold period starting at 2400 cal yr BP and ending at 1600 cal yr BP. Chronological control on proxy data is a concern when comparing the exact timing of oscillations. However, the Morne Rouge sequence as well as both the above mentioned organic sediment cores from South Georgia, are chronologically constrained by radiocarbon dating on moss remains by samples dated just above or under the vegetation change. As samples of a moss peat bank on Elephant Island (Maritime Antarctic) have been found to give some of the most reliable radiocarbon ages in Antarctica ([Björck et al., 1991] and [Ingolfsson et al., 1998]) we consider that the age difference of the late Holocene vegetation change on both islands cannot be assigned to dating errors. When accepting that climate change was the forcing factor for these vegetation changes, we can conclude that, late Holocene palaeoclimate shows an out of phase pattern on South Georgia (between ca. 2200–2000 cal yr BP) and the Iles Crozet (ca. 2800 cal yr BP). As mentioned before, it has been proposed that the Polar Frontal Zone plays an important role as the boundary between Antarctica's climate and that of the rest of the world ([Broecker, 1996], [Bard et al., 1997] and [Domack and Mayewski, 1999]). South Georgia and the Iles Crozet are respectively lying south and north of the PFZ which means that South Georgia shows rather an Antarctic pattern of climate change and the Iles Crozet, a pattern which is consistent with the North Atlantic region. Holocene proxy data supporting this hypothesis are scarce but it can be mentioned that in one of the marine records from the PFZ area (Nielsen et al., 2004), the late Holocene warming (started at 2900 cal yr BP) was interrupted by a fast 4 °C cooling at 2200 cal yr BP and SST stayed below average until 1600 cal yr BP (“Antarctic type” climate). Based on 11 ice-core deuterium records from the Antarctic, a similar cold oscillation occurred centred at 2000 cal yr BP (Masson et al., 2000).

7. Conclusions

The radiocarbon dated, 6200 year old multi-proxy record from Ile de la Possession (Iles Crozet) displays several phases that could be interpreted as ecological and environmental changes which could be tentatively linked to climate change.

From the start of the peat formation (6200 cal yr BP) until ca. 5550 cal yr BP, biological production was high and climatic conditions must have been relatively warm. At ca. 5550 cal yr BP a shift to low biological production occurred, lasting until ca. 4600 cal yr BP. During this period the organic matter is well preserved, pointing to a cold and/or wet environment. At ca. 4600 cal yr BP, biological production increased again. From ca. 4600 cal yr BP until ca. 4100 cal yr BP a “hollow and hummock” micro topography developed at the peat surface, resulting in the presence of a mixture of wetter and drier species in the macrobotanical record. After ca. 4100 cal yr BP, the species of wet habitats disappear and a generally drier, acidic bog came into existence. A major shift in all the proxy data is present at ca. 2800 cal yr BP, pointing to wetter and especially windier climatic conditions on the island probably caused by an intensification and/or latitudinal shift of the southern westerly belt. Caused by a stronger wind regime, a lake was formed in the peat deposits of the crater at that time, and it is still present today.

Two major changes in the Morne Rouge record could be linked to widespread climate change: a shift to colder/wetter conditions at ca. 5550 cal yr BP corresponds with global cooling (Magny and Haas, 2004); a shift to a wetter and windier climate occurring around 2800 cal yr BP can be linked to a widespread climate change (cold and/or wetter conditions) at about 2600–2800 cal yr BP (van Geel et al., 2000). The latter Late Holocene climate change shows an out of phase pattern on South Georgia (between ca. 2200–2000 cal yr BP) and the Iles Crozet (ca. 2800 cal yr BP).

Acknowledgements

This research was made possible thanks to the logistic and financial support of the French Polar Institute (Programme IPEV 136) and the CNRS (Zone atelier de recherches sur l'environnement antarctique et subantarctique). The technical and practical help in the field of Christopher Swan was indispensable. We thank Nicole Vindevogel and Veerle Vandenhende for the LOI analysis. Funding was provided by FWO-Flanders (Programs 1.5.655-94 and G.0203-97) and Ghent University (BOF-0111 2005). We also thank two anonymous reviewers for their very valuable comments on the manuscript.

References

- Bak et al., 2007 Y.-S. Bak, K.C. Yoo, H.I. Yoon, J.-D. Lee and H. Yun, Diatom evidence for Holocene paleoclimatic change in the South Scotia Sea, West Antarctica, *Geosciences Journal* **11** (1) (2007), pp. 11–22.
- Bard et al., 1997 E. Bard, F. Rostek and C. Sonzogni, Interhemispheric synchrony of the last deglaciation inferred from alkenone palaeothermometry, *Nature* **385** (1997), pp. 707–710.
- Barrow and Lewis-Smith, 1983 C.J. Barrow and R.I. Lewis-Smith, Palynological studies in South Georgia: II. Two profiles in Sphagnum Valley, Cumberland West Bay, *British Antarctic Survey Bulletin* **58** (1983), pp. 15–42.
- Bellair-Roche, 1972 N. Bellair-Roche, Palynological study of a bog in Vallée des Branloires, Ile de la Possession, Iles Crozet. In: R.J. Adie, Editor, *Antarctic Geology and Geophysics*, Universitetsforlaget, Oslo (1972), pp. 831–834.

Birks and Birks, 2000 H.H. Birks and H.J.B. Birks, Future uses of pollen analysis must include plant macrofossils, *Journal of Biogeography* **27** (2000), pp. 31–35.

Björck et al., 1991 S. Björck, N. Malmer, C. Hjort, P. Sandgren, O. Ingolfsson, B. Wallén, R.I.L. Smith and B.L. Jonsson, Stratigraphic and palaeoclimate studies of a 5500-year-old moss bank on Elephant Island, Antarctica, *Arctic and Alpine Research* **23** (4) (1991), pp. 361–374.

Blunier and Brook, 2001 T. Blunier and E.J. Brook, Timing of millennial-scale climate change in Antarctica and Greenland during the last glacial period, *Science* **291** (5501) (2001), pp. 109–112.

Blunier et al., 1998 T. Blunier, J. Chappellaz, J. Schwander, A. Dallenbach, B. Stauffer, T.F. Stocker, D. Raynaud, J. Jouzel, H.B. Clausen, C.U. Hammer and S.J. Johnsen, Asynchrony of Antarctic and Greenland climate change during the last glacial period, *Nature* **394** (6695) (1998), pp. 739–743.

Bond et al., 1993 G. Bond, W. Broecker, S. Johnsen, J. McManus, L. Labeyrie, J. Jouzel and G. Bonani, Correlations between climate records from North-Atlantic Sediments and Greenland Ice, *Nature* **365** (6442) (1993), pp. 143–147.

Broecker, 1996 W. Broecker, Paleoclimatology, *Geotimes* **41** (1996), pp. 40–41.

Burov et al., 1986 B.V. Burov, D.K. Nourgaliev and P.G. Jasonov, Palaeomagnetic Analysis, Kazan University Press, Kazan (1986) (in Russian).

Chambers et al., 2007 F.M. Chambers, D. Mauquoy, S.A. Brain, M. Blaauw and J.R.G. Daniell, Globally synchronous climate change 2800 years ago: proxy data from peat in South America, *Earth and Planetary Science Letters* **253** (2007), pp. 439–444.

Chevallier, 1981 L. Chevallier, Notice de la carte géologique au 1: 50 000° de l'Ile de la Possession, Iles Crozet, océan Austral, *Comité National Français de Recherches Antarctiques* **50** (1981), pp. 1–16.

Cunningham et al., 1999 W.L. Cunningham, A. Leventer, J.T. Andrews, A.E. Jennings and K.J. Licht, Late Pleistocene–Holocene marine conditions in the Ross Sea, Antarctica: evidence from the diatom record, *The Holocene* **9** (2) (1999), pp. 129–139.

Davies and Greene, 1976 L. Davies and S.W. Greene, Notes sur la végétation de l'Ile de la Possession (archipel Crozet), *Comité National Français de Recherches Antarctiques* **41** (1976), pp. 1–20.

Denton et al., 1999 G.H. Denton, C.J. Heusser, T.V. Lowell, P.I. Moreno, B.G. Andersen, L.E. Heusser, C. Schluchter and D.R. Marchant, Interhemispheric linkage of paleoclimate during the last glaciation, *Geografiska Annaler Series A-Physical Geography* **81A** (2) (1999), pp. 107–153.

Desplanques and Hébrard, 1972 A. Desplanques and J.P. Hébrard, Complément à l'étude des muscinées recoltées aux Iles Kerguelen et Crozet (Campagne d'été des T.A.A.F. 1969) et notes pédologiques, *Rivière Scientifique* **3** (1972), pp. 59–76.

- Disnar et al., 2003 J.-R. Disnar, B. Guillet, D. Keravis, C. Di-Giovanni and D. Sebag, Soil organic matter (SOM) characterization by Rock-Eval pyrolysis: scope and limitations, *Organic Geochemistry* **34** (2003), pp. 327–343.
- Domack and Mayewski, 1999 E.W. Domack and P.A. Mayewski, Bi-polar ocean linkages: evidence from late-Holocene Antarctic marine and Greenland ice-core records, *The Holocene* **9** (2) (1999), pp. 247–251.
- Domack et al., 2001 E.W. Domack, A. Leventer, R.B. Dunbar, F. Taylor, S. Brachfeld, C. Sjunneskog and O.L.S. Party, Chronology of the palmer deep site, Antarctic Peninsula: a Holocene palaeoenvironmental reference for the circum-Antarctic, *The Holocene*, **11** (1) (2001), pp. 1–9.
- Espitalié et al., 1977 J. Espitalié, J.L. Laporte, M. Madec, F. Marquis, P. Leplat, J. Paulet and A. Boutefeu, Méthode rapide de caractérisation des roches mères, de leur potentiel pétrolier et de leur degré d'évolution, *Revue de l'Institut Français du Pétrole* **32** (1977), pp. 23–42.
- Espitalié et al., 1985 J. Espitalié, G. Deroo and F. Marquis, La pyrolyse Rock-Eval et ses applications; première partie, *Revue de l'Institut Français du Pétrole* **40** (1985), pp. 563–579.
- Frenot, 1986 Frenot, Y., 1986. Interactions entre la faune lombricienne et les systèmes édaphiques d'une Ile Subantarctique: Ile de la Possession, archipel Crozet. Ph.D. Thesis, Université de Rennes I, France, 358 pp.
- Frenot et al., 1997 Y. Frenot, J.-C. Gloaguen, B. Van de Vijver and L. Beyens, Datation de quelques sédiments tourbeux holocènes et oscillations glaciaires aux Iles Kerguelen, *C. R. Acad. Sci. Paris Ecologie* **320** (1997), pp. 567–573.
- Giret, 1987 A. Giret, Géologie des Terres Australes Françaises, *C.N.F.R.A.* **58** (1987), pp. 17–41.
- Gremmen, 1982 N.J.M. Gremmen, *The vegetation of the Subantarctic islands Marion and Prince Edward*, *Geobotany* vol. **3**, Dr W. Junk Publishers, The Hague (1982) 149 pp..
- Grimm, 1987 E.C. Grimm, CONISS: a FORTRAN 77 program for stratigraphically constrained cluster analysis by the method of incremental sum of squares, *Computers and Geosciences* **13** (1987), pp. 13–35.
- Grimm, 2004 E.C. Grimm, TGView. Illenois State Museum, Research and Collections Center Springfield (2004).
- Grosse-Brauckmann, 1986 G. Grosse-Brauckmann, Analysis of vegetative plant macrofossils. In: B.E. Berglund, Editor, *Handbook of Holocene palaeoecology and palaeohydrology*, Wiley, Chichester (1986), pp. 591–618.
- Hébrard, 1970 J.P. Hébrard, Muscinées récoltées aux Iles Kerguelen et Crozet pendant la campagne d'été des Terres Australes et Antarctiques Françaises (1969), *Revue Bryologique et Lichénologique* **37** (1) (1970), pp. 135–162.

- Hodell et al., 2001 D.A. Hodell, S.L. Kanfoush, A. Shemesh, X. Crosta, C.D. Charles and T.P. Guilderson, Abrupt cooling of Antarctic surface waters and sea ice expansion in the South Atlantic sector of the Southern Ocean at 5000 cal yr B.P., *Quaternary Research* **56** (2) (2001), pp. 191–198.
- Hodgson et al., 2004 D.A. Hodgson, P.T. Doran, D. Roberts and A. McMinn, Palaeolimnological studies from the Antarctic and sub-Antarctic islands. In: R. Pientiz, M.S.V. Douglas and J.P. Smol, Editors, *Developments in Palaeoenvironmental Research. Long-term Environmental Change in Arctic and Antarctic Lakes*, Springer, Dordrecht (2004), pp. 419–474.
- Ingolfsson et al., 1998 Ó. Ingolfsson, C. Hjort, P.A. Berkman, S. Björck, E. Colhoun, I.D. Goodwin, B. Hall, K. Hirakawa, M. Melles, P. Möller and M.L. Prentice, Antarctic glacial history since the Last Glacial Maximum: an overview of the record on land, *Antarctic Science* **10** (1998), pp. 326–344.
- Jacob et al., 2004 J. Jacob, J.-R. Disnar, M. Boussafir, A. Sifeddine, B. Turcq and A.L.S. Albuquerque, Major environmental changes recorded by lacustrine sedimentary organic matter since the last glacial maximum near the equator (Lagoa do Caçó, NE Brazil), *Palaeogeography, Palaeoclimatology, Palaeoecology* **205** (2004), pp. 183–197.
- Janssens, 1983 J.A. Janssens, A quantitative method for stratigraphic analysis of bryophytes in Holocene peat, *Journal of Ecology* **71** (1983), pp. 189–196.
- Jasonov et al., 1998 P.G. Jasonov, D.K. Nourgaliev, B.V. Burov and F. Heller, A modernized coercivity spectrometer, *Geologica Carpathica* **49** (1998), pp. 224–225.
- Jenny et al., 2002 B. Jenny, B.L. Valero-Garcés, R. Villa-Martínez, R. Urrutia, M.A. Geyh and H. Veit, Early to Mid-Holocene Aridity in Central Chile and the Southern Westerlies: the Laguna Aculeo record (34°S), *Quaternary Research* **58** (2002), pp. 160–170.
- Jonsgard and Birks, 1995 B. Jonsgard and H.H. Birks, Late-Glacial mosses and environmental reconstructions at Krakenes, western Norway, *Lindbergia* **20** (1995), pp. 64–82.
- Knorr and Lohmann, 2003 G. Knorr and G. Lohmann, Southern Ocean origin for the resumption of Atlantic thermohaline circulation during deglaciation, *Nature* **424** (2003), pp. 532–536.
- Kroonenberg et al., 2007 S.B. Kroonenberg, G.M. Abdurakhmanov, E.N. Badyukova, K. van der Borg, A. Kalashnikov, N.S. Kasimov, G.I. Rychagov, A.A. Svitoch, H.B. Vonhof and F.P. Wesselingh, Solar-forced 2600 BP and Little Ice Age highstands of the Caspian Sea, *Quaternary International* **173–174** (2007), pp. 137–143.
- Lafargue et al., 1998 E. Lafargue, F. Marquis and D. Pillot, Rock-Eval 6 applications in hydrocarbon exploration, production, and soil contamination studies, *Revue de l'Institut Français du Pétrole* **53** (4) (1998), pp. 421–437.
- Lamy et al., 2001 F. Lamy, D. Hebbeln, U. Rohl and G. Wefer, Holocene rainfall variability in southern Chile: a marine record of latitudinal shifts of the Southern Westerlies, *Earth and Planetary Science Letters* **185** (3–4) (2001), pp. 369–382.

Lamy et al., 2002 F. Lamy, C. Rühlemann, D. Hebbeln and G. Wefer, High-and low-latitude climate control on the position of the southern Peru–Chile Current during the Holocene, *Paleoceanography* **17** (2) (2002), p. 1028.

Magny and Haas, 2004 M. Magny and J.N. Haas, A major widespread climatic change around 5300 cal. yr BP at the time of the Alpine Iceman, *Journal of Quaternary Science* **19** (5) (2004), pp. 423–430.

Masson et al., 2000 V. Masson, F. Vimeux, J. Jouzel, V. Morgan, M. Delmotte, P. Ciais, C. Hammer, S. Johnsen, V.Y. Lipenkov and E. Mosley-Thompson, Holocene climate variability in Antarctica based on 11 ice-core isotopic records, *Quaternary Research* **54** (3) (2000), pp. 348–358.

McCormac et al., 2004 F.G. McCormac, A.G. Hogg, P.G. Blackwell, C.E. Buck, T.F.G. Higham and P.J. Reimer, SHCal04 Southern Hemisphere Calibration 0–11.0 cal kyr BP, *Radiocarbon* **46** (2004), pp. 1087–1092.

Moreno, 2004 E. Moreno, Millennial-scale climate variability in northwest Patagonia over the last 15,000 yr, *Journal of Quaternary Science* **19** (1) (2004), pp. 35–47.

Nielsen et al., 2004 S.H.H. Nielsen, N. Koç and X. Crosta, Holocene climate in the Atlantic sector of the Southern Ocean: controlled by insolation or ocean circulation?, *Geology* **32** (4) (2004), pp. 317–320.

Ochyra, 1998 R. Ochyra, The moss flora of King George Island, Antarctica. W. Szafer Institute of Botany, Polish Academy of Sciences, Cracow (1998) 278 pp..

Porter, 2000 S.C. Porter, Onset of Neoglaciation in the Southern Hemisphere, *Journal of Quaternary Science* **15** (4) (2000), pp. 395–408.

Rosqvist and Schuber, 2003 G.C. Rosqvist and P. Schuber, Millennial-scale climate changes on South Georgia, Southern Ocean, *Quaternary Research* **59** (2003), pp. 470–475.

Steig and Alley, 2002 E.J. Steig and R.B. Alley, Phase relationship between Antarctic and Greenland climate records, *Annals of Glaciology* **35** (2002), pp. 451–456.

Steig et al., 1998 E.J. Steig, E.J. Brook, J.W.C. White, C.M. Sucher, M.L. Bender, S.J. Lehman, D.L. Morse, E.D. Waddington and G.D. Clow, Synchronous climate changes in Antarctica and the North Atlantic, *Science* **282** (1998), pp. 92–95.

Stuiver and Reimer, 1993 M. Stuiver and P.J. Reimer, Extended ^{14}C data base and revised CALIB 3.0 ^{14}C age calibration program, *Radiocarbon* **35** (1993), pp. 215–230.

Stockmarr, 1976 J. Stockmarr, Tablets with spores used in absolute pollen analysis, *Pollen & Spores* **13** (4) (1976), pp. 615–621.

Telford et al., 2004 R.J. Telford, E. Heegaard and H.J.B. Birks, The intercept is a poor estimate of a calibrated radiocarbon age, *The Holocene* **14** (2) (2004), pp. 296–298.

Thouveny et al., 1994 N. Thouveny, J.-L. de Beaulieu, E. Bonifay, K.M. Creer, J. Guiot, M. Icole, S. Johnsen, J. Jouzel, M. Reille, T. Williams and D. Williamson, Climate variations in Europe over the past 140 kyr deduced from rock magnetism, *Nature* **371** (1994), pp. 503–506.

Van der Putten, 2008 Van der Putten, N., 2008. Post-glacial palaeoecology and palaeoclimatology in the sub-Antarctic. Ph.D. Thesis, Ghent University, Ghent, Belgium, 262 pp.

Van der Putten et al., 2004 N. Van der Putten, H. Stieperaere, C. Verbruggen and R. Ochyra, Holocene palaeoecology and climate history of South Georgia (sub-Antarctic) based on a macrofossil record of bryophytes and seeds, *The Holocene* **14** (3) (2004), pp. 382–392.

Van der Putten et al., in press Van der Putten, N., Verbruggen, C., Ochyra, R., de Beaulieu, J.-L., De Dapper, M., Spassov, S., Hus, J., Thouveny, N., in press. Peat bank growth, Holocene palaeoecology and climate history of South Georgia (sub-Antarctica), based on a botanical macrofossil record. *Quaternary Science Reviews*.

Van der Werff, 1955 A. Van der Werff, A new method for cleaning and concentrating diatoms and other organisms, *Verhandlungen der Internationalen Vereinigung für theoretische und angewandte Limnologie* **12** (1955), pp. 276–277.

Van de Vijver and Beyens, 1999a B. Van de Vijver and L. Beyens, Freshwater diatoms from Ile de la Possession (Crozet Archipelago, Subantarctica): an ecological assessment, *Polar Biology* **22** (1999), pp. 178–188.

Van de Vijver and Beyens, 1999b B. Van de Vijver and L. Beyens, Moss diatom communities from Ile de la Possession. (Crozet, Subantarctica) and their relationship with moisture, *Polar Biology* **22** (1999), pp. 219–231.

Van de Vijver et al., 2001 B. Van de Vijver, P. Ledeganck and L. Beyens, Habitat preferences in freshwater diatom communities from Kerguelen (TAAF, Subantarctica), *Antarctic Science* **13** (1) (2001), pp. 28–36.

Van de Vijver et al., 2002a B. Van de Vijver, Y. Frenot and L. Beyens, Freshwater diatoms of Ile de la Possession (Crozet archipelago, sub-Antarctica), *Bibliotheca Diatomologica* **46** (2002), pp. 1–412.

Van de Vijver et al., 2002b B. Van de Vijver, P. Ledeganck and L. Beyens, Soil diatom communities from Ile de la Possession (Crozet, Subantarctica), *Polar Biology* **25** (2002), pp. 721–729.

Van de Vijver et al., 2004 B. Van de Vijver, L. Beyens and H. Lange-Bertalot, The genus *Stauroneis* in the Arctic and (sub-)Antarctic Regions, *Bibliotheca Diatomologica* **51** (2004), pp. 1–317.

van Geel and Renssen, 1998 B. van Geel and H. Renssen, Abrupt climate change around 2650 BP in North-West Europe : evidence for climatic teleconnections and a tentative explanation. In: A.S. Issar and N. Brown, Editors, *Water, Environment and Society in Times of Climatic Change*, Kluwer Academic Publishers, Netherlands (1998), pp. 21–41.

van Geel et al., 1996 B. van Geel, J. Buurman and H.T. Waterbolk, Archaeological and palaeoecological indications of an abrupt climate change in The Netherlands, and evidence for climatological teleconnections around 2650 BP, *Journal of Quaternary Science* **11** (6) (1996), pp. 451–460

van Geel et al., 2000 B. van Geel, C.J. Heusser, H. Renssen and C.J.E. Schuurmans, Climatic change in Chile at around 2700 BP and global evidence for solar forcing : a hypothesis, *The Holocene* **10** (5) (2000), pp. 659–664

van Strydonck and van den Borg, 1990–1991 M. van Strydonck and K. van den Borg, The construction of a preparation line for AMS-targets at the Royal Institute for Cultural Heritage Brussels, *Bulletin Koninklijk Instituut van het Kunstepatrimonium* **vol. 23** (1990–1991), pp. 228–234.

van Zinderen Bakker, 1972 E.M.S. van Zinderen Bakker, Pollen analysis of peat samples of Holocene age from Ile de la Possession (Crozet Islands, sub-Antarctic). In: E.M.S. van Zinderen Bakker, Editor, *Palaeoecology of Africa, the surrounding islands and Antarctica*, Balkema, Cape Town (1972), pp. 31–34.

Villa-Martínez and Moreno, 2007 R. Villa-Martínez and P.I. Moreno, Pollen evidence for variations in the southern margin of the westerly winds in SW Patagonia over the last 12,600 years, *Quaternary Research* **68** (2007), pp. 400–409.

Wasylikowa, 1986 K. Wasylikowa, Analysis of fossil seeds and fruits. In: B.E. Berglund, Editor, *Handbook of Holocene palaeoecology and palaeohydrology*, Wiley, Chichester (1986), pp. 571–590.

Yoon et al., 2002 H.I. Yoon, B.-K. Park, Y. Kim and C.Y. Kang, Glaciomarine sedimentation and its paleoclimatic implications on the Antarctic Peninsula shelf over the last 15,000 years, *Palaeogeography, Palaeoclimatology, Palaeoecology* **185** (3–4) (2002), pp. 235–254

Young and Schofield, 1973 S.B. Young and E.K. Schofield, Pollen evidence for Late Quaternary climate changes on Kerguelen Island, *Nature* **245** (1973), pp. 311–312.

Figures and Tables

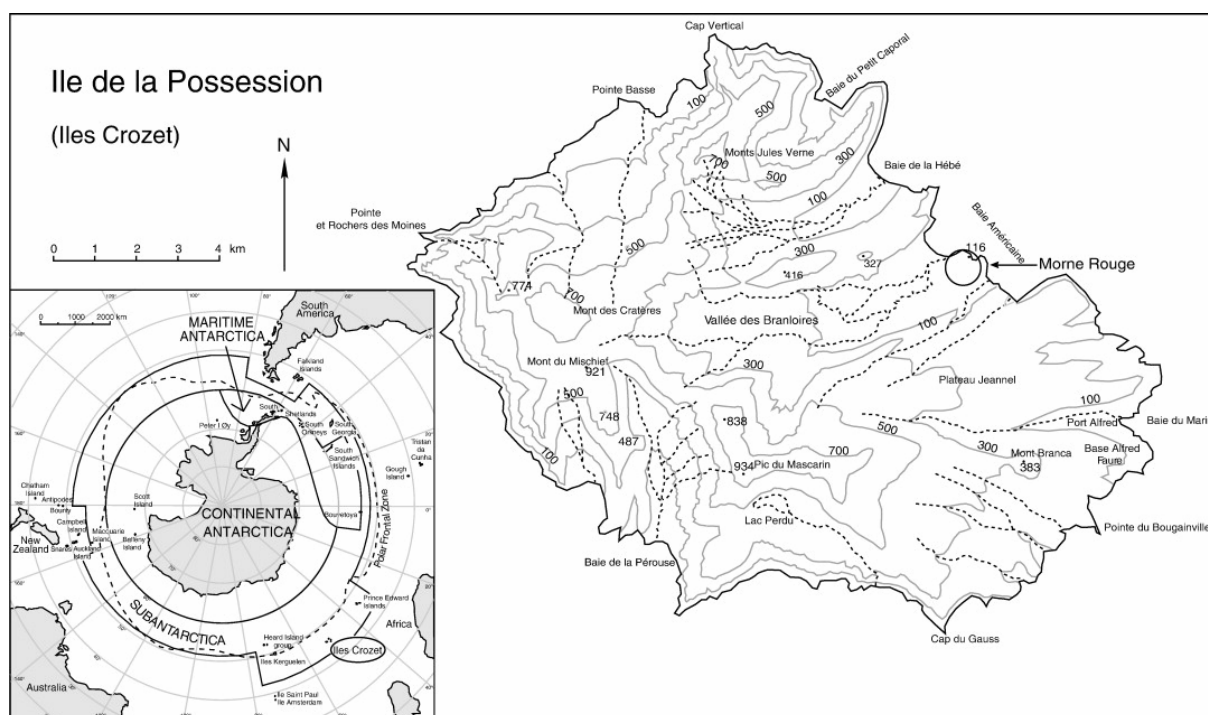


Fig. 1. Map of the mid- and high-southern latitudes with the definition of the sub-Antarctic region and the location of the Polar Frontal Zone. Map of Ile de la Possession (Iles Crozet) and location of the study site.

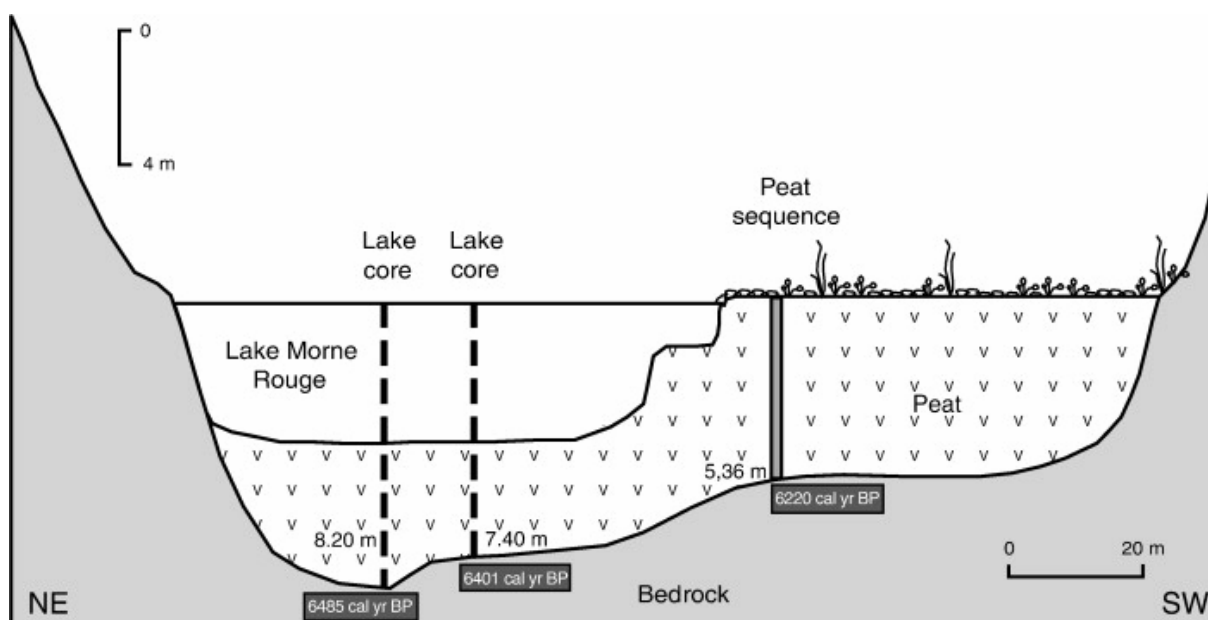


Fig. 2. NE-SW cross-section of the Morne Rouge crater with the location of the Morne Rouge sequence and the two lake cores. Radiocarbon dates of the base of the three cores are indicated.

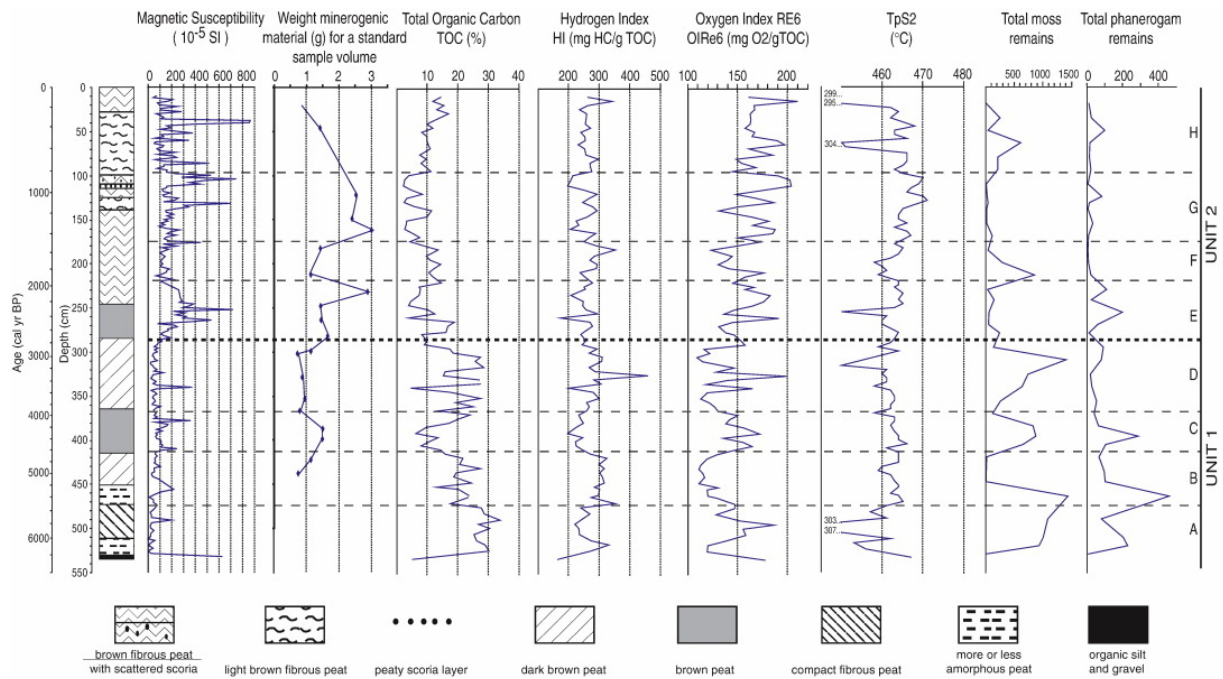


Fig. 3. Sediment stratigraphy, magnetic susceptibility, weight minerogenic material and geochemical data (Rock Eval 6) of the Morne Rouge core, represented on a depth as well as on an age scale. Total moss and phanerogam remains are represented for a known volume of sample (10 ml).

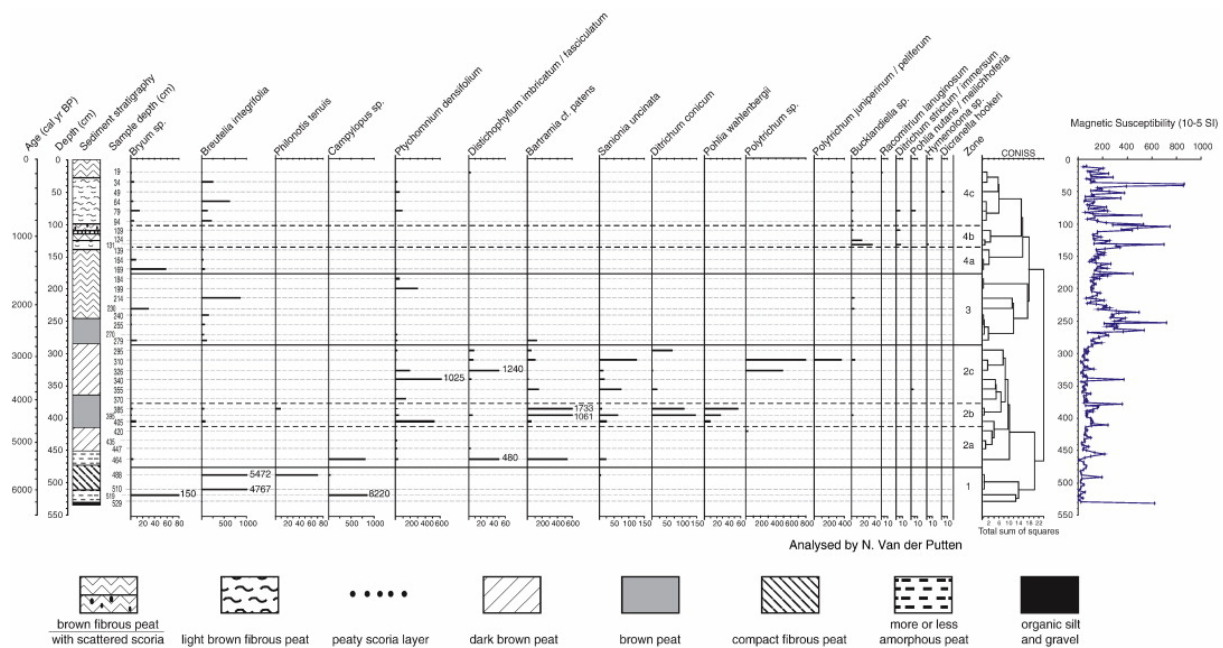


Fig. 4. Bryophyte macrofossil stratigraphy for the Morne Rouge sequence. Note different abundance scales for some species.

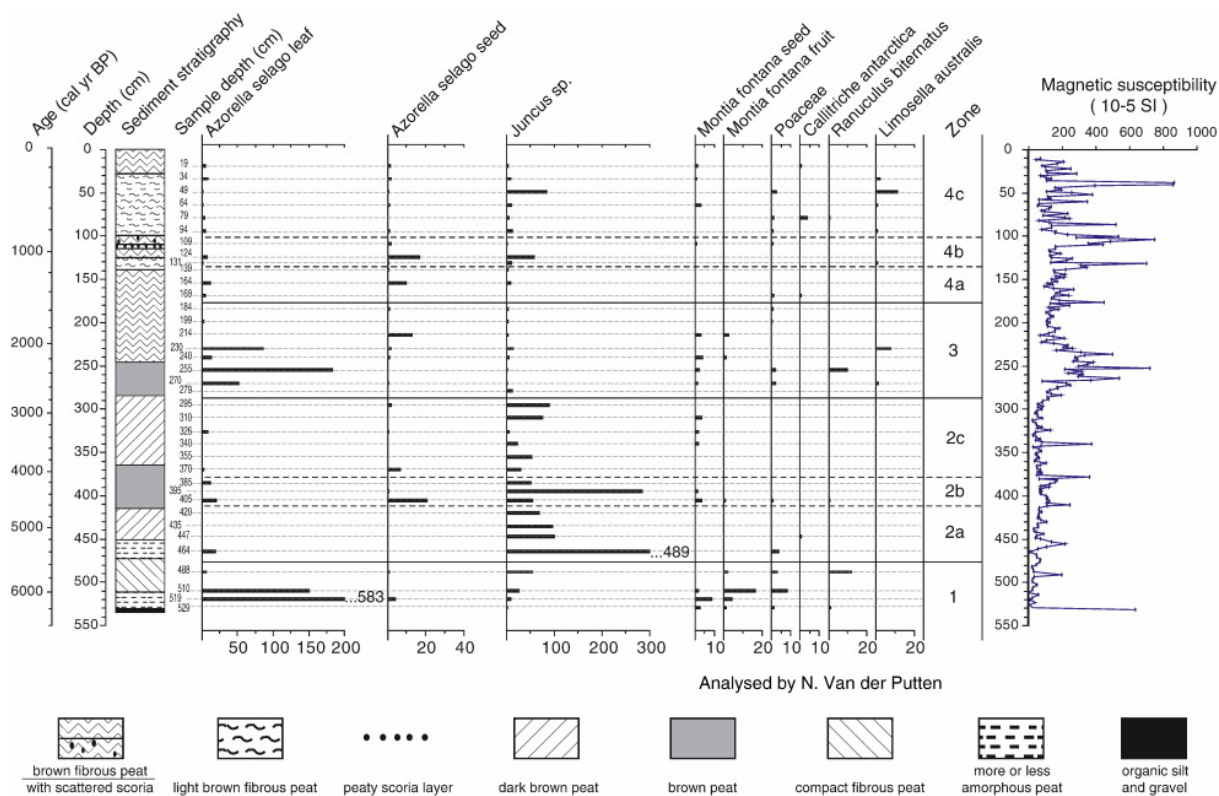


Fig. 5. Phanerogam macrofossil stratigraphy for the Morne Rouge sequence. Note different abundance scales for some species.

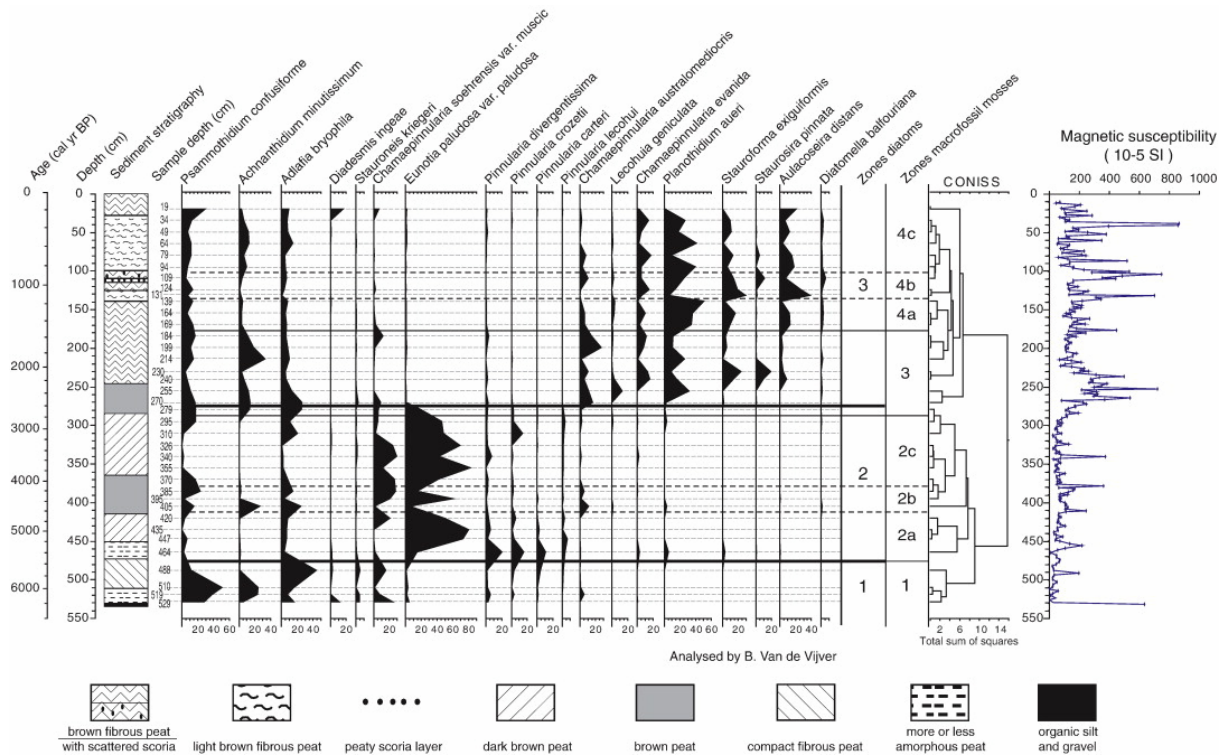


Fig. 6. Diatom stratigraphy for the Morne Rouge sequence.

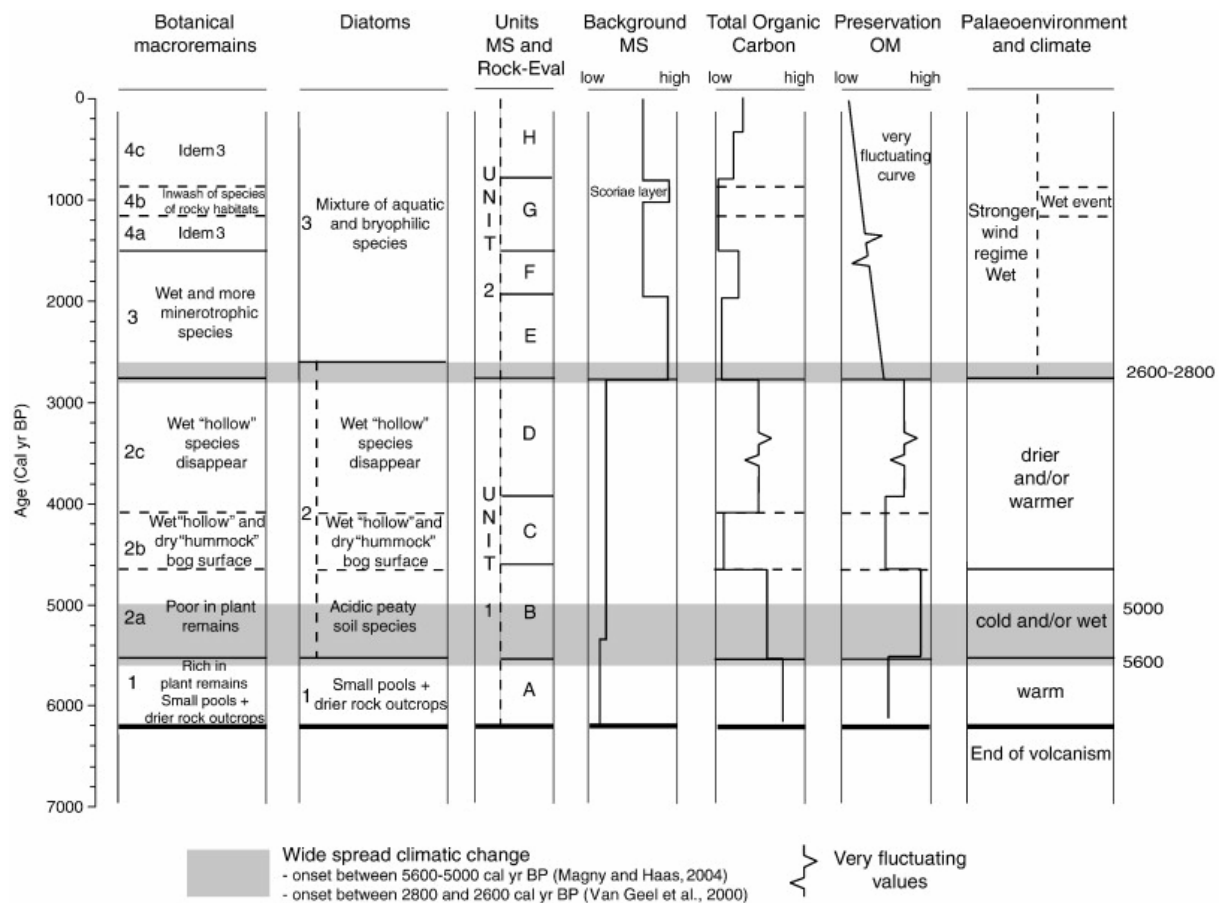


Fig. 7. Summarising schema of the multiproxy record of the Morne Rouge sequence and the resulting reconstruction of the past environmental conditions.

Table 1. : Rock magnetic parameters of single scoriae and peat samples obtained from hysteresis measurements

Sample	Depth	Lithology	χ_{hifi} (400 to 500 mT)	M_{rs}
	[cm]		[$10^{-8} \text{ m}^3/\text{kg}$]	[mAm^2/kg]
mr1-01s	32	Scoria	5.4	426.1
mr1-06sb	42	Scoria	9.7	183.6
mr1-06sr	42	Scoria	10.8	121.0
mr1-11s	178	Scoria	13.5	19.9
mr2-10s	344	Scoria	66.3	7.2
mr2-13s	412	Scoria	31.5	52.5
		<i>Mean</i>	22.9	135.1
		$\pm \text{Std dev}$	9.4	64.2
mr1-01w	32	Peat	− 0.4	22.3
mr1-11w	178	Peat	1.8	5.6
mr2-06w	336	Peat	0.5	2.8
mr2-10w	344	Peat	0.6	2.6
mr2-13w	412	Peat	2.6	4.0
		<i>Mean</i>	1.0	7.4
		$\pm \text{Std dev}$	0.5	3.7

Table 2. : Radiocarbon dates for the Morne Rouge sequence

Morne Rouge peat sequence				
Code	Depth below surface (cm)	Radiocarbon date yr BP	Calibrated date (BP)	Dates used in age-depth model
KIA-32605	64	720 ± 25	1σ 571–663	640
			2σ 564–671	
KIA-32602	169	1510 ± 25	1σ 1309–1360	1340
			2σ 1301–1391	
KIA-32604	279	2650 ± 25	1σ 2723–2753	2740
			2σ 2545–2776	
KIA-32603	405	4050 ± 30	1σ 4421–4516	4480
			2σ 4303–4570	
NZA-11509	532	5480 ± 60	1σ 6127–6297	6220
			2σ 6000–6316	
<i>Morne Rouge lake cores</i>				
NZA-11510	805	5750 ± 60	1σ 6405–6561	6485
			2σ 6319–6640	
NZA-11512	720	5670 ± 74	1σ 6308–6464	6400
			2σ 6280–6626	