

Measurements of HCl in the volcanic plumes of Calbuco (2015) and Raikoke (2019)

Lieven Clarisse, Alexandre Deguine, Tim Hultberg, Nicolas Theys, Simon Carn, Karen Fontijn, Luna Decoster, Juliette Hadji-Lazaro, Daniel Hurtmans, Claude Camy-Peyret, et al.

▶ To cite this version:

Lieven Clarisse, Alexandre Deguine, Tim Hultberg, Nicolas Theys, Simon Carn, et al.. Measurements of HCl in the volcanic plumes of Calbuco (2015) and Raikoke (2019). EGU General Assembly 2020, May 2020, Online, Germany. 10.5194/egusphere-egu2020-10651. insu-03018470

HAL Id: insu-03018470 https://insu.hal.science/insu-03018470

Submitted on 6 Dec 2020

HAL is a multi-disciplinary open access archive for the deposit and dissemination of scientific research documents, whether they are published or not. The documents may come from teaching and research institutions in France or abroad, or from public or private research centers. L'archive ouverte pluridisciplinaire **HAL**, est destinée au dépôt et à la diffusion de documents scientifiques de niveau recherche, publiés ou non, émanant des établissements d'enseignement et de recherche français ou étrangers, des laboratoires publics ou privés.



Measurements of HCl in the volcanic plumes of Calbuco (2015) and Raikoke (2019)



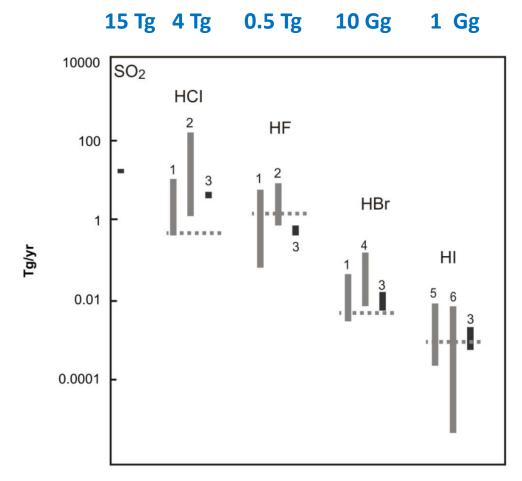


L. Clarisse, A. Deguine, T. Hultberg, N. Theys, S. Carn, K. Fontijn, L. Decoster, J. Hadji-Lazaro, D. Hurtmans, C. Camy-Peyret, C. Clerbaux and P.-F. Coheur



Volcanic emissions of HCl

- After H₂O, CO₂ and SO₂, **Hydrogen chloride (HCI)** is the main volcanic gas species, and most important halogen halide (Symonds, Rose and Reed; 1988).
- Important effects on environment/ecosystems/soils/air quality (acidification)
- Chemical tracer of magma degassing and other subsurface processes in both syn-eruptive and quiescent degassing
- Estimated yearly emissions between 1 and 10 Tg. But very little is known on the halogen budget of large-size eruptions



Arc related volcanic emissions of halogens

Pyle, D. M., and T. A. Mather. "Halogens in igneous processes and their fluxes to the atmosphere and oceans from volcanic activity: a review." *Chemical Geology* 263.1-4 (2009): 110-121.

HCI/SO₂ ratios

- Average HCl/SO_2 : \sim **0.3** but 4 orders of magnitude variation: from 0.001 (Erta Ale) to 10 (Montserrat) (Pyle and Mather, 2009)
- Relative ratios vary in time, with applications to volcano monitoring
- Cl is highly soluble, and generally the more volatile gases are exsolved first (CO₂ before SO₂ before HCl) (Aiuppa et al, 2009):
 - → High ratios are associated with the *concluding* stages of basaltic eruptions
 - → During periods of reduced magma supply
 - → HCl from silicic systems harder to interpret
- Deposition and plume chemistry adds to the complexity
 - Wet deposition of HCl can be very significant (uptake in clouds, dissolution in condensated water vapour when RH is large; see Aiuppa et al. 2007, Burton et al. 2001)
 - Dry deposition
 - Uptake by (volcanic) ice and ash (see next slide)
 - Heterogeneous (gas-aerosol) reactions (see next slide)

Stratospheric emissions and role

- HCl is the most important Cl reservoir species. In the stratosphere can be transformed to reactive forms, leading to the destruction of ozone.
- Presence of bromide in volcanic plumes leads to "explosion" of reactive halogens (BrO and OCIO) via heterogeneous reactions
- Documented stratospheric injections are modest, e.g.
 Augustine 1976: 0.08-0.18 Tg (Johnston, 1980); El Chicon 1982: 0.04 Tg (Mankin et al., 1983); Hekla 2001 (Rose, 2006); MLS ratios ~0.03, a factor 10 lower than what is measured in degassing/smaller tropospheric eruptions
- Direct stratospheric effect of HCl difficult to disentangle from the contribution of volcanic induced heterogeneous reactions that activate Cl reservoir species (ClONO2, HCl).
- Uptake and removal processes
 - Scavenging by liquid supercooled water unimportant (<1%, Textor et al, 2003)
 - Scavenging by ice particles important. Textor et al. (2003): removes 75% of all initial HCl within the hour.
 Leaves 25% that reaches the stratosphere but in majority incorporated in those particles.
 - Scavenging of HCl on volcanic ash may or may not important (Gutiérrez et al, 2016; Delmelle et al., 2018)
 - Large uncertainty on stratospheric injections!

Satellite measurements of gases in volcanic plumes

	Volatile species										
Sensor ^a	Н20	CO ₂	8	502	H ₂ S	HCI	BrO	OCIO	CH ₃ Cl	Timespan	Reference(s) ^b
TOMS*										1978-2005	1, 2
SBUV* (P)										1978-present	3, 4
HIRS*										1978-present	5
GOME										1995-2003	6, 7, 8
MODIS*										1999-present	9, 10
ASTER										1999-present	11, 12, 13
морітт										1999-present	14
SCIAMACHY (L)										2002-2012	8, 15, 16
MIPAS (L)										2002-2012	17
AIRS										2002-present	18, 19
ACE (L)										2003-present	20
SEVIRI										2004-present	21
ОМІ										2004-present	16, 22, 23,24
MLS* (L)										1991-2001; 2004-present	25, 26, 27, 28
TES (P)										2004-present	29
GOME-2*										2006-present	16, 30, 31
IASI*										2006-present	14, 32, 33
OMPS*										2011-present	34
VIIRS										2011-present	35
CriS										2011-present	36
АНІ										2015-present	37
GOSAT (P)										2009-present	38
OCO-2										2014-present	39

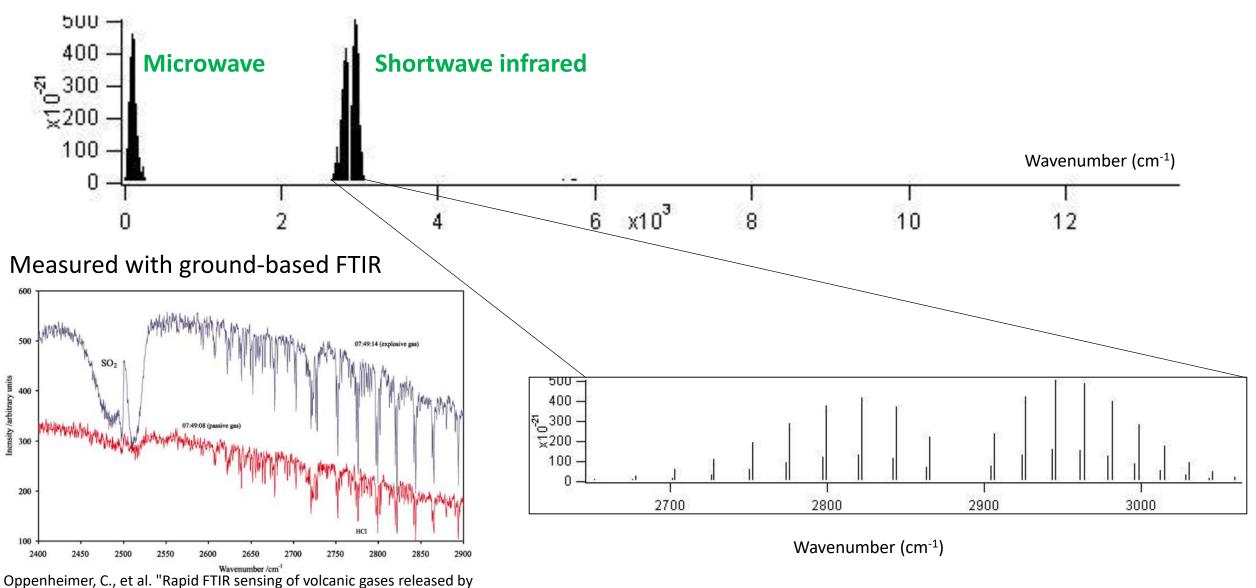
Table 7HCl and SO₂ mixing ratios measured by Aura/MLS in volcanic clouds.

Volcano	Eruption Date	HCl (ppbv)	SO ₂ (ppbv)	Pressure (hPa)	HCl/SO ₂
Manam	Jan 27, 2005	4-6	279	68-100	0.01
Anatahan	Apr 6, 2005	3.5	133	100	0.02
Soufriere Hills	May 20, 2006	3	200	68	0.01
Chaitén	May 6, 2008	1.6	28	147	0.03
Okmok	Jul 12, 2008	5	212	147	0.01 - 0.02
Kasatochi	Aug 7, 2008	5-6	392	68-215	0.01-0.014
Redoubt	Mar 26, 2009	4-5	175	100-215	0.02
Sarychev Peak	Jun 15, 2009	7-9	529	32-215	0.03
Merapi	Nov 5, 2010	6-7	172	100-215	0.03
Cordón Caulle ¹	Jun 4, 2011	2-3	77	147-215	0.03
Nabro	Jun 15, 2011	9	306	46-215	0.03
Paluweh	Feb 2, 2013	2.2	129	100-215	0.01
Kelut	Feb 14, 2014	7	398	32-147	0.01
Sangeang Api	May 31, 2014	2-3	53	146	0.03

Ratios a factor 10 lower than what is measured in-situ – in degassing/smaller tropospheric eruptions

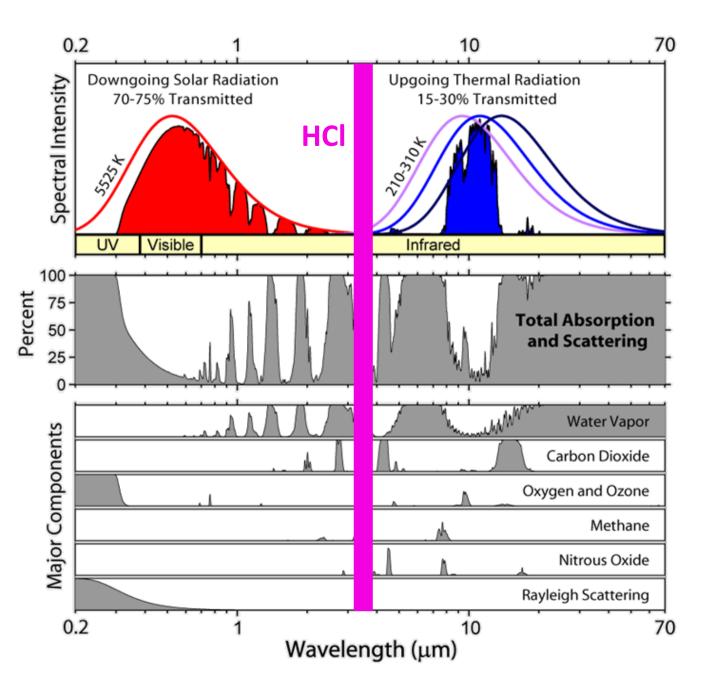
HCl only observed from Limb measurements (UTLS)

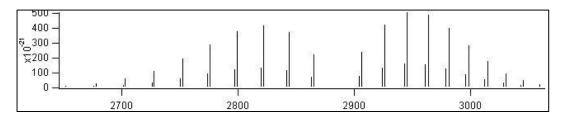
Hydrogen chloride spectrum



Strombolian explosions at Yasur volcano, Vanuatu." *Applied Physics B* 85.2-3 (2006): 453-460.

Location of the HCl SWIR band





http://vpl.astro.washington.edu/spectra/hcl.htm

- Its spectral band is located unfavourably in terms of source radiation:
 - Thermal emission too low to be useful
 - Solar reflected radiation weak -> measurement possible in daytime

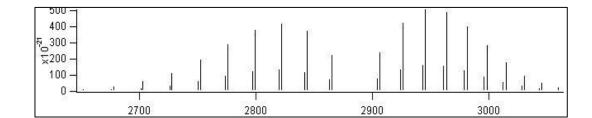
- Its spectral band is located favourable in terms of competing absorbers:
 - A few water and methane interferences

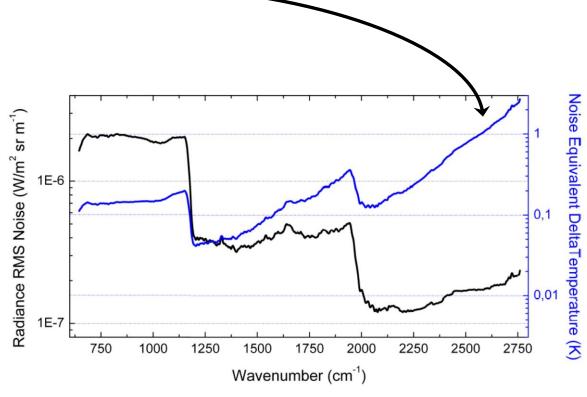
Satellite measurements of HCl using its SWIR band

Currently only IASI covers this band, but only partially (645-2760 cm⁻¹)

But retrieval will be challenging:

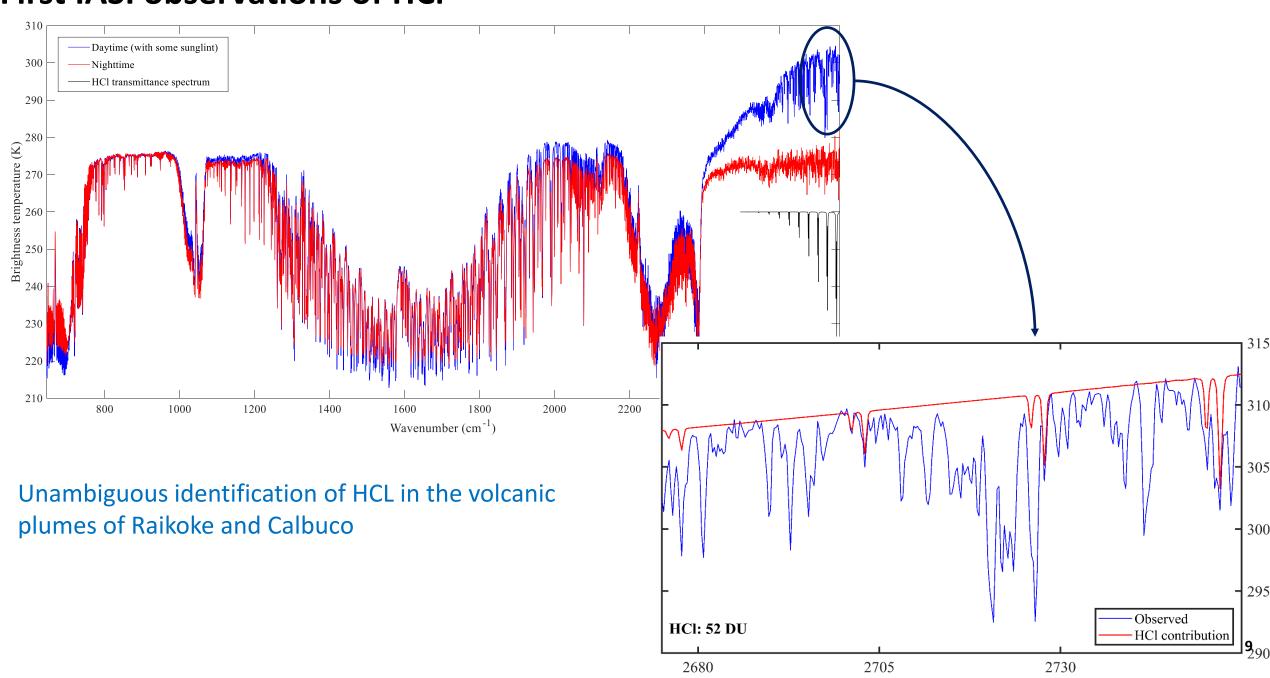
- weak background signal (daytime only)
- doesn't cover the strongest lines
- low signal to noise





Clerbaux, C. et al. Monitoring of atmospheric composition using the thermal infrared IASI/MetOp sounder, Atmos. Chem. Phys., 9, 6041–6054, 2009.

First IASI observations of HCl



Raikoke

Where: Kuril Islands

Type: (basaltic) arc volcano

Elevation: 551 m

Eruptions: VEI ≥4 eruptions in 765, 1778, 1924 and 2019



Source: wikipedia



Figure 100. Raikoke Volcano. Photograph by R. Bulgakov.

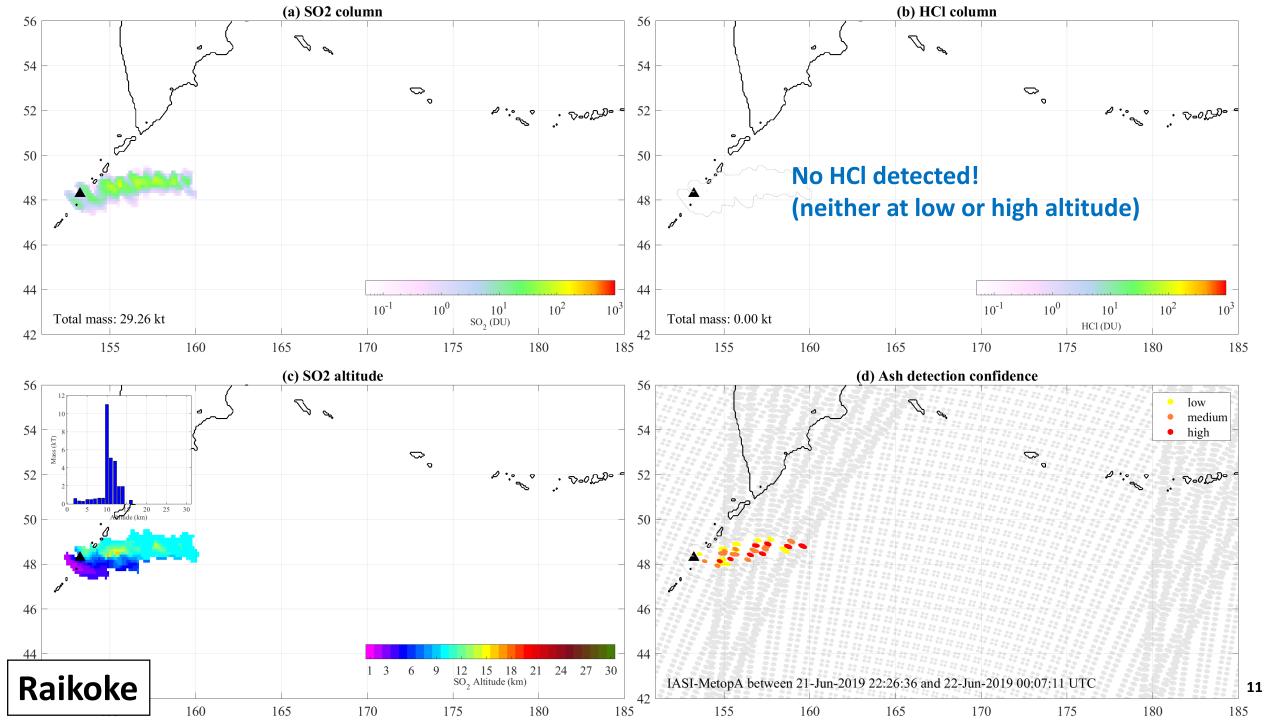
10.3133/sir20135213

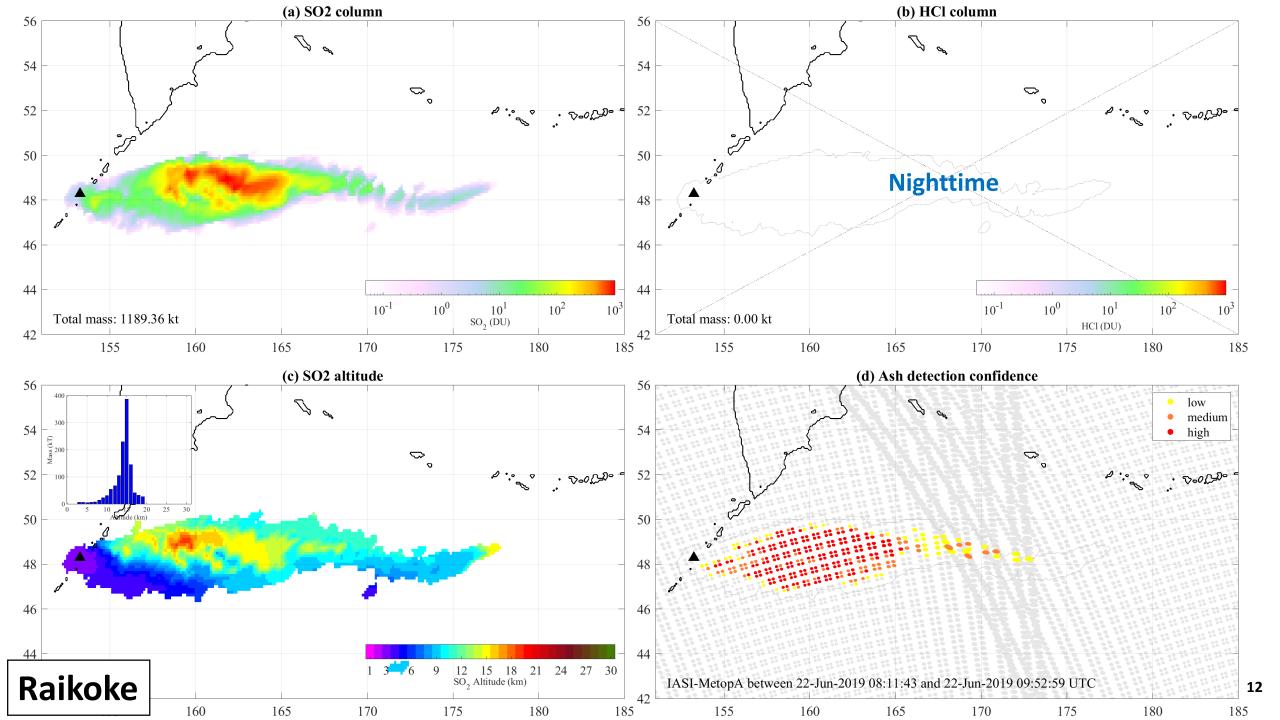
21 June 2019 eruption

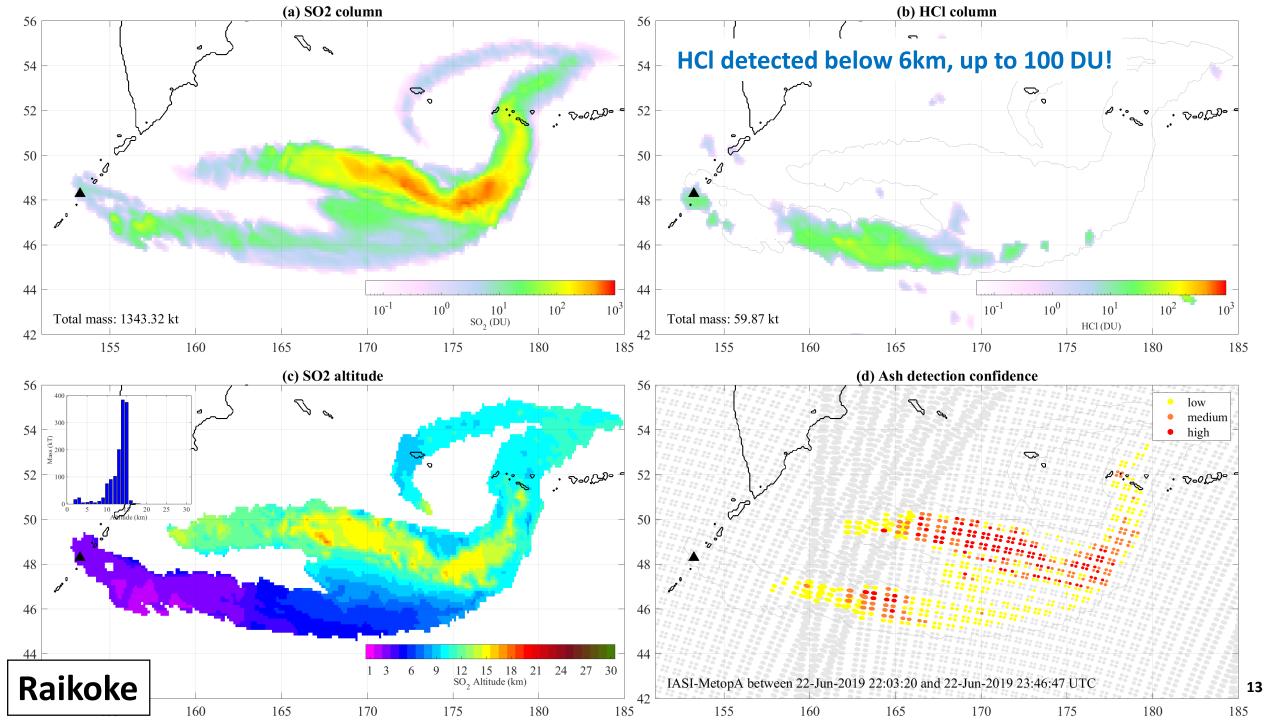
- Start of eruption around 1750 UTC (Himawari-8 +infrasound)
- Duration ~15h
- 1-2 Tg SO₂
- Injection altitudes >15 km



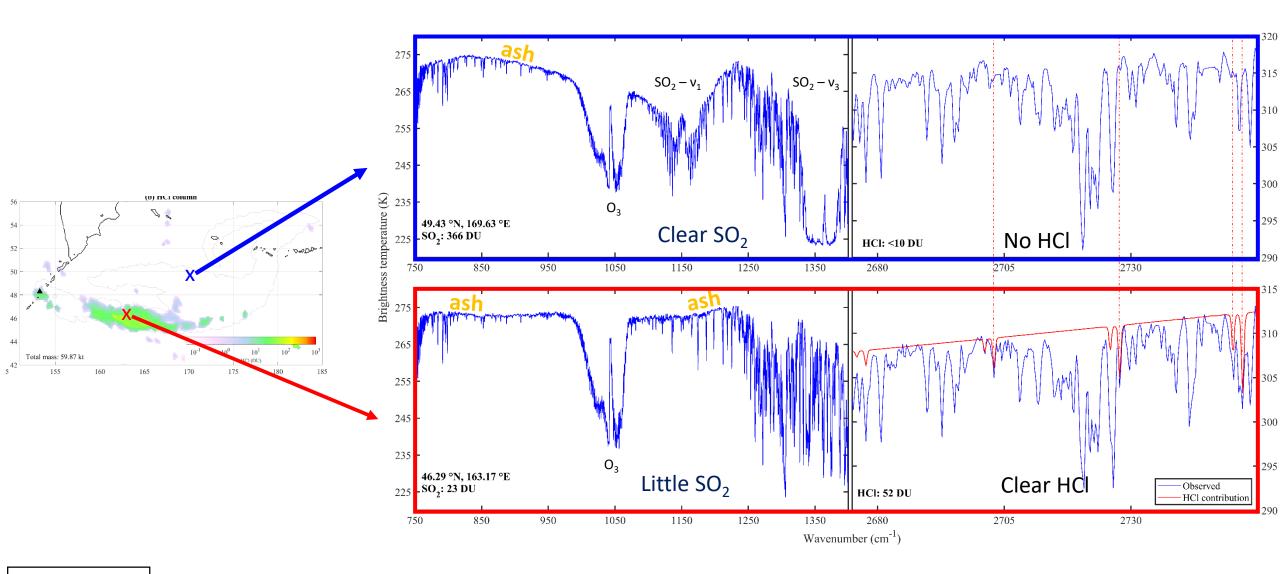
https://earthobservatory.nasa.gov/images/145226/raikoke-erupts

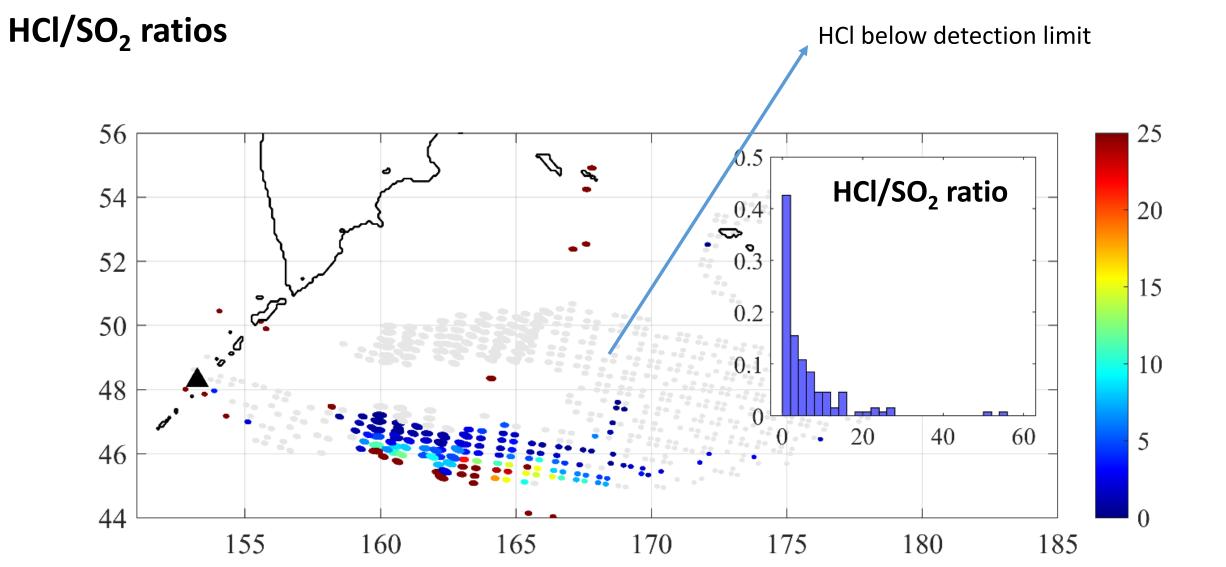






Two example spectra, in either part of the plume





Large variability in ratios, from <0.05 (estimate) to > 50

Calbuco

Where: southern Chile

Type: (basaltic) andesitic arc volcano

Elevation: 2,015 m

Eruptions: History of moderately explosive to sub-

plinian eruptions throughout the Holocene. 13

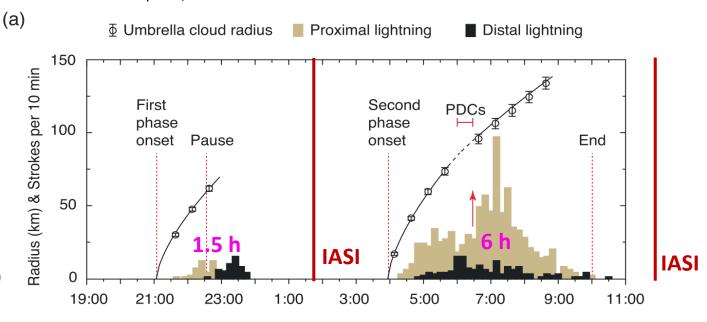
eruptions in 20th century, last one in 1972

22-23 April 2015 eruption

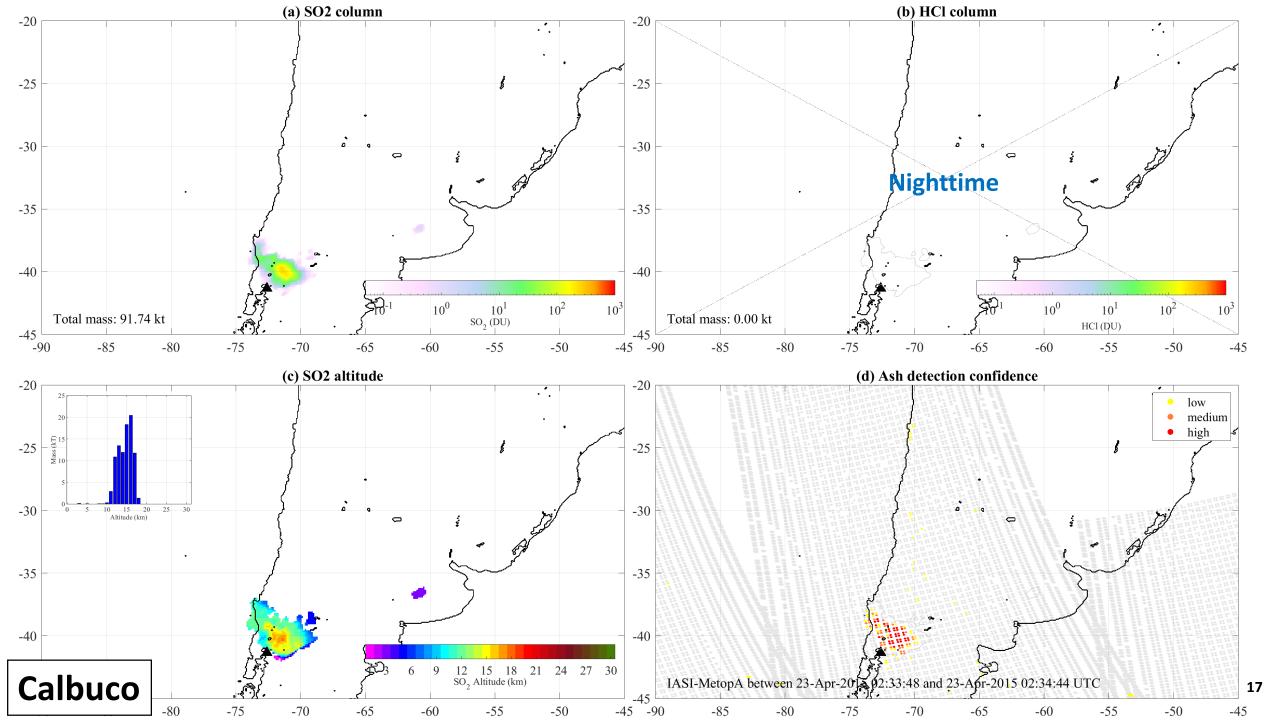
- <3h precursory seismic activity
- Triggered by continued crystallisation of a cooling magma, which led to second boiling and (over)pressurisation of the system, and rapid onset of the eruption (Arzilli et al 2019).
- Two eruption pulses (of 1.5 and 6 h duration)
- $300 400 \text{ kt SO}_2$
- 0.3 0.9 km³ erupted tephra (sub-plinian, VEI 4)
- Injection altitudes >15 km (twice)
- Caused measurable destruction of ozone (Solomon et al., 2015)

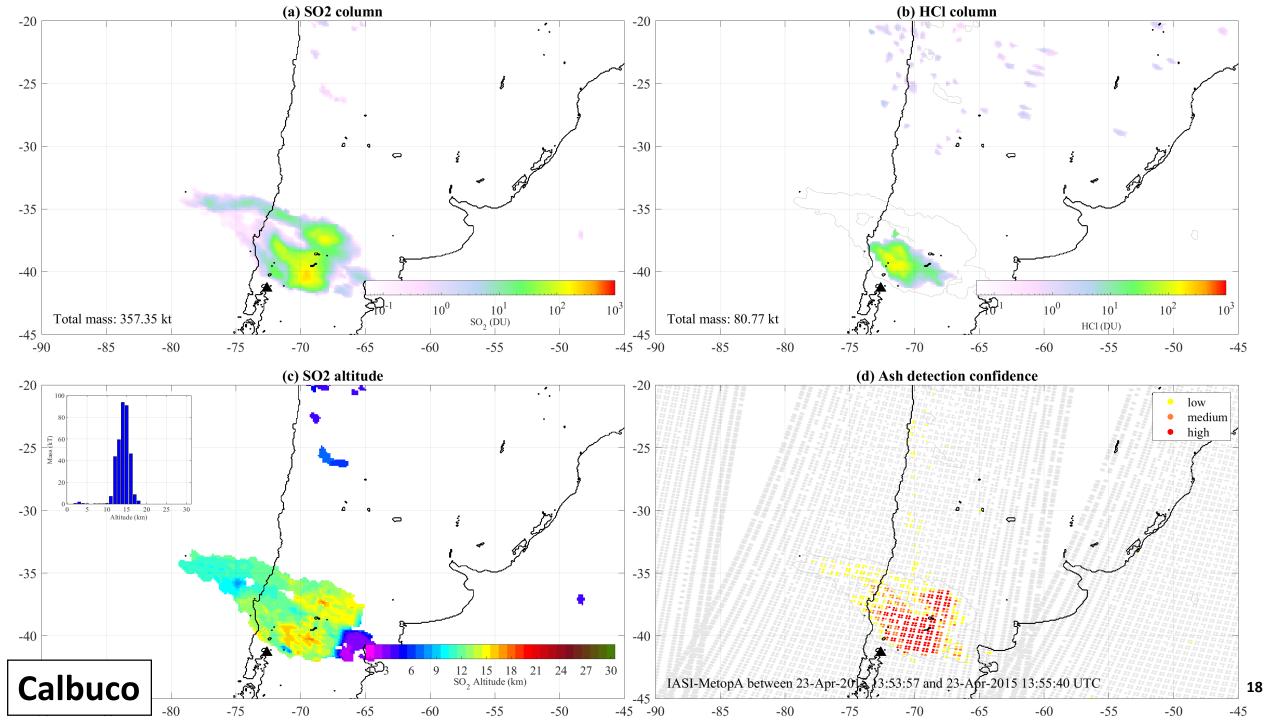


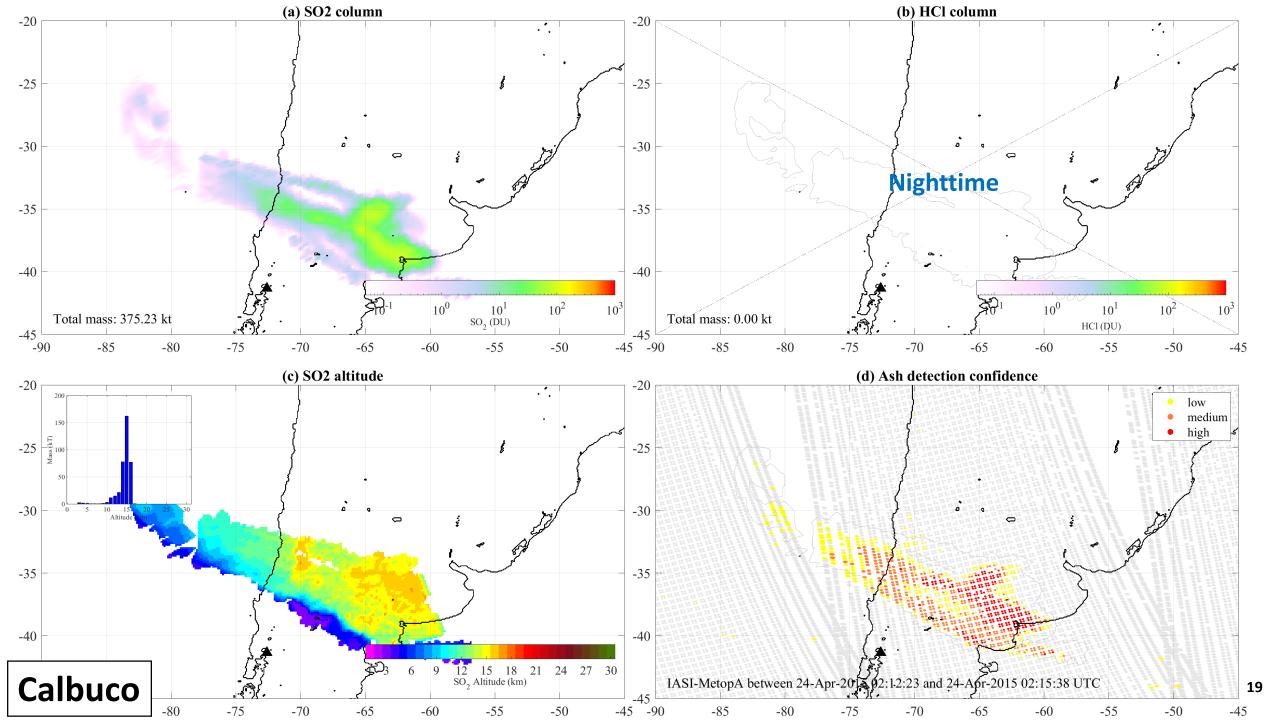
Wikipedia/Marcelo Utreras

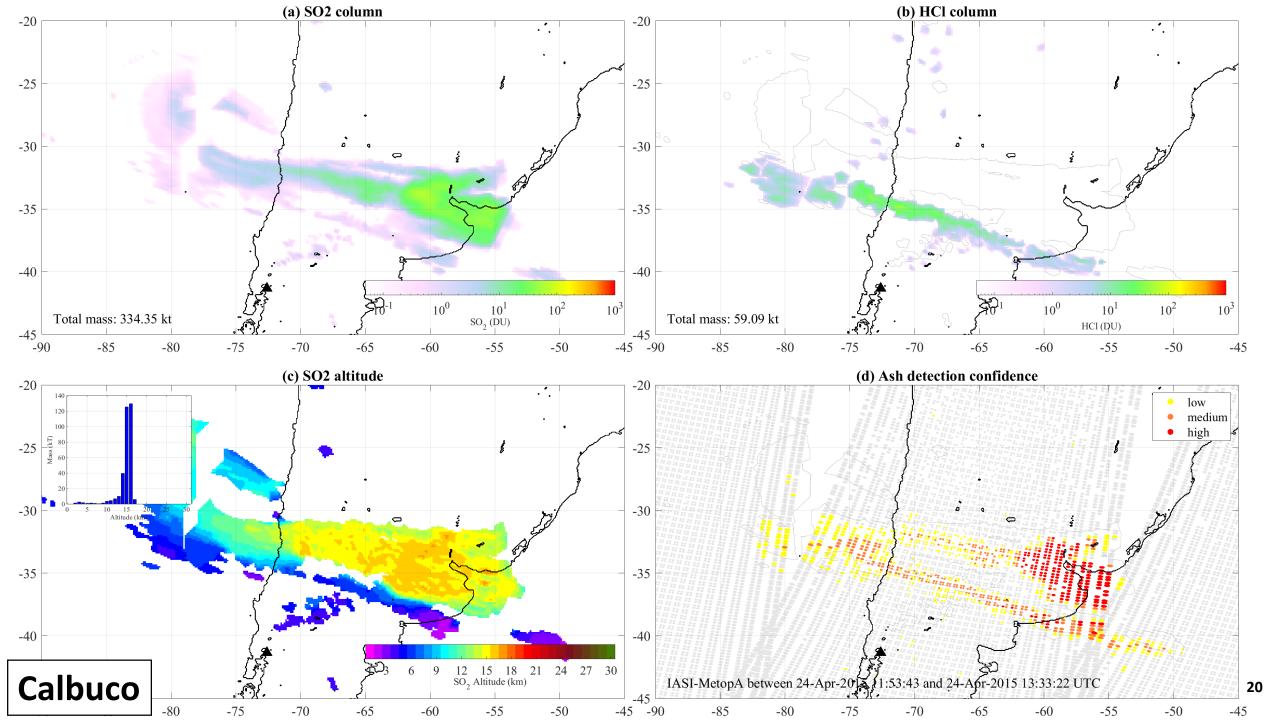


Van Eaton, Alexa R., et al. "Volcanic lightning and plume behavior reveal evolving hazards during the April 2015 eruption of Calbuco volcano, Chile." *Geophysical Research Letters* 43.7 (2016): 3563-3571.





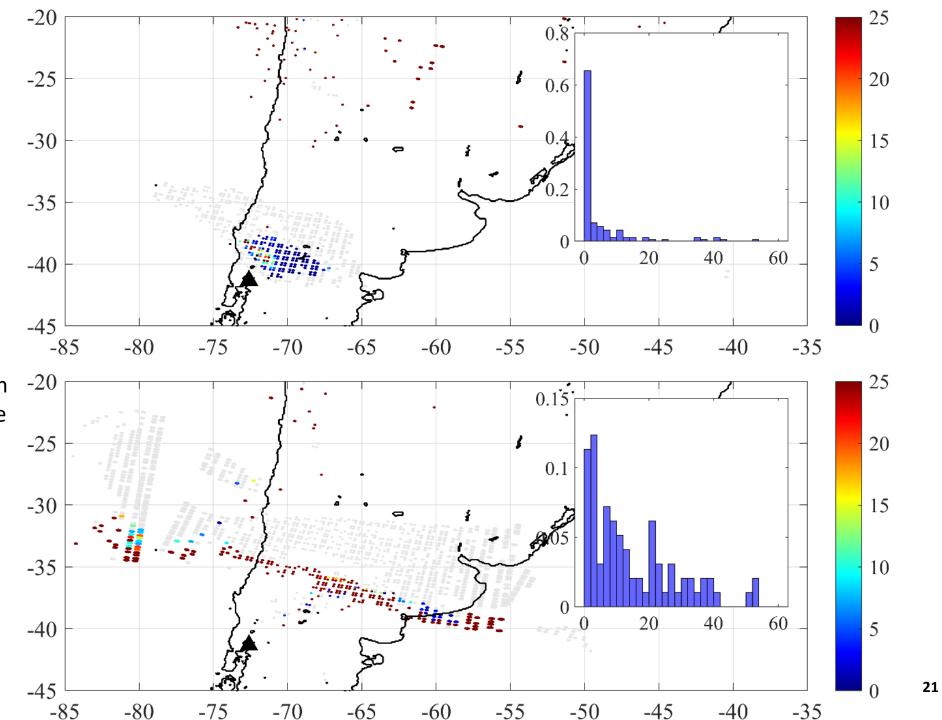




HCI/SO₂ ratios

In large part of the plume, no SO2 is detected!

Possible explanation: Gas that was scavenged (e.g., by ice or ice-ash mixtures) at higher altitudes in the eruption column fell out to lower altitudes where it was released upon sublimation. The high ratio would reflect the 'scavenging efficiency' which is higher for HCl than for SO₂.



Calbuco

Conclusions

- Large HCl plumes observed in both eruptions at low altitude near the final stages of the eruptions
- Some very high HCl/SO₂ ratios measured, 10 and above
- No HCl is observed in the high altitude parts, leading to a low upper bound on the (gaseous) HCl/SO_2 ratio (<0.05).
- Relative low stratospheric ratios as measured by MLS confirmed
- A combination of scavenging, plume chemistry, uptake by ice particles and variable emission ratios likely explain the observed variations.
- The large Calbuco HCl plume is likely the result of sublimation from ice fall