

The syn-rift tectono-stratigraphic record of rifted margins (Part I): Insights from the Alpine Tethys

Gianreto Manatschal, Pauline Chenin, Jean-françois F Ghienne, Charlotte

Ribes, Emmanuel Masini

▶ To cite this version:

Gianreto Manatschal, Pauline Chenin, Jean-françois F Ghienne, Charlotte Ribes, Emmanuel Masini. The syn-rift tectono-stratigraphic record of rifted margins (Part I): Insights from the Alpine Tethys. Basin Research, In press, 10.1111/bre.12627. insu-03473211

HAL Id: insu-03473211 https://insu.hal.science/insu-03473211

Submitted on 9 Dec 2021

HAL is a multi-disciplinary open access archive for the deposit and dissemination of scientific research documents, whether they are published or not. The documents may come from teaching and research institutions in France or abroad, or from public or private research centers. L'archive ouverte pluridisciplinaire **HAL**, est destinée au dépôt et à la diffusion de documents scientifiques de niveau recherche, publiés ou non, émanant des établissements d'enseignement et de recherche français ou étrangers, des laboratoires publics ou privés.

3 4 5

6

7

8

9

THE SYN-RIFT TECTONO-STRATIGRAPHIC RECORD OF RIFTED MARIGINS (PART 1): INSIGHTS FROM THE ALPINE TETHYS

G. Manatschal¹, P. Chenin¹, J.F. Ghienne¹, C. Ribes² and E. Masini³

- *1* Institut Terre et Environnement de Strasbourg, UMR 7063, Université de Strasbourg, CNRS, 5 rue Descartes, Strasbourg F-67084, France
- 2 Total, Pau, France
- *3* M&U SAS, Saint-Egreve, France
- 10

11 ABSTRACT

12 The tectono-stratigraphic evolution of rift systems is at present poorly understood, especially 13 the one preceding the onset of oceanic seafloor spreading. Improving our understanding of the 14 complex, polyphase tectonic evolution of the fossil Alpine Tethys, one of the best calibrated 15 magma-poor rift systems worldwide, offers great potential for the interpretation of the distal 16 part of global rifted margins, which notoriously lack data. In this paper, we propose a tectono-17 stratigraphic model for the former Alpine Tethys, whose remnants are exposed in the Alps of 18 Western Europe. We fist review the historical evolution of some concepts grounding present 19 knowledge on the Alpine- and global magma-poor rifted margins. Then we present a spatial 20 and temporal template for the Alpine Tethys rift system using a "building block (BB)" 21 approach. This new approach is powerful in that it can integrate high-resolution, structural, 22 stratigraphic, thermochronological and petrological observations from dismembered outcrops 23 into a margin-scale template compatible with the first-order seismic architecture defined at 24 present-day, magma-poor rifted margins. The detailed analysis of the syn-rift sequence of the 25 Alpine Tethys margins demonstrates that extension migrated and localized while evolving from the stretching to the necking phase. During hyperextension, rifting was asymmetric and 26 controlled by in-sequence detachment faulting. Then, the rift system evolved back into a more 27 28 symmetric, embryonic spreading system. With this contribution, we aim to allow readers 29 without knowledge of the Alps to access to this unique "archive" preserving some of the world's 30 best-exposed rift structures. Recognising these structures is critical to understand the origin of some new concepts used to explain present-day, deep-water rifted margins, and to interpret and 31 predict the tectono-stratigraphic evolution during advanced stages of rifting. 32

33

34 Highlights:

Our "building block" approach enables us to upscale local outcrop observations into a globalmargin template

37 The syn-rift sequence of the Alpine Tethys margins is among the best calibrated worldwide

38 The observed rift migration - localization has far-reaching consequences for the interpretation

- 39 of global rifted margins
- 40

42 INTRODUCTION

43 Why revisit the syn-rift sequence of the Alpine Tethys?

44 In the past two decades, our understanding of the architecture and evolution of rifted margins in general, and of the distal parts of magma-poor rifted margins in particular, have been greatly 45 enhanced (Péron-Pinvidic and Manatschal, 2019). Field studies in the Alpine Tethys have 46 played a key role in the development of new concepts. Indeed, there are few places where the 47 48 syn-rift sequence of a conjugate, magma-poor rifted margin is so well exposed, including the 49 most distal parts, and where rift-related structures have been examined in such detail. These 50 studies, closely linked to the progress in seismic imaging and modelling of rifted margins, have 51 enabled development and testing of many new concepts of rifted margin formation. They also 52 helped understanding the latest stages of the rifting process (i.e., the breakup phase), the related 53 tectono-stratigraphic evolution, as well as the resource potential in poorly calibrated distal 54 margins. The spatial and temporal characterization of rifted margins is a prerequisite to generate 55 better plate tectonic/geodynamic reconstructions, and to understand the formation of a plate 56 boundary, a first-order plate tectonic process that remains yet little understood.

- 57 This paper focuses on the rift-related stratigraphy and tectonic evolution of the Jurassic Alpine
- 58 Tethys rift system. Here we use the term "Alpine Tethys" to refer to the (proto-)oceanic 59 domain(s) and related conjugate rifted margins separating the European-Iberian and African-
- 60 Adriatic (micro)continents (Fig. 1a). We use the term rifting to refer to the process thinning the
- 61 crust from its initial thickness $(30 \pm 5 \text{ km})$ to less than 30 km. We present an historical overview
- 62 of the key observations and data that are at the origin of some recent concepts on rifted margin
- 63 formation based on more than one century of research in one of the world's best investigated
- 64 orogens. As this review can obviously not include all details and refer to all studies published
- 65 over more than a century, we focus on the more recent discoveries, in particular on the distal
- 66 parts of the Alpine Tethys margins.

67 Geological and paleo-geographical setting

From a broad-scale perspective, the Alpine Tethys formed contemporaneously with the subduction of the Paleo- and/or Neo-Tethys Ocean(s) to the east, and with the opening of the Central Atlantic to the west (Fig. 1b). Aside from the Alpine Tethys, other extensional basins such as the *Meliata-Vardar* and the *Pyrenean-Bay of Biscay* (Fig. 1a) formed between the Paleo- and/or Neo-Tethys and Atlantic domains, from the Late Triassic to Cretaceous (Handy et al., 2010). These (proto-) oceanic domains developed successively westwards, resulting in a

74 complex, so-called *multi-stage*, plate-kinematic framework that will be discussed later.

- 75 The Alpine Tethys evolution is part of a *Wilson Cycle* that may have been incomplete, in the 76 sense that neither seafloor spreading, nor subduction reached a steady-state evolution (Chenin
- et al., 2018a). It initiated at the end of the late- to post-orogenic collapse of the Variscan Orogen,
- 78 which led to peneplanation in Western Europe, as recorded in the widespread Late
- 79 Carboniferous to Permian depocenters. The stratigraphic development of these depocenters and
- their link to the Permian and Triassic volcanics and thick Triassic platforms observed in the

81 Adriatic and Brianconnais domains are ill constrained. At a super-regional scale, the Alpine Tethys rifting initiated in the Late Permo-Triassic in the Dinarides, Hellenides, Turkey, Iran 82 83 and Oman (e.g., Stampli, 1990; Robertson & Searle, 1990). In the Vardar in Greece, rifted margins and fringing MORB crust is dated following the Permo-Triassic rift phase (van 84 Hinsbergen et al., 2020). Rifting localized in the Alpine Tethys during the so-called necking 85 86 *phase* in the late Sinemurian/Pliensbachian $(185 \pm 5 \text{ Ma})$ (Mohn et al., 2010). This phase 87 corresponded to both major crustal thinning and the formation of a segmented rift system 88 comprising three basins, namely from southwest to northeast, the Ligurian, Piemonte and Valais 89 basins (Fig. 1a). These basins merged in a continuous, proto-oceanic domain, linking the 90 Central Atlantic with the Tethys realm (Baumgartner, 2013) during the subsequent phase of 91 mantle exhumation. Mantle exhumation initiated during the Callovian/Bathonian (165 ± 5 Ma) 92 (Ribes et al., 2019) and was associated with incipient magmatic activity. Whether the Alpine 93 Tethys eventually developed into a mature, steady-state spreading system remains debated. At 94 present, observations and data do not support the existence of a mature Penrose crust in the 95 Alpine Tethys domain, but that it existed cannot be excluded. The nature and width of the 96 Alpine Tethys oceanic or proto-oceanic domain have direct implications on a second debate 97 related to the nature of the subsequent Late Cretaceous to early Cenozoic Alpine subduction. 98 While McCarthy et al. (2020) suggested that the Alpine Tethys was closed via an Ampferer-99 type subduction (i.e., closure of narrow hyperextended rift basins with immature subduction zones and without formation of Arc magmatic activity), Handy et al. (2010) proposed a more 100 classical model involving subduction of a wider and mature oceanic domain. Whatever the 101 102 nature of the oceanic domain(s) and subduction in the Alps, the fact is that there is little evidence 103 for a mature oceanic domain and Pacific-type subduction. Indeed, most of the rocks exposed in 104 the Alps are derived from the former Tethyan margins (Fig. 1c).

105 At present, remnants of the Alpine Tethys margins are scattered along the Alpine belt, over an 106 area that extends from the Carpathians to the Apennines and further southwest in the Tell, Betics 107 and Rif regions of northern Africa. In this paper we focus on examples that are assigned to the 108 Adriatic margin and exposed in the Austroalpine and south Penninic nappes of southeastern 109 Switzerland and northern Italy; and on the other hand, on the former European margin exposed 110 in the Western and Central Alps of W-Switzerland, SE France and NW Italy (Figs. 1c and 1d). 111 The northeastern and southwestern terminations of the Alpine Tethys (Fig. 1a) are less well 112 understood due either to a more complex rift evolution or a stronger overprint by the later, 113 subduction-related, back-arc extension (Pannonian Basin, Gulf of Lyon and Tyrrhenian Sea; 114 Schettino and Turco, 2011). The link between the rift structures and the later Alpine 115 reactivation, as well as how remnants of the former rifted margin where emplaced and partly 116 preserved in the Alpine nappe stack is not directly addressed in this study, and we refer to the 117 studies by Mohn et al. (2011); Beltrando et al. (2014) and Epin et al. (2017) for further discussion. A review discussing the role of rift inheritance in building collisional orogens can 118 119 be found in Manatschal et al. (2021).

120

121 A major, so far unresolved problem in describing the Alpine Tethys is linked to the difficulty

122 in proposing robust paleogeographic and kinematic reconstructions. The main problem arises

123 from the kinematics of the Iberia plate (Vissers & Meijer, 2012; Barnett-Moore et al., 2016;

124 Nirrengarten et al., 2018) because different positions of the Iberia plate imply different widths

125 of the Alpine Tethys. First, whether the magnetic anomaly M0/J in the southern North Atlantic

126 represents an oceanic magnetic anomaly is debated. If it is not, it cannot be used for restorations. Second, most of the rifting west and north of Iberia occurred during the Cretaceous magnetic 127 superchron and is, therefore, not recorded in the magnetic tape recorder. More recent studies 128 129 (Nirrengarten et al., 2017; Szameitat et al., 2020) showed that the M0/J anomalies in the 130 southern North Atlantic did not form on "true" oceanic crust, and can therefore not be used for 131 kinematic restorations. As a consequence, older restorations for the Alpine Tethys relying on 132 the M0/J magnetic anomaly as an isochron (e.g., Handy et al., 2010; Vissers et al., 2012; Van Hinsbergen et al., 2014) must be taken with care. Here we use the interpretation of Decarlis et 133 134 al. (2018), who suggested a segmentation of the Alpine Tethys into two sub-basins (Ligurian 135 and a Piemonte), separated by a Jurassic transform system, like Handy et al. (2010) (Fig. 1a). Based on this assumption, the Grischun transect discussed in this paper (B''-B''' section in 136 Figs. 1a and 1c) was part of the Piemonte segment of the Alpine Tethys and was conjugate to 137 138 the southeast European margin currently exposed in Sardinia and Calabria (Costamagna, 2016). 139 Although this hypothesis needs to be further confirmed, we note that it is consistent with 140 reconstructions by Angrand et al. (2020) and Le Breton et al. (2020).

141 Historical overview

142 As pointed out by Sengör (2014), the Alps of Western Europe are likely the place where most 143 new concepts on the formation of rift and oceanic domains and their emplacement in orogens have been developed (Fig. 2). Major steps in the evolution of the Alpine Tethys and the 144 145 characterisation of paleogeographic domains were the pioneering works of Suess (1883; Fig. 2a), Steinmann (1905; Fig. 2b) and Argand (1916; Fig. 2c). Concerning the compressional 146 147 reactivation, Bertrand (1884) and Haug (1892) were among the first to demonstrate the evidence 148 of "nappes" in the Alps. Haug (1892) associated the emplacement of the nappes with the deposition of the Oligocene Flysch deposits. Termier (1899) then demonstrated that the Alps 149 150 were formed by a stack of different "nappes". Haug (1909) and then Argand (1916) defined a 151 succession of pre-nappe geosynclines and geanticlines in the Alps, which were the precursors 152 of what we now refer to as rift basins and rifted margins. Haug (1909) also described the occurrence of breccias on the flank of the geanticlines, which he interpreted to result from 153 154 submarine slumps that were interbedded with deeper marine sediments of the two neighbouring 155 geosynclines.

156 The start of a more modern view of rifted margins was initiated in the 1960's with the studies of Elter and Lemoine (Figs. 2d and 2e). Lemoine (1961, 1967) reconsidered the ideas proposed 157 by Haug (1909), and showed that the structure and related stratigraphy observed in the Alps 158 159 resulted from Jurassic and Cretaceous extension. In the same period, Bernoulli (1964) mapped 160 the first fault-bounded rift basin in the southern Alps (the Generoso Basin). Field observations 161 from the Alpine Tethys were compared with the first DSDP drilling results in the Central 162 Atlantic, other present-day rift basins, and seismic images of the Bay of Biscay (Montadert et 163 al., 1979; Weissert & Bernoulli, 1985). With the advent and success of Plate Tectonics, it was 164 generally accepted in the early 1980's that the Alpine Tethys was floored by "Penrose-type" 165 oceanic crust and was flanked on both margins by latest Triassic to Late Sinemurian, fault-166 bounded rift basins (Lemoine et al., 1987; Eberli, 1988, Bertotti et al., 1993). As a consequence, 167 stratigraphic contacts between mantle and sediments or between mid-crustal rocks and 168 sediments, nicely described as "pre-Alpine" prior to Plate Tectonics (e.g., Steinmann, 1905;

- 169 Decandia & Elter, 1969; Dietrich, 1970; Trümpy, 1975), were reinterpreted as being Alpine
- (Hsü & Briegel, 1991). The fact that the ophiolites looked peculiar and did not fit into the classic
 three-layered, Penrose-type oceanic crust led the community to assume that they were heavily
- 172 overprinted, destroyed or subducted during Alpine convergence.
- 173

174 It was only in the late 80's and early 90's, when serpentinized mantle rocks were drilled 175 offshore Iberia (Boillot et al., 1987), and detachment systems were described in the Southwestern United States (Wernicke, 1985), that geologists started to reconsider previously 176 177 reported field observations of exhumed mantle (Decandia & Elter, 1969, 1972; Florineth & Froitzheim, 1994; Lagabrielle, 1994) and detachment faults (Froitzheim & Eberli, 1990; 178 179 Froitzheim & Manatschal, 1996). These concepts were reintroduced in the interpretations of 180 the Alpine Tethys (Lemoine et al., 1987; Froitzheim & Eberli, 1990; Lagabrielle & Cannat, 1990) and applied to present-day "magma-poor" rifted margins (Whitmarsh et al., 2001). 181

182

183 The significant progress in understanding rifted margins accomplished during the last decades 184 (e.g., 1990-2020) is intimately linked to the development of new, high-resolution seismic imaging methods and numerical modelling (Péron-Pinvidic and Manatschal, 2019). However, 185 186 access to and comparison with field analogues (Whitmarsh et al., 2001; Lavier & Manatschal, 187 2006) were fundamental in establishing new concepts for rifted margins. Seismic imaging of 188 entire rifted margins and attempts to model the way they form provided a first-order 189 understanding of rift evolution. However, without drillhole data from deep-water rifted 190 margins, which enabled us to compare the nature of contacts (unconformities or faults) as well 191 as document ages and depositional settings of sediments, it would not have been possible to 192 identify the processes occurring during the final stage of rifting, immediately prior to 193 lithospheric breakup and seafloor spreading. Conversely, it would not have been feasible to 194 establish new concepts on the tectono-stratigraphic understanding of rifting based on the 195 fragmented observations derived from the Alps only. Thus, it was historically (and it is still) 196 the combination of onshore and offshore geological studies that enabled development and 197 constraints to be placed on new concepts for the processes occurring at higher ß-factors when 198 extending the crust and/or lithosphere.

199 FROM DISPERSED OUTCROPS TO THE ARCHITECTURE OF THE 200 ALPINE TETHYS

The Alpine Tethys margins have been partly accreted and subducted during the multi-stage Cretaceous and Tertiary Alpine compressional events. Thus, when referring to Tethyan margins in the Alps, we actually mean "remnants" of the former margins, now embedded in the Alpine nappe stack. Restoring the former margins of the Alpine Tethys relies on the one hand on the recognition of its remnants, and on the other on our ability to relocate them within the pre-Alpine rift template. Such a reconstruction is neither easy, nor is there a unique solution.

In the following section, we explain how to build a template for the Alpine Tethys margins. In particular, we describe: (1) the concept of "building blocks" (BB); (2) how to locate the BB in the spatial Alpine Tethys margin framework; and (3) how reliable the proposed template is and what data are missing to improve and better constrain the understanding of the Alpine Tethys tectono-stratigraphic evolution. A major aim of this paper is to integrate the concepts and their derived terminologies used to describe the Alpine Tethys margins into a coherent language accessible to readers from different geological backgrounds, including those who are not familiar with Alpine geology. In order not to overwhelm the reader with local details, names of facies, structures or nappes that sometimes change across national or language borders, we mention them as sparingly as possible and refer to the original papers where the reader can find

217 further details and explanations.

218 Datasets and building blocks

219 To restore the Alpine Tethys rifted margins, we define so-called "building blocks" (BB) (Fig. 3 and Tab. 1). BBs are ideally kilometre-scale outcrops, where primary rift relationships 220 221 between basement rocks, fault structures and syn-rift stratigraphic levels are preserved. BBs 222 provide therefore information about the: (1) nature of the basement (continental crust, exhumed 223 mantle or fully magmatic crust); (2) depositional environments and stratigraphic thickness, and 224 hence indications on accommodation, which can be used as a proxy for first-order crustal 225 thickness by applying isostatic principles (e.g., Tugend et al., 2014); and (3) geometry and age 226 of rift structures. In the Alps, seven types of BBs can be described. In the following, we refer 227 to them as BB1, BB2, ... BB7, and exemplify each one with one or several type-localities (Figs. 228 3a, 3d and 3e and Tab. 1).

229 BB1 (Fig. 3a and Tab. 1) displays classical tilted blocks and half graben bounded by high-angle, 230 normal faults. Normal faults affect a 30 ± 5 km thick crust, including possible pre-rift 231 sedimentary layers. The syn-tectonic deposits thicken and diverge towards the bounding faults, 232 and the corresponding depocenter can be several tens of kilometres in width and several 233 kilometres in depth (see dark blue layer in BB1; Fig. 3a). Crustal extension is typically low (ß 234 < 1.5), and the total accommodation is minor, as indicated by the facies of the syn- and post-235 rift sediments, in line with a bathymetry remaining shallow to moderately deep (< 500 m). The type locality of BB1 is the Il Motto block in the Upper Austroalpine unit exposed near Livigno 236 237 in northern Italy (Eberli, 1988) (Figs. 4d and 4e). Other examples are the Generoso Basin in the 238 Southern Alps (Bernoulli, 1964) and the Bourg d'Oisans basins in the Western Alps (Lemoine 239 et al., 1986). BB1 is the most classical building block of rifted margins and failed rifts. It has 240 been extensively recognized and described from both intracontinental rifts and proximal rifted 241 margins since the 1960's. (e.g., Gawthorpe & Leeder, 2000; Gupta et al., 1998).

242 BB2 (Fig. 3a and Tab. 1) shows crustal-scale shear zones typically juxtaposing upper and lower crustal levels via the attenuation of ductile crustal layers, responsible for major crustal 243 244 thinning/necking. An example of BB2 is the Eita shear zone and Grosina detachment fault, exposed in the Middle Austroalpine Grosina/Campo Nappe at the Swiss-Italian border (Mohn 245 246 et al., 2012; 2014) (Figs. 3d et 3e). The link between basement structures and the stratigraphic 247 record is, however, not well constrained in this area. More recent studies in the Mont Blanc 248 Massif (Western Alps; Ribes et al., 2020a) and in the Cusio-Biellese Zone (Southern Alps; 249 Beltrando et al., 2015; Decarlis et al., 2018) both considered as examples of BB2 ((Figs. 3d et 250 3e), enabled to investigate the surface expression and its link to the sedimentary evolution 251 during lithospheric/crustal necking. Both sites display evidence for mid-crustal basement 252 exhumation linked to detachment faults, erosion and deposition of basement-derived material 253 in shallow marine silicilastic sequences. The isostatic evolution recorded in the BB2 is complex and suggests uplift, followed by rapid subsidence and sediment aggradation. The total accommodation and tectono-sedimentary evolution related to BB2 are yet little investigated and will be discussed in the accompanying paper (Chenin et al. same volume).

257 BB3 (Fig. 3a and Tab. 1) displays a major unconformity, also referred to as "the Brianconnais 258 unconformity". This prominent syn-rift unconformity covers the tilted and eroded Triassic and 259 lower Jurassic platform carbonates and is draped by upper Middle to Upper Jurassic pelagic carbonates. It is recognized throughout the Western and Central Alps in the so-called 260 261 Briançonnais nappes (Lory 1860; 1866; Kilian, 1891; Haug, 1909; Debelmas, 1955; and 262 Lemoine, 1961) and represents a major characteristic of the former distal European margin. 263 Crustal thickness of this block is difficult to determine, but by comparison with present 264 analogues, we reckon it to be 20 ± 5 km. BB3 is typically affected by high-angle faults with 265 minor offset. The type locality of BB3 is the Fond Froid - Lac de l'Ascension area in the 266 Briançonnais nappes (Figs. 4d and e), near the city of Briançon (southeastern France; Claudel 267 and Dumont, 1999).

- 268 BB4 (Fig. 3a and Tab. 1) comprises successive, in-sequence long-offset extensional detachment
- 269 faults responsible for exhumation of mainly upper crustal levels at the seafloor (for details see
- 270 Epin and Manatschal, 2018). The exhumed basement is locally overlain by allochthonous
- 271 fragments of upper crust and pre-rift and early syn-rift sediments. These structures are covered
- by syn-tectonic and post-tectonic deep-water sediments (for details see BB4 in Fig. 3a). The
- 273 type-locality of BB4 is the Err-detachment system exposed in the Lower Austroalpine Err
- 274 Nappe north of the Julier Pass (Figs. 4d and e) (e.g., Froitzheim & Eberli, 1990; Manatschal &
- Nievergelt, 1997; Masini et al., 2012; Epin & Manatschal, 2018). Another nearby example is
 - the Bernina detachment system (Mohn et al., 2012) (Figs. 4d and e).

277 BB5 (Fig. 3a and Tab. 1) is the least known block and, in contrast to the others, it is not 278 preserved in one single outcrop. A good description of the tectono-sedimentary relationships is 279 given in Ribes et al. (2019b). The main characteristic of BB5 is the occurrence of major breccia 280 bodies of Jurassic and/or Upper Cretaceous age that occur preferentially along the boundary 281 between the Brianconnais and the Piemonte units, or in units that are interpreted to derive from 282 the Valais basin (Fig. 4a). These breccias, first described by Haug (1909) and later by Lemoine 283 (1961; 1967), were interpreted as related to one or more submarine slopes that resulted from 284 either large faults or flexure. Ribes et al. (2019b) subsequently linked these breccias to 285 submarine mega-fault scarps that are more favourably formed along an upper plate setting 286 (Masini et al., 2013; Haupert et al., 2016; Ribes et al. 2019b). Type localities of BB5 are the Breccia Nappe in the Préalpes (Chessex, 1959; Badoux, 1962; Hendry, 1972; Weidman, 1972; 287 288 Escher et al., 1993; Steffen et al., 1993) (Figs. 4d and e). Other examples are the Monte Galero 289 breccia system (Decarlis et al., 2015) and the Falknis breccia (Ribes et al, 2020b).

290 BB6 (Fig. 3a and Tab. 1) displays tectonically exhumed serpentinized mantle capped by 291 extensional detachment faults and ophicalcites, which are then overlain by deep-water, typically 292 silica-rich sediments. The nature of the mantle is subcontinental (Mantle-type 1 of Picazo et al., 293 2016). The type locality is the Tasna ocean-continent transition (OCT) exposed north of Scuol 294 in the Lower Engadin valley (Florineth & Froitzheim, 1994; Manatschal et al., 2006; Ribes et 295 al. 2020b) (Figs. 4d and e). Other examples are the Upper Platta unit (Epin & Manatschal, 296 2018), Northern Lanzo (Kaczmarek & Müntener, 2008) or the External Ligurides (Marroni et 297 al., 2002).

298 BB7 (Fig. 3a and Tab. 1) shows magmatic additions that form simultaneous to mantle 299 exhumation along high- and low-angle faults (for detailed descriptions see Manatschal et al., 300 2011; Epin et al., 2019; Coltat et al., 2020). The exhumed, subcontinental mantle mantle is 301 infiltrated, i.e., reacted with rift-related magma, but did not melt and is not genetically linked with the overlying basalts (Mantle-type 2 of Picazo et al., 2016). The OCT-basalts are related 302 303 to incipient magma production (Amann et al., 2020). The first sediments overlying this domain 304 are either tectono-sedimentary breccias reworking exhumed mantle, or radiolarian cherts (Ribes 305 et al., 2019a). The type-locality is the Lower Platta Unit exposed in the Surses valley in 306 Grischun (Demurs et al., 2001) (Figs. 4d and e). Other examples are the Chenaillet Ophiolite 307 (Manatschal et al., 2011) (Figs. 4d and e), Southern Lanzo (Müntener & Piccardo, 2003) or the 308 Internal Ligurides (Tribuzio et al., 2004).

309 Not all observations derived from field studies in the Alps are considered in terms of BBs, and

310 yet they are important for the restoration of the former Alpine Tethys rifted margins. Examples 311 include the discovery of a fossil Moho in the Malenco unit (Hermann et al., 1997), and lower

312 crustal granulites linked to the intrusion of Permian gabbros in the Ivrea zone (Quick et al.,

313 1992; Barboza et al., 1999) and in the Sondalo region (Petri et al., 2016). These exposures

allowed us to understand the pre-rift crustal structure and inheritance as well as to better

315 understand the pre-rift lithospheric conditions, to determine the basins exhumation history, and

316 to assess the Pressure-Temperature-time (PTt) evolution of the basement rocks during rifting.

317 Building a spatial template for Alpine Tethys rifted margins

318 There are two ways to reconstruct a spatial template of the former Alpine Tethys margins. The 319 first one is to restore the Alpine nappe stack back to its initial pre-orogenic state. This approach 320 was first used by Argand (1916) (Fig. 2c), who was one of the first to consider a mobilistic view 321 and to describe a succession of adjacent paleogeographic domains each one with a characteristic 322 stratal record. More recently, Beltrando et al. (2014) and Epin et al. (2017) defined diagnostic 323 criteria to recognize remnants of the former rifted margins in the Alpine orogen and discussed 324 how they can be restored back to the pre-orogenic stage. However, these authors did not yet develop the BB approach proposed here. A second way to restore fossil rifted margins is to 325 326 define a margin template based on isostatic considerations linked to geological observations 327 (nature of basement, top-basement, sediments as well as depositional environments and 328 sedimentary thickness; for a discussion of the approach see Tugend et al., 2014). This approach 329 resulted in the definition of rift domains. Linking this approach with the average width of 330 "modern" rift domains observed at present-day rifted margins (Chenin et al., 2017), and 331 assuming that the processes generating the margins are roughly similar, allows us to place all 332 the BBs of the Alpine Tethys conceptually along a modern margin template (red line profiles 333 in Fig. 3a). The BB approach presented in this study enables us to add to the definitions of 334 domains the key geological information that can be expected in each of the domains. By 335 combining all these approaches we can use the observations made in the Alps to establish a more generic description of rifted margins and their evolution, a concept that will be used and 336 337 tested in the accompanying paper (part 2) of Chenin et al., in volume).

BB1, the "tilted blocks", have been imaged since the 1970's in the proximal margin (Montadert et al., 1979). Until the late 1980's, the entire margin was assumed to be formed by such structures. Only with the discovery of exhumed mantle along the Iberia margin (Boillot et al., 341 1987) made it clear that BB1 cannot explain the whole crustal structure of a magma-poor rifted342 margin.

Lemoine et al. (1987) was the first to propose the existence of extensional detachment faults in the Alps, but it was Froitzheim & Eberli (1990) who provided first field evidence for the occurrence of such structures that characterize BB4. From the 1990's onwards, the structures related to the former Adriatic margin in the Grischun transect (Figs. 1a and 3b) have been decrypted. Eberli (1988) and Froitzheim & Eberli (1990) demonstrated that the proximal and distal margins were controlled by different fault systems, namely pre-Sinemurian high-angle faults in the proximal margin and post-Sinemurian detachment faults in the distal margin.

- 350 Lemoine et al. (1987) and Froitzheim & Manatschal (1996) proposed that the Alpine Tethys
- 351 margins had to be asymmetric based on the mapping of extensional detachment faults. Although
- 352 Decandia and Elter (1969) had already mentioned the existence of exhumed mantle, Florineth
- and Froitzheim (1994) and Manatschal and Nievergelt (1997) presented field evidence for
- 354 extensional detachment faults related to mantle exhumation in the Tasna and Platta nappes,
- 355 which led to the definition of BB6 and BB7. Many studies had investigated the petrology of
- 356 magmatic and mantle rocks (Piccardo et al., 1990; Rampone et al., 1995, 1997; Müntener et al.,
- 357 2004), however the tectonic link between mantle exhumation along detachment faults and syn-
- 358 magmatic activity was only evidenced by Desmurs et al. (2001) and Epin et al. (2019) for the
- Lower Platta unit (BB7), and by Manatschal and Müntener (2009) and Manatschal et al. (2011)
- 360 for the Chenaillet Ophiolite.
- 361 While the existence of exhumed mantle and related structures have been described and generally accepted in the 1990's and early 2000's, the mechanisms of crustal thinning were, at 362 363 that stage, still poorly understood. The first models suggested that crustal thinning was 364 controlled by simple shear (Wernicke, 1985) and detachment systems (e.g., Lemoine et al., 1987; Froitzheim & Manatschal, 1996). It was only Mohn et al. (2012) who identified evidence 365 366 for the necking process (BB2 fingerprints) based on field observations. Ribes et al. (2020) then 367 described the tectono-sedimentary evolution of this block, highlighting how and when the crust 368 underwent major crustal thinning.
- 369 Understanding and linking crustal thinning (BB2), mantle exhumation (BB6), and uplift and 370 subsidence of the future distal margin (BB3) during the evolution of the Alpine Tethys rifting
- became possible thanks to the use of numerical modelling (Chenin et al., 2019, 2020). Finally,
- to link massive breccia-bodies with rift models and define corresponding BB5, a detailed
- tectono-stratigraphic investigation of the distal European margin was necessary (Ribes et al.,
 2019b). Thus, it took more than 50 years to find and define the BBs, the combination of which
- 375 led to restore the first-order architecture of the Alpine Tethys margins.

376 Eventually, geologists identified and described BB's all over the Alps; however, it was only in 377 the Grischun transect (Figs. 1a and 3b) that the relative spatial template of the different blocks could be directly restored by kinematic restoration of the Alpine nappe stack (Epin et al., 2017). 378 379 This exceptional preservation is due to the fact that all of the Adriatic margin remained in the 380 upper plate of the Alpine subduction and that it was most-likely located against a major pre-381 Alpine transform system (the paleo-Insubric line of the peri-Adriatic system; Fig. 4a) 382 (Manatschal & Nievergelt, 1997; Mohn et al., 2011; Epin et al. 2017). Indeed, in the Grischun 383 transect, five out of seven of the BBs have been identified in the nappe stack, each one in a 384 different nappe (Figs. 4d and e). The restoration of the nappe stack back to the pre-Alpine stage 385 (for details see Epin et al., 2017) enabled us to put the building blocks back to their relative positions, with BB1 in the Ortler Nappe belonging to the proximal margin, BB2 in the Grosina-386 387 Campo Nappe belonging to the necking zone, BB4 in the Err-Bernina Nappes belonging to the 388 hyperextended domain, and BB6 in the Upper Platta Unit and BB7 in the Lower Platta Unit 389 belonging respectively to the inner and outer part of the exhumed mantle domain (Fig. 3b). The 390 restoration of this nappe stack enabled us to assess the spatial distribution of these BBs across 391 the margin, but not to establish the detailed continuity and dimensions of the margin along 392 strike.

393 Concerning the European margin of the Alpine Tethys (Figs. 4d and e), BB1 occurs in the 394 proximal margin exposed in the Western Alps (Bourg d'Oisans). BB3, BB5 and BB6 in the 395 distal margin units exposed within the Penninic Nappes, and BB7 in the Chenaillet Ophiolite. 396 Remnants of BB5, the least understood BB, are preserved all along the Central and Western 397 Alps at the distal position of the Briançonnais domain and include the Falknis Breccia, the 398 Breccia Nappe, and the Monte Gallero Breccia (Decarlis et al., 2015; Ribes et al., 2019b). A 399 comprehensive restoration like that proposed for the Grischun transect is, however, not possible 400 for the European margin. The reason is that this margin has been more heavily affected by multi-stage Alpine deformation. Indeed, most of the former distal parts of the European margin 401 were either subducted or destroyed during the Alpine collision. Moreover, the change in 402 403 kinematics from N-S to E-W-directed convergence renders the restoration of the nappe stack in

404 the Western Alps difficult (Rosenbaum et al., 2002).

405 From 2D sections to a map view of the Alpine Tethys margins

In order to reconstruct the three-dimensional architecture of the Alpine Tethys rift system, the lateral continuity of the margins must be integrated. This requires us to first determine the extent of distinct rift domains along dip (proximal, necking, hyperextended and exhumed mantle/proto-oceanic domains (Fig. 3a)), and then to correlate and map them along strike. If we assume that the width/scales of the Alpine margins are comparable to those of present-day rifted margin domains (Chenin et al., 2017), we can also hypothesize paleogeographical maps and sections of the former margins, and locate the BBs in such sections/maps in future studies.

413 A next step is to determine whether or not the rift system was segmented, and if so, to locate 414 the position of the main transfer zones. BB3 and BB5, which are characteristic of an upper plate 415 margin (hanging wall of the main extensional detachment system during hyperextension; e.g., Haupert et al., 2016), are missing in the Grischun transect. This, together with the polarity of 416 417 exhumation faults (BB4; i.e., location of fault breakaways and transport direction), leave little doubt that the distal part of the Grischun transect belongs to a lower plate margin (footwall of 418 419 the main extensional detachment system during hyperextension; Epin & Manatschal, 2018). 420 Based on an evaluation of the distribution of BB3, which is diagnostic for an upper plate margin, 421 Decarlis et al., (2018) proposed a change in the polarity from an upper- to a lower-plate margin 422 across a transfer fault that correspond to the Peri-Adriatic Insubric system. This observation 423 enabled us to define a pinpoint along the Adriatic margin, which can be linked to the 424 corresponding pinpoint on the conjugate European margin. Unfortunately, this pinpoint has not 425 yet been located on the European margin, which makes a restoration of the Alpine Tethys non-426 unique for the time being. Our preferred view, which needs however to be confirmed by future 427 studies, is that the conjugate pinpoint lies at the southern limit of Sardinia and corresponds to 428 the paleo Iberia-European plate boundary. In such an assumption, the conjugate of the Grischun

lower plate transect would correspond to the Sardinia-Calabria section (Fig. 4). If correct, the
Sardinia-Calabria section would represent an upper-plate margin. Furthermore, following this
model, the Southern Alps and the Apennine (former Southern Adria margin), would correspond
to an upper plate margin and be conjugate to the Ebro/Balearian (lower plate) margin during
Investignation (Fig. 4).

433 Jurassic rifting (Fig. 4a).

434 THE SYN-RIFT TECTONO-STRATIGRAPHIC RECORD OF THE 435 ALPINE TETHYS

436 With the BB approach explained in the previous chapter, it is possible to locate outcrops back 437 into the spatial template of the former Alpine Tethys margins. Some outcrops give access to 438 rocks derived from different pre-rift crustal and mantle levels, and thus provide information on 439 the thermal, spatial and isostatic evolution of the rift system. Such information is recorded by 440 the petrological, thermochronological and stratigraphic data., which enable us to: 1) define the 441 conditions and timing of crustal thinning, mantle exhumation and onset of magma production, 442 2) characterise the type of mantle and magma involved, and 3) describe the different spatial isostatic/bathymetric evolution of rifting. In this section we describe how the tectono-443 444 stratigraphic record of some of the key outcrops can help unravelling the chronostratigraphic, 445 structural and isostatic evolution of rifting.

446 The stretching phase recorded in the proximal domains (BB1)

447 The former proximal domains of the Alpine Tethys margins are preserved in the Dauphiné and

448 Helvetic nappes on the European margin, and in the Upper Austroalpine nappes and Southern

449 Alps on the Adriatic margin (Fig. 1). These domains are characterized by numerous half-graben

450 basins (Fig. 4c), some of the most emblematic are described below.

451 The Bourg d'Oisans Basins (Figs. 4d, 4e and 5a) located at the European margin include three 452 tilted blocks, namely from west to east the La Mure, the Taillefer and the Grandes Rousses. 453 These basement blocks are bounded by master faults, the best exposed and described being the 454 Ornon normal fault east of the Taillefer Block (Fig. 5a). The Ornon Fault had an approximate 455 throw of 1500 m (Barféty, 1985) and largely controlled the formation of a c. 15 km-wide half-456 graben. Chevalier et al. (2003) showed that diffuse extension initiated along numerous small 457 faults with limited throw and low stain-rate between the Hettangian and the Sinemurian, and 458 that these structures were widely distributed across the entire future proximal domain. 459 Extension then localized in Early Sinemurian, and most of the 1500 m throw was rapidly accumulated along the single Ornon fault linked to a fast tectonic subsidence (Fig. 5a). Similar 460 461 to the other neighbouring half-graben basins, the syn-rift sedimentary record of the Bourg 462 d'Oisans Basin grades from thin and shallow marine platform deposits on fault block crests, to 463 thick and deeper (locally detrital) basinal deposits made of interbedded calcarenites and hemipelagic to pelagic marls towards the master fault. Based on lithofacies and faunas, the 464 465 inferred maximum bathymetry of these European half graben depocenters was about 100-250 466 m. Their tectono-stratigraphic architecture revealed that they remained underfilled, an 467 interpretation supported by the local occurrences of olistoliths made of pre-rift and basement rocks next to normal fault scarps. During the Sinemurian-Pliensbachian, rifting ceased 468 469 throughout the future proximal European margin, and the major rift faults were sealed. At that time, depositional depths increased to 250–400 m in basins that record the subsequent
progradation of carbonate platforms from late to post-rift times (Chevalier, 2002).

472 The Il Motto Basin (Figs. 4d, 4e and 5b) was located at the former northern proximal Adriatic 473 margin. This basin is one out of several fault-bounded rift basins exposed in the Upper 474 Austroalpine Ortler Nappe (Eberli, 1988). It exposes a high-angle master fault bounded by a 475 half-graben extensional basin preserving the relationships between the pre-, syn- and posttectonic sediments (Eberli, 1987; Froitzheim, 1988; Conti et al., 1994; Ribes et al., 2019a). The 476 477 syn-tectonic sediments are made of Early Jurassic megabreccias that grade upsection and away 478 from the master fault into finer breccias and then calciturbidites. The megabreccias include 479 reworked carbonates sourced from the emerged and eroded pre-rift cover of the adjacent fault 480 scarp. It is important to note that the absence of clastic sedimentation implies that basement 481 rocks were never exposed and reworked at this stage in the syn-rift sediments. The syn-tectonic 482 sediments are interleaved with hemipelagic carbonates and shales dated as Early Hettangian to 483 Late Sinemurian (Furrer, 1985; Eberli, 1985; 1988). The master fault is sealed by ammonite-484 bearing carbonates dated as Late Sinemurian to Early Pliensbachian. A younger marker 485 horizon, corresponding to the Toarcian Oceanic Anoxic Event (T-OAE; 183 Ma) occurs within 486 the post-tectonic sequence (Ribes et al. 2019a). Lithofacies, faunas and ichnofacies recorded in background sediments indicate water depths in the range of 50–200 m during rifting, and deeper 487 488 conditions (several hundreds of meters) during the post-tectonic phase (Eberli, 1987). Thus, the 489 environments remained relatively shallow even after rifting, compared to the future distal 490 margins. The overall thinning- and fining-upward sequence is interpreted to reflect both an aggradation-dominated setting (instead of a prograding fan), a progressive decrease of 491 492 redeposited sediments with respect to background sedimentation and a starvation of the 493 sedimentary system, most likely related to a deepening of the setting, and because the Adriatic 494 micro-continent became disconnected from continent-derived sedimentary sources (Eberli, 495 1987).

496

497 The Monte Generoso Basin (Figs. 4d, 4e and 5c) is one of several rift depocenters that have 498 been identified on the former southern Adriatic proximal margin. These depocenters formed 499 from Norian time onward; however, major normal faults began to separate half-graben and 30-500 50 km wide horsts only during the Rhetian (Bernoulli, 1964; Bertotti et al., 1993). For the best-501 investigated Monte Generoso Basin, Bertotti (1991) showed that its master fault (the Lugano-502 Val Grande fault zone) penetrated basement and soled out at mid-crustal levels. Since the whole 503 domain has not been significantly thickened during Alpine convergence, the present crustal 504 thickness may not be much thicker than at the end of rifting. Thus, the Generoso Basin is likely 505 to have formed over a crust that was > 25 km thick. Rifting was linked to hemipelagic and 506 pelagic sequences, interleaved with calciturbidites, which were deposited with typical half-507 graben related, wedge-shaped architecture. These sequences include spongolitic, calcarenite 508 and mud-rich turbidites with deepening upward facies, as well as megabreccias and olistoliths 509 in the vicinity of major fault scarps. Tectonic activity decreased drastically during the 510 Sinemurian and ceased during the Pliensbachian.

511 In summary, the syn-tectonic sedimentary record in the Bourg d'Oisans, Il Motto and Monte 512 Generoso Basins displays wedge-shaped deposits from latest Triassic to Sinemurian– 513 Pliensbachian time. In the temporal framework of the Alpine Tethys rifting, this corresponds to

514 the early syn-rift history referred to as *the stretching phase*. From Pliensbachian–Toarcian time

- 515 onward, the three basins and their surrounding proximal domains recorded passive infill, i.e.,
- the upper part of the syn-rift has a post-tectonic depositional geometry. The proximal domains,
- 517 however, continued to subside but remained at relatively shallow water conditions, suggesting
- 518 that the underlying curst remained relatively thick, i.e., likely > 25 km.

519 The necking phase recorded in the necking/distal domains (BB2 & BB3)

520 The necking phase has been described in the Mont Blanc region (Ribes et al., 2020a) on the European margin, in the Cusio-Arona region in the Southern Alps (Beltrando et al., 2015) and 521 522 in the Austroalpine Campo-Grosina nappe (Mohn et al., 2010). However, since there is no 523 sedimentary record in the latter, it will not be further described. All these domains are located 524 between the proximal and distal domains of the Alpine Tethys margins. The syn-rift 525 stratigraphy of the necking phase is also preserved in the Briançonnais domain near Briançon, 526 and at the Sostegno-Fenera region in the Biellese in Northern Italy. Below we discuss the syn-527 necking evolution of the different sites.

528 The Mont Blanc region (Figs. 4d, 4e and 6a) has been interpreted to preserve the necking 529 domain of the former European margin (Masini et al., 2013; Ribes et al., 2020a). In contrast to 530 more proximal regions that display half-graben deposits, the syn-rift record of the necking domain is more complex. The pre-rift (Triassic) and early syn-rift (Lower Jurassic) sediments 531 532 are either lacking, or are discontinuous and occur as allochthons. In the past, the lack of the pre-533 and early syn-rift sediments was interpreted to result either from non-deposition, or from post-534 depositional uplift and erosion. Where present, pre- and early syn-rift sediments were assumed 535 to represent the primary autochthonous sedimentary cover of the Mont Blanc Massif (Landry, 536 1978). More recently, Ribes et al. (2020a) emphasized that the basement of the Mont Blanc is 537 locally topped by pre-Alpine black gouges and cataclasites. They suggested that these rocks indicate the presence of a major extensional detachment fault, which would be responsible for 538 539 the exhumation of the Mont Blanc granite and polymetamorphic basement to the seafloor. In 540 this interpretation, the Mont Blanc Massif corresponds to a core complex domal structure linked 541 to the tectonic creation of a new depositional surface, referred hereafter as "new real estate". 542 The extensional detachment system has also been interpreted to be responsible for crustal 543 thinning (for examples see Mohn et al., 2012 and Ribes et al., 2020a). Exhumation is best 544 documented by early to mid-Jurassic siliciclastic sediments, the so-called Grès Singuliers. 545 These sediments rework the above-mentioned gouges/cataclasites and underlying basement, 546 and unconformably overlie the basement. Laterally, they overly conformably Lower Jurassic carbonates (Ribes et al., 2020a). Note that the siliciclastic Grès Singuliers are surrounded by a 547 548 depositional setting that is dominated by carbonates (Trümpy, 1971). Nevertheless, the detrital 549 zircon provenance analysis reported in Ribes et al. (2020a) indicates that the Grès Singuliers 550 are locally sourced from the Mont Blanc and Aiguilles Rouges basement. Evidence for several cycles of erosion and re-sedimentation within these deposits indicate a complex depositional 551 552 environment and explain the relative maturity of sandstones, despite the local sourcing. This is 553 in line with a significant tectonic exhumation and sub-aerial exposure of the local basement 554 during the necking phase. Additionally, sedimentary structures found in the Grès Singuliers testify to a tidal influence, which further supports a shallow marine depositional environment 555 556 (Fig. 6a). The local siliciclastic source for the Grès Singuliers became inactive from the 557 Toarcian-Aalenian onward, either due to the cessation of the Mont Blanc extensional 558 detachment, and/or to the drowning of the European necking zone (Ribes et al., 2020a). The 559 overlying Middle- and Upper Jurassic syn-rift deposits are post-tectonic (i.e., deposited in a non-tectonic setting; see Part 2 by Chenin et al., same volume, for definition and discussion of 560 561 syn-rift vs. pre/syn/post-tectonic). These post-tectonic deposits correspond to progradational 562 and aggradational carbonate platforms indicating that the area subsided, although the overall crust remained thick enough to support shallow marine conditions on the proximal part of the 563 564 necking domain. In contrast, on the distal part, a major deepening is documented by the 565 occurrence of either thicker Upper Jurassic to Early Cretaceous post-rift sediments, or by the 566 occurrence of deep-water turbidites. A comparable situation can be found all along the external 567 massifs in the Western Alps.

568 The Cusio-Biellese region (Fig s. 4d, 4e and 6c) lies in Northern Italy at the transition between 569 the proximal and distal southern Adriatic margin. This region displays a complex syn-rift stratigraphic record that was interpreted by Beltrando et al. (2015) and Decarlis et al. (2018) to 570 571 be linked to crustal necking. In this region, Sinemurian shallow-marine carbonates and 572 sandstones (the so-called San Quirico Sandstone) unconformably overlie a karstified Triassic 573 platform in the west (Sostegno and Fenera) and basement in the east (Gozano and Lavorio; 574 Berra et al., 2009; Beltrando et al., 2015). The analysis of the San Quirico Sandstone indicates 575 that it has been sourced from a local basement (Permian volcanic rocks and Variscan 576 metamorphic basement), suggesting basement emersion in the Cusio-Biellese region. The 577 occurrence of zircon grains with fission track ages of 177 ± 6 Ma in the San Quirico Sandstone, 578 with a depositional age of Late Pliensbachian to Toarcian (~ 182 Ma), suggests that the 579 deposition of this sandstone was contemporaneous with basement exhumation (Beltrando et al., 580 2015). This observation is similar to observations made in the Grès Singuliers at Mont Blanc 581 (see previous section; Fig. 6a) and suggests that the Cusio-Biellese region necking may also 582 have been linked with the development of extensional detachment faults and core complex 583 structures. Although such structures have not yet been identified in the Cusio-Biellese region 584 due to poor exposure, the fission track ages suggest tectonic exhumation associated with erosion 585 (Decarlis et al., 2018). The surrounding depositional environment remained shallow-marine, 586 and no coeval sub-aerial uplift of the more proximal parts are reported during the necking stage, 587 ruling out the possibility of long-wavelength dynamic topography (Flament et al., 2013). It is 588 also important to note that the whole domain is sealed by post-tectonic carbonates of 589 Pliensbachian age (Berra et al., 2009; Decarlis et al., 2017). This shows a complex stratigraphic 590 record of the syn-necking depositional sequence. This sequence is characterized by an 591 unconformable base and a conformable boundary with the overlying post-tectonic sediments.

592 The Brianconnais domain (Fig s. 4d, 4e and 6b) belongs to the distal part of the European 593 margin. During the necking stage, this domain was part of the keystone (H-block) before its 594 delamination and fragmentation between the two margins (Lavier & Manatschal, 2006; Masini 595 et al., 2013; Haupert et al., 2016). Restorations of this domain suggest that it was several tens 596 of kilometres wide and extended over several hundred kilometres along strike. Early Jurassic emersion is documented by a regional unconformity and karstification of pre-existing shelf 597 598 carbonates, resulting in a major, regional, syn-rift stratigraphic gap (De Graciansky et al., 2011). 599 This stratigraphic unconformity contrasts with the continuous sedimentary record of the 600 adjacent areas, which were subsiding at this time (Claudel & Dumont, 1999; Decarlis & Lualdi, 601 2008). The onset of emersion occurred at the earliest during the Sinemurian, which is the age 602 of the youngest marine carbonates affected by the karst (Tricart et al., 1988). Drowning of the 603 Brianconnais domain started at the latest during the late Bathonian (~ 165 Ma), since shallow 604 marine carbonates of this age locally overlie the karst (Claudel & Dumont, 1999). Due to the existence of widespread pelagic limestones of Callovian age (~164–161 Ma) draping the entire 605 Briançonnais domain, rapid drowning and deepening was commonly assumed (e.g., Claudel & 606 607 Dumont, 1999; De Graciansky et al., 2011). More recently, however, Haupert et al. (2016) 608 suggested that drowning may have started earlier but was not recorded because passive infill 609 was restricted to the lows on either side of the Briançonnais High. The pelagic nature of the 610 sediments draping the Brianconnais domain does not necessarily indicate a fast subsidence 611 and/or a deep water, since pelagic sediments can be deposited in relatively shallow water depth 612 (below wave base) on isolated highs disconnected from sedimentary sources. The regionality 613 of the Jurassic karst, and the consistent nature and age of the overlying sediments, suggest that 614 both emersion and drowning were, from a geological timescale perspective, largely 615 synchronous over the entire Brianconnais domain and occurred during the necking phase.

616 In summary, the observations from the Mont Blanc Massif and the Cusio-Biellese region and 617 the Brianconnais domain show that: 1) the base of the syn-tectonic sequence is conformable over the proximal domain, whereas it is unconformable in the necking domain where core 618 619 complexes formed (e.g., new real estate over the necking domain) and over the syn-rift karst 620 capping the Brianconnais High (BB3); 2) the necking domains and the keystone (H-block) between them were local regions of either siliciclastic deposits (sandstones) due to local sub-621 622 aerial exhumation of basement rocks going along with erosion/deposition, or karstification of 623 the pre-rift carbonate platform; 3) water-depth remained relatively shallow during the necking 624 phase and the thickness of related syn-tectonic sediments is therefore limited; and 4) the 625 transition into the overlying post-tectonic sediments is conformable where sedimentation rates 626 remained high, and unconformable where starvation occurred due to the fast subsidence post-627 dating necking.

628 The hyperextension phase exposed in the distal domains (BB4, BB5 and BB6)

629 Exposures of the former hyperextended and exhumed mantle domains of the European margin 630 occur in the Sub-, Lower- and Middle Penninic nappes, and the Pre-Piemonte units, which are, 631 except the Tasna OCT (Ribes et al. 2020b), strongly overprinted by Alpine deformation. In 632 contrast, the distal domains of the former Adriatic margin are much better preserved and are 633 exposed in the Lower Austroalpine Err and Bernina Nappes, and the South Penninic Upper 634 Platta Unit (Epin et al., 2017). In the western Southern Alps, there are some exposures in the 635 Canavese Zone that may represent remnants of the former hyperextended margin (Beltrando et 636 al., 2014; Decarlis et al., 2017). Due to the complex, segmented margin architecture, the along-637 strike distribution of the hyperextended domain is complex, in particular along the European 638 distal margin. For instance, former studies suggested that the Valais Basin formed during 639 Cretaceous rifting, simultaneous with the Bay of Biscay (Frisch, 1979; Stampfli, 1993; Handy 640 et al., 2010), despite a Jurassic age of the basin was already proposed by Steinmann (1994) (for 641 details see Pfiffner, 2014). A Jurassic age for the Valais Basin is supported by the syn-tectonic 642 sediments in this basin that are Middle Jurassic and mantle exhumation dated late Middle 643 Jurassic (Ribes et al. 2020b). In this study we propose that the Valais Basin formed as a 644 segmented, en-echelon, hyperextended basin simultaneous with the Ligurian and Piemonte 645 basins. In a subsequent stage (after the late Middle Jurassic) these basins connected, giving 646 birth to the Alpine Tethys proto-oceanic domain (for paleogeographic evolution see Fig. 4).

647 The Tasna OCT (Figs. 4d, 4e and 7a) exposes a well-preserved relict of the most distal part of the European margin (western edge of the Brianconnais continental ribbon) and its transition 648 649 into the exhumed mantle domain of the former Valais Basin (Trümpy, 1980). The Tasna Nappe 650 was intensively studied by Florineth & Froitzheim (1994), Manatschal et al. (2006), and more recently revisited by Ribes et al. (2020b). The Tasna OCT preserves upper- and lower, pre-rift 651 652 continental crust that is juxtaposed along an extensional detachment, the Upper Tasna 653 Detachment. It is noteworthy that middle crustal material is missing in this section (Ribes et al. 654 2020b). Continent-wards (i.e., towards the Brianconnais in this area), a stratigraphic interface 655 can be defined between the upper crust, made of a polymetamorphic Variscan basement, and 656 pre-rift Triassic dolostones, and Lower Jurassic syn-rift limestones. This succession is part of a 657 block that is interpreted to represent an extensional allochthon (e.g., Fig. 4 in Ribes et al. 2020b). Oceanwards (i.e., towards the north), the top basement is strongly tectonized and 658 659 covered with tectono-sedimentary breccias including clasts of Triassic dolomites and of the underlying, exhumed basement. Top basement is therefore interpreted as a detachment fault 660 661 surface (Ribes et al., 2020b). Two main detachment faults have been identified: the Upper 662 Tasna Detachment between the lower crust and upper crust, or lower crust and syn-tectonic sediments where the upper crust is lacking; and the Lower Tasna Detachment between mantle 663 and the base of the lower crust, or the mantle and syn- or post-tectonic sediments where the 664 665 mantle was exhumed to the seafloor (Florineth & Froitzheim, 1994). The first post-tectonic sediments deposited onto the syn-rift tectono-sedimentary breccias throughout the Tasna OCT 666 are dark shales. They are locally interbedded with sandstone beds that also seal the allochthon 667 668 block located further south in the section. The syn-tectonic sediments are interpreted to be late 669 Lower Jurassic to Upper Jurassic (Ribes et al., 2020b). This is in line with Ar/Ar cooling ages 670 yielding an age of 170.5±04 Ma obtained from phlogopites. These phlogopites are derived from 671 a spinel websterite from within the mantle lying in the footwall of the Lower Tasna Detachment 672 (Manatschal et al., 2006, see also the discussion in Ribes et al. 2020b).

673 In the nearby Falknis nappe, which has been interpreted to sample the continent-ward 674 continuation of the Tasna OCT (i.e., the Brianconnais platform), massive breccias interfinger 675 with syn-rift sediments in the Tasna OCT, and are therefore interpreted as contemporaneous 676 (Ribes et al., 2020b). These breccias were interpreted to reflect the long-lasting existence of a 677 mega-fault scarp that is characteristic for an upper-plate margin (e.g., BB5; Ribes et al. 2019b). 678 The breccias are also interlayered with a starved sediment horizon, comprised of radiolarian 679 cherts, which marks the termination of rifting. It also suggests deep depositional environments 680 (below the Carbonate Compensation Depth) at the end of rifting in the Tasna OCT.

681 The Bernina and Err Nappes (Figs. 4d, 4e and 7b) preserve the most distal part of the North-682 Adria margin. The Err Nappe was the first place in the Alps where rift-related detachment faults were discovered (Froitzheim & Eberli, 1990). The Err detachment system was subsequently 683 studied by Manatschal & Froitzheim (1996), Manatschal & Nievergelt (1997), Masini et al. 684 685 (2011, 2012), Epin et al. (2017) and Epin & Manatschal (2018). A second major detachment system has been described in the Bernina nappe and was referred to as the Bernina detachment 686 687 system (Mohn et al., 2011, 2012). The Err detachment system is made of at least four, in-688 sequence detachment faults (namely the Err, Jenatsch, Agnel and Upper Platta detachment 689 faults), whose length and size of associated breakaway blocks decrease oceanward (Epin & 690 Manatschal, 2018). The last detachment is responsible for mantle exhumation exposed in the 691 Upper Platta Unit. The detachment faults are characterized by diagnostic black gouges and 692 green cataclasites (Manatschal, 1999), which separate the massive, little deformed but hydrated 693 basement (continental crust or subcontinental mantle) in the footwall either from allochthonous 694 blocks of continental crust and/or pre-rift sediments, or from late syn- to post-rift sediments 695 (Masini et al., 2012). These detachment faults reached the seafloor at low angles ($< 15^{\circ}$), as 696 shown by the low angle between the exhumation surface and the overlying sediments (Epin & 697 Manatschal, 2018; Fig. 7b). The lack of quartz mylonites along the detachment fault suggests 698 that deformation occurred in the brittle regime, at relatively low temperature (< 300 °C; 699 Manatschal, 1999). Crustal basement exhumed in the Err Nappe corresponds to pre-rift upper 700 crust, pre-rift lower crust has not been reported so far.

701 The Err detachment system is characterized by a discontinuous record of pre-rift sediments, 702 complex, discontinuous syn-tectonic sedimentary deposits, and continuous post-rift sediments 703 (Masini et al., 2012; Epin et al., 2017; Ribes et al. 2019a). The tectono-stratigraphy of the syntectonic sediments is well preserved in the so-called Samedan Basin (Masini et al., 2011, 2012; 704 705 Epin & Manatschal, 2018). In this basin, pre-rift sediments are only found as allochthonous 706 blocks overriding a detachment fault (e.g., Bardella allochthon; Fig. 7b). Based on structural 707 and stratigraphic relationships, and structural restorations of Alpine sections, Masini et al. (2011) suggested that the Samedan Basin initiated as a classical half graben basin. Continued 708 709 extension on the high-angle fault led to its flattening and to the exhumation of deeper basement 710 levels. At this stage, the initial high-angle fault had become an extensional detachment fault 711 whose inactive portion lied at a low-angle to the seafloor. In such an example, the syn-tectonic 712 sediments were deposited directly onto exhumed basement (new real estate). Those sediments 713 are composed of siliciclastic, basement-derived, immature and locally derived breccias that 714 directly overlie the detachment system (e.g., member A of the Saluver Fm. of Finger et al., 715 1978). In contrast, the sediments near the hanging wall block are exclusively made of carbonate 716 breccias sourced from the adjacent allochthonous block (e.g., Bardella Fm.; Fig. 7b). The 717 different composition of the coeval early syn-tectonic sediments have been interpreted to reflect 718 a change from hanging wall-derived breccias composed of Triassic pre-rift carbonate clasts to 719 footwall-derived breccias made of basement clasts as the result of the exhumation of basement 720 rocks along the detachment fault flooring the basin (Masini et al., 2011). These sediments are 721 overlain by a succession of fining- and thinning-upward turbiditic deposits that grade upwards 722 into hemipelagic sediments and radiolarian cherts, recording sediment starvation and deepening 723 of the basin once detachment faulting locally stopped (for details see Masini et al., 2011).

724

725 The Canavese zone in northern Italy preserves remnants of the distal part of the South-Adria 726 margin. Although the sedimentary record of the Canavese zone is poorly exposed and was 727 largely dismembered during the Alpine orogeny, its similarity with that of the Err nappe 728 prompted Ferrando et al. (2004) to interpret it as an equivalent distal part (hyperextended 729 domain). It was subsequently studied by Decarlis et al. (2013) and Beltrando et al. (2015). Recently, Decarlis et al. (2017) suggested, based on tectono-stratigraphic and paleo-730 731 geomorphological studies, that the Canvese zone belongs to an upper plate margin, and thus 732 that it would be more comparable with the Tasna OCT. The Canavese displays two types of 733 exhumed basement: an amphibolite-grade basement with shallow intrusions of Permian 734 granitoid, interpreted as pre-rift upper crust; and a migmatitic basement with mafic granulite 735 intrusions, recognized as a pre-rift lower crust (Ferrando et al., 2004). The Middle Jurassic syn-736 tectonic sedimentary deposits include both matrix-supported breccias dominated by basement 737 clasts and matrix-supported breccias rich in Triassic dolostone clasts. Both facies overly 738 tectonized, exhumed basement covered with tectono-sedimentary breccias (Ferrando et al., 739 2004). Middle Jurassic breccias are overlain by Middle- to Late Jurassic radiolarian cherts (Bill
740 et al., 2001). Thus, the overall observations show similarities to the Tasna OCT.

741 In summary, Falknis-Tasna and Err-Bernina display a comparable tectono-sedimentary record 742 controlled by extensional detachment faults. While Err-Bernina belong to a lower plate margin, 743 Falknis-Tasna are part of an upper plate margin (Fig. 7c). However, it is important to note that 744 these sites were not conjugate although the may have belonged to the same margin segment 745 (Fig. 4). All sites presented here display: 1) dismembered pre-rift and early syn-rift sediments only preserved in allochthonous and breakaway blocks; 2) exhumed basement along 746 extensional detachment faults overlain by syn-tectonic tectono-sedimentary breccias containing 747 748 clasts of the underlying exhumed basement; 3) evidence for deepening and starvation, which 749 we here link to the hyperextension phase. Apart from these similarities, there are also some 750 differences. In the Bernina-Err example (Figs. 7), which belongs to a lower plate margin (Epin 751 & Manatschal, 2018), detachment faults cut from the upper crust directly into mantle and the 752 lower crust is missing. In contrast, at the upper-plate margins (e.g., Tasna OCT and Canavese), 753 lower crustal rocks are exhumed (Fig. 7c).

754 The proto-oceanic domains of the Alpine Tethys (BB7)

Remnants from the proto-oceanic domain are found all along the Alpine belt in the South Penninic units that constitute the Alpine suture (Fig. 1c). The best-preserved exposures of the proto-oceanic domain, that escaped subduction and a related high-pressure metamorphic overprint, are exposed in the Lower Platta Unit in SE-Switzerland and in the Chenaillet Ophiolite in the French-Italian Alps (Fig. 8).

760

761 The Lower Platta unit (Figs. 4d, 4e and 8a) belongs to the south Penninic units exposed in SE-Switzerland. It samples an exhumed mantle domain that includes magmatic additions. This 762 763 domain can be restored back to the northern Adriatic distal margin. It was extensively studied 764 by Dietrich (1969), Manatschal & Nievergelt (1997), Desmurs et al. (2001, 2002), Schaltegger et al. (2002), Münetner et al. (2004), and more recently by Epin et al. (2017, 2019), Coltat et al. 765 766 (2019a, 2019b, 2020) and Amann et al. (2020). The Platta Nappe can be subdivided into two 767 units based on their lithology, namely the Upper- and Lower Platta Units (Desmurs et al., 2002) 768 (Fig. 8c). The Upper Platta Unit corresponds to the most proximal part of the exhumed mantle 769 domain. It is comprised of inherited subcontinental lithospheric mantle with minor magmatic 770 additions, and a few overlying continental allochthons. In this study, we consider it as part of 771 the hyperextended domain (Epin & Manatschal, 2018). In contrast, the more distal Lower Platta 772 Unit is made of (re-)fertilized mantle, i.e., a mantle that reacted with percolating magma (for 773 details see Müntener et al., 2004), with an increasing volume of intrusive and extrusive 774 magmatic bodies oceanward (Fig. 8c). It also preserves remnants of a proto-Oceanic Core 775 Complex (OCC; Epin et al., 2019). The entire exhumed mantle domain is characterized by 776 intense hydrothermal fluid activity and precipitation of metalliferous mineralization (Coltat et 777 al., 2019a, 2019b). Extensional structures found in the lower Platta Unit are characterized by 778 polyphase extensional detachment faults, truncated by late, high-angle normal faults (Fig. 8c; 779 Epin et al., 2019; Coltat et al., 2020). They include serpentinite cataclasites and serpentinite 780 gouges, topped by ophicalcites and overlain by tectono-sedimentary breccias, which are typical 781 fingerprints of Jurassic detachment faults (Epin et al., 2017). An idealized section through the 782 footwall of a Platta detachment fault includes, from base to top (see Fig. 8a section 1): (1)

foliated massive serpentinized peridotite or gabbro; (2) serpentinized peridotite or gabbro cataclasites marked by fractures and veins filled with syn-kinematic chlorite and serpentinite; the intensity of cataclastic deformation increases upward, passing into (3) serpentinite gouges (fault core).

787 The first sediments overlying the detachment surface are tectono-sedimentary breccias and ophicalcites (see section 3 in Fig. 8a; Desmurs et al., 2001; Epin et al., 2019). The latter form 788 in a post-exhumation stage at low temperature (< 100–150°C), except where they are overlain 789 790 by basalts resulting in higher formation temperatures (see section 2 in Fig. 8a; Coltat et al., 791 2020). The next sedimentary sequence (see Fig. 8b sections 2 and 3) is made of red clays and 792 radiolarian cherts that include also hydrothermal cherts and reworked, continent-derived 793 material. These sediments are dated Bajocian to Kimmeridgian in the Alpine Tethys (Bill et al., 794 2001; Baumgartner, 2013). The upper part of the radiolarian cherts overlies, and thus post-dates 795 the basalts and tectono-sedimentary breccia in the exhumed mantle domain. The basalts that 796 show a T-MOR composition (Desmurs et al., 2002), also referred to as OCT basalts by Amann 797 et al. (2020), have been interpreted to be syn-tectonic based on the observation of basalts 798 thickening into high-angle faults and basalts that are deformed during mantle exhumation (Epin 799 et al., 2019; Coltat et al., 2020) (see also sections 2 and 3 in Fig. 8b).

800

801 The Chenaillet Ophiolite (Figs. 4d, 4e and 8b) displays pillow lavas with a MORB signature 802 overlying mafic plutonic rocks and serpentinized subcontinental mantle (Mantle type 2, i.e., 803 refertilized mantle of Picazo et al., 2016). The first tens to hundreds of meters of the exhumed 804 mantle are affected by brittle deformation and pervasive hydrothermal circulation. Pillow lavas 805 are undeformed, implying they were emplaced after mantle exhumation, during a subsequent 806 phase of high-angle normal faulting (Manatschal et al., 2011) (see observation at Cima le Vert; 807 Fig. 8b). Manatschal et al. (2011) suggested that these faults served as feeder channels for the 808 extrusives. The first observed sediments overly the exhumed mantle and/or intrusive mafic 809 rocks (see observation at La Loubatière; Fig. 8b). They include breccias, graded sandstones and 810 siltstones that are exclusively made of mantle-derived materials, and to a lesser extent gabbro-811 and continent-derived material. Rare basaltic clasts are found in these sediments, which were 812 emplaced by gravitational processes over the exhumed mantle. This implies formation of 813 topography during mantle exhumation similar to present-day OCC at mid ocean ridges 814 (MacLeod et al., 2009). At the Chenaillet Ophiolite, syn-magmatic sediments are rare, apart 815 from hyaloclastites and subordinate siliciclastic sediments that are interbedded within the 816 volcanic sequence (Masini, pers. com). No younger, Upper Jurassic to Upper Cretaceous post-817 rift sediments are described.

818 In summary, the tectono-sedimentary record of the Lower Platta Unit and the Chenaillet 819 Ophiolite, both preserving remnants of proto-oceanic crust, shows that: (1) mantle exhumation 820 was achieved via slip on successive extensional detachment faults later affected by high-angle 821 normal faults; (2) topography was created during mantle exhumation and resulted in 822 gravitational sedimentation; (3) the late normal faults may have served as feeder channels for 823 the overlying volcanic sequences; (4) no pre-rift or early syn-rift deposits exist in the exhumed 824 mantle domain; and (5) the first syn- to post-magmatic sedimentary deposits (radiolarian cherts) 825 show the importance of fluids (hydrothermal cherts), reworking (distal turbidites and/or 826 contourites), and pelagic sedimentation (radiolarites).

READING THE TECTONO-STRATIGRAPHIC TAPE RECORDER OF THE ALPINE TETHYS

829 A Wheeler diagram for the Alpine Tethys margins

830 In this section we describe the syn-rift mega-sequence within a margin-scale Wheeler diagram, 831 which is an excellent tool to represent the tectono-sedimentary evolution during the entire rift 832 event (Fig. 9). Ribes et al. (2019a) subdivided the syn-rift mega-sequence into four tracts, the 833 stretching-, necking-, hyperextension-, and proto-oceanic tracts. In order to compare our results 834 to seismic sequences from present-day rifted margins, we use here tectonic sequences (TS) that 835 replace the "tracts" terminology previously proposed (for definition and discussion of TS, see 836 accompanying paper by Chenin et al., same volume). Each TS encompasses all the sediments 837 deposited during the period of activity of the corresponding rift phase. Thus, it represents a 838 chronostratigraphically significant package of sediments related to a distinct phase of the basin 839 evolution. Each TS includes syn- and post-tectonic packages that are diachronous along the 840 margin, the former linked to faults, the later sealing faults or showing passive infill of rift-841 related relief. Using this approach allows us to describe the sedimentary development during 842 rifting and to link the kinematic evolution to sediment deposition. This approach relies on the 843 stratigraphic tape recorder to describe the evolution of rifting from incipient rifting to final 844 break-up. The first prerequisite is that sediments can be attributed to a specific rift domain, a 845 second is that a time frame for the different rift events, faults, TS, and magmatic additions can 846 be defined. However, in contrast to present-day margins where timelines (reflective horizons in 847 a reflection seismic section) can be followed from the proximal towards the distal parts, in the 848 case of the Alps, this time frame is more difficult to establish. For the Grischun transect (Fig. 849 3b), Ribes et al. (2019a) proposed global or regional events that can be used as timelines to 850 correlate across the margin. These lines are the Rhaetian (base of the syn-rift sequence, 851 ~200Ma), the Toarcian Oceanic Anoxic Event (~185Ma), the Bajocian-Bathonian bio-Siliceous 852 Event (~165Ma) and the Tithonian Carbonate Event (~155Ma). It is, however, important to 853 note that the tectonic events are not necessarily synchronized with these time markers.

854 In this paper, we use the following ages for the successive rift phases in the Alpine Tethys 855 domain that are based on the studies of Masini et al. (2013) and Ribes et al. (2019a): 200±5 Ma 856 for onset of rifting, 185±5 Ma for necking; 175±5 Ma for onset of hyperextension along the 857 distal margin, 165±5 Ma for onset of tectono-magmatic accretion in a proto-oceanic domain. 858 Ages may in fact differ between the various rift segments of the Alpine Tethys. Here we mainly 859 refer to the central, i.e., the Piemonte segment. It is important to note that the age of onset of 860 hyperextension is ill-defined. Note also that we define only the onset of mantle exhumation, but not the onset of seafloor spreading, since in the Alpine Tethys there is no direct evidence for 861 862 steady-state seafloor spreading.

Apart from the time frame, we also need to insist on the definition of syn-rift vs. syn-tectonic 863 864 that is exemplified within our Wheeler diagram. Syn-rift corresponds to the time between onset 865 and end of rifting, in our example between 200 ± 5 Ma and 165 ± 5 Ma (Fig. 9). Syn-tectonic 866 corresponds more specifically to a sedimentary sequence that is deposited during extension and 867 involving syn-fault deposition. In contrast, pre-tectonic and post-tectonic refer to sediments that are deposited during the syn-rift time interval, but that precede or post-date active faulting in a 868 869 given place. Another important notion introduced already before, but fundamental to the 870 understanding of the Wheeler diagram shown in Fig. 9, is the concept of "new real estate". It

- 871 refers to newly created surfaces offered to potential deposition, which are either due to tectonic
- exhumation along extensional detachment faults or related to accretion of new oceanic crust. 872
- Introducing "new real estate" is a major modification to the classical Wheeler diagrams used in 873
- 874 basin analysis, and has major implications for the description of the time-space relation between
- the stretching, necking, hyperextended and proto-oceanic tracts (for more details see Chenin et 875
- 876 al. this volume). In the Wheeler diagram shown in Fig. 9, we also represent the seven BBs. For
- 877 the proto-oceanic tract, we also include the extrusive magmatic additions that were the main
- 878 syn-tectonic depositional sequence.

879 Linking the tape recorder with the rift evolution

880 Rift onset in the western Tethys realm is difficult to define, since rifting nucleated in different areas at different times: in the east and south (Meliata/Vardar) during the Permo-Triassic, in the 881 882 Alpine Tethys at the end of Triassic, and in the southern North Atlantic/Pyrenean domain in the 883 Late Jurassic-Early Cretaceous (Figs. 1b and 4). In this study we focus on the Alpine Tethys

- 884 and more precisely, the Piemonte segment.
- 885 During the stretching phase (latest Triassic to late Sinemurian/early Pliensbachian: 200 ± 5 to 886 185 ± 5 Ma), extension was distributed over a wide area, i.e., from the Cevennes in France to 887 the Trento-plateau in Northern Italy, with the development of many half-graben/graben (e.g., Bourg d'Oisans, Generoso and Il Motto Basins; Fig. 10d). All these depocenters were bounded 888 889 by listric normal faults that were at a high angle in the upper crust and are interpreted to sole 890 out in the middle ductile crust (see Bertotti, 1991). The total amount of extension 891 accommodated during this event may have been minor. Considering the Alpine Tethys, Bertotti 892 et al. (1993) calculated ß values of 1.22 for this stage. Even if some basins may have 893 accommodated several kilometres of syn-tectonic sedimentary deposits, the overall crustal 894 thinning remained moderate and widely distributed.
- 895 The necking phase initiated during the late Sinemurian to early Pliensbachian (185 ± 5 Ma). It 896 was associated with the cessation of distributed extension, local uplift of the future distal domain, and subsequent localization of extension and fast subsidence (Fig. 10c). This evolution 897 898 resulted in a complex stratigraphic record of the necking stage recorded by the necking TS. 899 Local uplift, some few hundreds of meters at maximum, and first occurrence of exhumation 900 faults on both sides of a keystone (H-Block) resulted in major unconformities that are recorded 901 at the transition between the proximal and future distal margins (Mont Blanc at the European 902 margin and Cusio-Biellese and Campo-Grosina at the Adriatic margin). Uplift of the domain 903 in-between, the so-called Brianconnais domain, can also be observed, resulting in a major 904 unconformity that can be mapped along the margin and that is of necking age. Numerical 905 modelling suggests that necking-related uplift occurs when the upper lithospheric mantle, 906 considered as the strongest layer within the lithosphere, yields beneath a little-thinned continental crust (Chenin et al., 2019, 2020). This event is followed by a flexural rebound that 907 908 can potentially lead to the emersion of formerly marine regions. In the Alps, this event occurred 909 after the Late Sinemurian and before the Toarcian, i.e., most likely during the Pliensbachian 910 (18 5 \pm 5 Ma). As a consequence, the base of the necking TS is characterized by a conformable 911 contact over the proximal domain that seals the stretching phase faults, and an unconformable 912 contact over the future distal parts of the margin (for example see the Bardella allochthon, Fig. 913 7b). The top is either conformable or, in sediment-starved margins like the Alpine Tethys, 914 paraconformable due to a delayed passive infill (onlaps on rift-related residual topography).

915 The hyperextension phase (Fig. 10b) is well documented in the Lower Austroalpine Err and 916 Bernina Nappes, which belong to the distal northern Adriatic margin, and in the Tasna OCT, 917 which belong to the distal European margin. These domains are formed by a crustal wedge that 918 is interpreted to taper to zero due to the action of in-sequence extensional detachment faults 919 that propagate towards the future site of breakup. Hyperextension was the only rift phase during 920 which deformation was clearly asymmetrical, resulting in an upper and a lower plate margin. 921 At this stage, the entire rifted area was subsiding. While the proximal parts, which were 922 tectonically inactive, subsided thermally, the distal parts are interpreted to have subsided due 923 to a combination of crustal thinning (tectonic subsidence) and thermal equilibration (thermal 924 subsidence). The successive in-sequence detachment faults that developed during the 925 hyperextension phase rooted in the mantle and eventually led to the exhumation of mantle to 926 the seafloor (Fig. 10b). Hyperextension and mantle exhumation occurred during and after the 927 Toarcian anoxic event, but before the deposition of the radiolarian cherts, namely in the 180 to 928 165 Ma time interval. Sedimentation occurred simultaneous to fast subsidence, resulting in a 929 general deepening of the depositional environments. While in the lower plate margin breccias 930 are mainly linked to exhumation faults flooring the hyperextended basins, the upper plate 931 margin shows massive breccia-bodies linked to long-lived mega-fault scarps lying between the 932 residual keystone block (BB3) and the hyperextended domain (BB5) (Ribes et al. 2019b; Figs. 933 3a and 7c).

934 The proto-oceanic phase (Fig. 10a) initiated with the first extrusion of magma that post-dates 935 initial mantle exhumation. Both are intimately related with extensional faulting (detachment and high-angle normal faults) and hydrothermal activity. Recent studies show that the first 936 937 exhumed mantle at the tip of a magma-poor margin is the subcontinental lithospheric mantle 938 that was underlying the pre-rift continental crust (mantle-type 1 of Picazo et al., 2016). In more 939 advanced stages of exhumation, deeper parts of the subcontinental mantle can be exhumed 940 (mantle-type 2 of Picazo et al., 2016). This type of mantle shows two important features: i) it 941 was depleted; i.e., it melted during the Permian (e.g., Rampone et al., 1998; Müntener et al., 942 2004; McCarthy & Müntener, 2015) and/or showed inherited depleted heterogeneities 943 (Tribuzio et al., 2004; Sanfilippo et al., 2019); and ii) it was infiltrated by magma during 944 subsequent rifting (e.g., Rampone et al., 1997, 2020; Piccardo et al., 2004, 2007; Müntener et 945 al., 2010). In the Alpine Tethys, mantle exhumation was associated with minor magmatic 946 activity, sometimes interpreted as embryonic seafloor spreading (Manatschal & Müntener, 947 2009; Manatschal et al., 2011; Epin et al., 2019; Jagoutz et al., 2007; Lagabrielle et al., 2015). The magma-poor nature of the Alpine Tethys OCT may have originated due to Permian 948 949 depletion (Chenin et al., 2017), which was linked to a massive magmatic event throughout 950 Western Europe following the Variscan orogenic collapse (Bonin et al., 1998; Petri et al., 2017) 951 cum references). The Jurassic rift-related infiltration may have been protracted, with a 952 magmatic plumbing system that built from the base of the lithosphere to the top. It is assumed 953 to have initiated with asthenospheric melt infiltration at ca. 185 Ma and to have reached the 954 surface with first magma extrusions (basalts) and shallow intrusions (gabbros) at about 165 Ma 955 (Desmurs et al., 2001, 2002; Schaltegger et al., 2002). Recent studies on the first basalts (Renna 956 et al., 2018; Amann et al., 2020) showed a complex magmatic evolution during the mantle 957 exhumation phase, partially controlled by the inherited mantle lithosphere composition. At 958 present, there is no evidence that the Alpine Tethys developed a mature, steady-state spreading 959 system (Picazo et al., 2016). The radiolarian cherts that are dated from Bajocian to 960 Kimmeridgian (Bill et al., 2001) were deposited during the accretion of the proto-oceanic domain. These sediments formed at deep marine conditions below the calcite compensation
 depth and are time equivalent to pelagic, but not necessarily very deep sediments on the more
 proximal parts of the sediment-starved Adriatic microcontinent.

964 **Rift phases and their stratigraphic record**

965 Observations from the Alpine Tethys presented in this paper clearly show that the syn-rift 966 stratigraphic record is complex and cannot be explained by the simple, monophase rift model proposed by McKenzie (1978). The Alpine Tethys stratigraphic tape recorder shows evidence 967 for an abrupt switch from distributed (stretching) to localized (necking) deformation during the 968 969 Sinemurian/Pliensbachian (185 ± 5 Ma). In contrast, precisely identifying the transition from 970 necking to hyperextension in time and space is difficult in the Alpine system, while the 971 transition is spatially well defined at present rifted margins where the crust is thinned to less 972 than 10 km and the whole crust is in the brittle domain (Sutra et al., 2013; Nirrengarten et al., 973 2016). Pinto et al. (2015) showed that a characteristic of the hyperextension phase is the 974 occurrence of mantle-derived fluids percolating faults and sediments and leaving a geochemical 975 signature. Another major switch occurs when magma becomes the dominant phase, which in 976 the Alpine Tethys occurs in the Bathonian to Callovian $(165 \pm 5 \text{ Ma})$ and coincides with the 977 proto-oceanic phase.

978

979 Link between rift phase and tectonic sequences

980 A major conclusion of this paper is that each of the four rift phases results in a distinct syntectonic sedimentary record and can be described by the four successive stretching-, necking-, 981 982 hyperextension- and proto-oceanic TS (see also accompanying paper by Chenin et al. this 983 volume). The reason is that during each phase accommodation is created in a different way 984 (Fig. 10). The stretching TS is linked to the accumulation of sediments showing characteristic 985 syn-tectonic, wedge-shaped architectures in distributed fault-bounded basins (Fig. 10d). The 986 subsequent necking, hyperextension and proto-oceanic TS (Figs. 10c to 10a) have been little 987 investigated so far, but show diagnostic features reflecting their distinct structural and isostatic 988 evolution. The necking phase is characterized by a localization of extension simultaneous to 989 local uplift of a keystone and along hinge zones, and formation of exhumation faults at both 990 extremities, shortly followed by fast subsidence. As a consequence, the necking tract has an 991 unconformable base, accommodation is controlled by the interplay of detachment faults and 992 uplift/subsidence in disconnected and transient depocenters, and its top is conformable if 993 sedimentation rates are high. The hyperextension tract forms in a rapidly subsiding basin during 994 in-sequence stepping of extensional detachment faults towards the site of future breakup. As a 995 consequence, this tract is post-tectonic over the future proximal margins, the syn-tectonic 996 sequence is stepping ocean-wards on the lower plate but remains stationary over the location of 997 exhumation in the upper plate. Horizontal accommodation results from the formation of new 998 real estate and vertical accommodation from rapid subsidence. This combination of the 999 simultaneous creation of vertical and horizontal accommodation results in banana-shaped 1000 sequences often referred to as "sag" basins in the present-day hyperextended magma-poor rifted 1001 margins. The proto-oceanic TS is more complex, often sediment-starved, and includes syn-1002 tectonic magma emplacement. The most characteristic observation is that of flip-flop faults 1003 create highs and lows, which lows becoming highs during subsequent stages. This explains two

main observations: 1) detachment faults are truncated by younger high-angle faults, and 2) the
 occurrence of breccias and debris flows at the break away of younger faults, i.e., over highs.

1006 Link between deformation and the syn-rift stratigraphic record

1007 A key in controlling the way accommodation is created (i.e., horizontal vs. vertical) is the 1008 geometry of faults. This geometry depends on the bulk crustal/lithospheric rheology, which in 1009 turn controls the strain localization, and hence shape and width of crustal necking zones (Chenin 1010 et al., 2018b). However, stratigraphic architecture depends also on the availability of sediments 1011 and the relation between sedimentation and extension rates. In the Alpine system, sedimentation 1012 during early rifting was controlled by carbonates and thus not controlled by a significant 1013 siliciclasitc source. Locally, basins may have been disconnected and a local-derived siliciclastic source evolved (e.g., Grès Singuliers in the example of the Mont Blanc system; Fig. 6a). During 1014 hyperextension, gravitational processes resulted in the deposition of breccias, debris flows and 1015 1016 turbidites. In the case of the Adriatic margin, distal parts were not fed from the continent, and pelagic and hemipelagic sedimentation, together with reworking of exhumed mantle and 1017 magma emplacement, became the dominant depositional processes. It is important to mention 1018 1019 that the Alpine Tethys example is sediment starved and underfilled. The fill of a humid clastic 1020 run-off dominated basin could look very different as discussed in Part 2 by Chenin et al. (this 1021 volume).

1022 From a structural point of view, two main ways of accommodation creation can be envisaged. 1023 normal Either by listric, concave-upward faults or by concave-downward extraction/detachment faults (Wilson et al., 2001; Mohn et al., 2012; Petri et al., 2019). While 1024 the first fault type creates fault-bounded basins, the latter fault type results in the creation of 1025 1026 new real estate. In this case, basins become both deeper and wider with increasing extension, 1027 with syn-tectonic sediments directly overlying new real estate (Wilson et al., 2001; Gillard et 1028 al., 2015). It is also important to determine how faults are linked to local flexure and regional isostasy, which define not only the morphology of top basement, but also the relative timing 1029 between extension and the creation of accommodation. During the stretching phase 1030 1031 accommodation was created mainly by faults, whereas post-rift thermal subsidence was of 1032 minor importance. This is what can be seen in the stretching domain in the proximal margins of the Alpine Tethys. During the subsequent necking phase, the morphotectonic evolution was 1033 complex and controlled by the formation of a keystone (for a description see Chenin et al., 1034 1035 2019, 2020), but, on the scale of the rift system, it was symmetric. Examples of this stage are 1036 documented in the Mont Blanc and Briançonnais areas along the European margin, and in the 1037 Cusio-Biellese region on the Adriatic margin (Fig. 6). During the following hyperextension 1038 stage, however, the morphotectonic evolution of the two conjugate systems was very different. 1039 On the lower plate margin (northern Adria), accommodation was controlled proximaly 1040 (proximal/inner) by thermal subsidence while distally (distal/outer) it was controlled by the 1041 formation of new real estate between breakaway blocks and extensional allochthons (e.g., Epin 1042 & Manatschal, 2018) (Fig. 7). In contrast, the upper plate showed formation of mega-fault 1043 scarps, which were linked to the formation of prominent and long-lasting mega-breccias and 1044 gravitational systems that faced oceanward a domain of new real estate (see the 2 settings of 1045 type-2 basins in Fig. 5 of Masini et al., 2013). As a consequence, these breccias interfinger with 1046 deep marine sediments at their tips (see Fig. 9 in Ribes et al., 2019b). Some of the breccias may 1047 also have been deposited over exhumation faults and were moved away and were disconnected 1048 from their source on the conjugate margin (see Fig. 8 in Epin et al., 2019). Examples are the Bernina-Err systems or the lower plate and the Falknis-Tasna for the upper plate setting (Ribes et al., 2019b) (Fig. 7c). During the formation of the proto-oceanic domain, the system returned to a more symmetric state and detachment faults showed an interplay between exhumation and high-angle faulting (Manatschal et al., 2011). This deformation phase, which is observed in the Platta nappe (Epin et al., 2019), is reminiscent of that observed at slow spreading mid-ocean ridges (Sauter et al., 2013; Cannat et al., 2019).

1055 Syn-tectonic fluids and their link to rift evolution

1056 Little attention has been paid so far to fluids and their link to the rift evolution and realted synrift sediments. Pinto et al. (2015) and Incerpi et al. (2017, 2020) showed that the nature of fluids 1057 1058 was intimately linked to hydrothermal activity during Alpine Tethys rifting. Incerpi et al. (2020) 1059 showed that the fluid signature changed from the necking to the hyperextension phase. During 1060 the necking stage, marine-derived fluids interacted with crustal rocks resulting in Si-rich fluids. 1061 Pinto et al. (2015) showed that during the hyperextension phase, marine-derived fluids 1062 circulated along faults down into the exhuming mantle and ware channelled back to the seafloor 1063 along detachment faults, forming kilometre-scale hydrothermal cells. These fluids interacted with the serpentinizing mantle and transported mantle-derived V, Cr, Ni along faults back to 1064 the seafloor. This is well-documented by enrichment of fault rocks and the overlying syn-1065 1066 tectonic sediments in these mantle-derived elements (Pinto et al., 2015). Coupling the fluid history with the diagenetic evolution of the syn-rift sediments, as proposed by Incerpi et al. 1067 (2020), may not only enable us to define the depositional setting and the rift domain in which 1068 a sediment has been deposited, but also to use new techniques, such as U-Pb on cements to date 1069 the age of syn-tectonic sequences. Moreover, potential links between the widespread 1070 1071 development of siliceous sediments and organisms, i.e., radiolarite, and tectonic exhumation 1072 and related Si-rich fluids may exist (Pinto et al., 2017).

1073 ALONG STRIKE VARIABILITY OF THE ALPINE TETHYS RIFT 1074 SYSTEM

Our description of the Alpine Tethys rift system and of its evolution is mainly based on a few
building blocks (BBs), most of which are located in the central Piemonte segment of the Alpine
Tethys (Figs. 1a and 4). However, this 2D view underscores the non-cylindricity and 3D
complexity of the Alpine Tethys, which can be regarded from different scale perspectives.

1079 From a large-scale perspective, the Alpine Tethys is only one out of at least three rift systems,

1080 referred to as Meliata/Vardar/E-Mediterranean, Alpine Tethys, and Iberia/Pyrenees/Bay of 1081 *Biscay* (Fig. 1b). The spatial overlap of these multistage rift systems makes it difficult not only to determine the timing of rift onset in individual areas, in particular where such systems 1082 1083 overlap, but also to unravel the subsidence history, since the post-rift of one stage can 1084 correspond to the pre-rift of the next stage. An example is, for instance, the thick Triassic 1085 dolostones in the Adria and Brianconnais domains, which are syn- to post-rift with respect to the Meliata/Vardar, but pre-rift with respect to the Alpine Tethys (violet sediments in Fig. 10e). 1086 Other examples are the Cretaceous extensional systems that are linked to the Pyrenean phase 1087 1088 of rifting, which overlap Jurassic rift domains in the European margin (Tavani et al., 2018). At 1089 present, the partitioning of extension between these rift systems remains little constrained since 1090 no undisputed data exist on the width, rates, or the detailed kinematic movements of any of 1091 these interacting systems. Our preferred view is that the Alpine Tethys rifting initiated during 1092 the latest Triassic $(200 \pm 5 \text{ Ma})$ and stopped in the Late Jurassic time as a failed, approximately

1093 300 to 400 km-wide, proto-oceanic domain (Li et al. 2013).

1094 At the scale of the Alpine Tethys, three segments can be distinguished, the Ligurian, Piemonte 1095 and Valais basins (Figs. 1a and 4). Thermochronological and stratigraphic data suggest that 1096 these basins may have started to become well-defined structural entities during the 1097 Sinemurian/Pliensbachian (Fig. 4b), and may have merged into a unique, proto-oceanic or 1098 oceanic domain, which is referred to as the Alpine Tethys, during the Callovian/Bathonian 1099 (Baumgartner, 2013) (Fig. 4a). However, many questions remain open, especially about the 1100 southern Ligurian domain. To date, it remains unclear whether this basin had a Triassic 1101 precursor basin and if it was linked to the eastern Mediterranean, as suggested by its thick and locally deep Triassic sequences (Speranza et al., 2012). The Alpine Tethys rift system may have 1102 1103 had overstepping accommodation zones, similar to what has been proposed for the Cretaceous 1104 basins in the Pyrenean domain (Lescoutre & Manatschal, 2020). The formation of continental ribbons such as the Brianconnais, separating two V-shaped hyperextended domains that were 1105 1106 set up as overstepping accommodation zones and merged during breakup, may be a reasonable explanation. This hypothesis remains yet to be confirmed by field data. However, it is 1107 interesting to note that in the Biscay and Pyrenean domains, rift segment centres of 1108 1109 hyperextended basins are often completely reactivated (subducted). In contrast at rift segment 1110 boundaries rift structures remain preserved in the mountain belt. This has been explained by thrusts forming shortcuts to link one segment to another (Lescoutre & Manatschal, 2020; 1111 1112 Manatschal et al., 2021). This may explain why the best-preserved rift structures occur on both 1113 sides of the Peri-Adriatic system (e.g., Insubric line that is the boundary between an upper and 1114 a lower plate; Decarlis et al., 2017) or are linked to the Brianconnais block. In any case, 1115 whatever the actual architecture of the Alpine Tethys looked like, it was clearly not cylindrical. 1116 The relationships between the Ligurian and Piemonte segments of the rift system appear, in 1117 contrast, simpler and seem to coincide with the paleo-Insubric transfer system.

1118 The complex paleogeography of the former Alpine Tethys rift system is not very different from 1119 that observed at many Atlantic margins. The paleogeography of the Alpine Tethys rift system 1120 has important implications on how and where sediments were transported into the deep margins 1121 (e.g., Ribes et al., 2019b). The segmented paleogeography of the Alpine Tethys can partly 1122 explain why the Alpine terminology is so complex and the paleogeographic domains cannot be 1123 correlated along the Alps in a simple way. Thus, most of the controversies based on correlations 1124 between Alpine units and domains may be solved, or at least better defined, when the complex 1125 pre-Alpine paleogeography and segmentation are better understood.

1126 THE SYN-RIFT STRATIGRAPHIC ARCHITECTURE OF THE ALPINE 1127 TETHYS: AN OUTLOOK

1128 The Alps have been the origin of many ideas and concepts presently used not only in orogenic belts, but also at rifted margins (De Graciansky et al., 2011). Long before rifted margins were 1129 seismically imaged, Alpine geologists proposed that the sediments were deposited in large 1130 1131 basins, first called geosynclines, and later rift basins. Research over the past decades show that the Alps are not so much influenced by the subduction of an oceanic domain, but more by the 1132 reactivation of former rifted margins. Research on rifted margins has mainly been triggered in 1133 1134 the last years by the energy industry and the related progress in reflection seismic imaging and numerical modelling. However, the Alps have played a critical role in the latest development 1135 of understanding distal rifted margins with the discovery and description of the hereby 1136 1137 described "building blocks" / BBs, their integration in a margin template and the access of a data set and observations that are not accessible at present-day rifted margins. This enabled us 1138 1139 to develop a model to describe the tectono-stratigraphic evolution of a magma-poor rifted margin. A prerequisite for such a model is to integrate time into a spatial reconstruction. This 1140 1141 can be done by relying on two types of data. On one hand, petrological and thermochronological 1142 data provide insight into the PTt path of basement rocks. On the other hand, sedimentary 1143 deposits act as a tape recorder of the evolving deformation and depositional environments. Whenever timelines can be identified throughout the margin, they give insight into the 1144 migration of deformation through time along the margin (e.g., Ribes et al., 2019a). In addition, 1145 1146 with the development of the BB approach it was possible to build generic sections across margins. As each BB represents a "frozen" structural template with specific structural, 1147 stratigraphic, thermochronological and petrological characteristics, the comparison between the 1148 different BB characteristics provides insights into the temporal evolution of the entire rift 1149 1150 system. This methodology enabled Masini et al. (2013) and Ribes et al. (2019a) to demonstrate the migration of rift activity from the future proximal margins towards the future distal margins, 1151 and to point out the onset of rifting in the Alpine Tethys domain, the crucial moment of necking, 1152 1153 and the timing of first magma-production in the exhumed domain. Moreover, it allowed them 1154 to identify different rift phases, and to define rift domains and the specific time periods during 1155 which they formed.

1156 However, the study of rifted margins worldwide, in particular of their distal parts, is notoriously limited by the lack data. While many high-resolution 3D seismic blocks of distal margins 1157 became recently available to researchers, and although numerical modelling is able to reproduce 1158 some of the key rift structures in 2D and/or 3D, the access to samples from these domains 1159 remains the biggest issue. Deep-sea drilling is expensive and remains exceptional; where 1160 available, it is generally restricted to structural highs, rarely transecting deep depocenters and/or 1161 penetrating the underlying basement. Therefore, a major asset for research on rifted margins in 1162 the Alps is the possibility to put specific outcrops into the framework of a present-day rifted 1163 margin, to further calibrate the new models and to make predictions of how the new concepts 1164 can be used to make projections from well calibrated proximal to undrilled distal domains. 1165 However, there are also limitations to the extent the Alpine Tethys can be used to compare with 1166 1167 other margins. Future research will need to better define the 3D spatial framework and temporal 1168 development of rifting processes. This includes the semi-quantitative analysis of vertical and horizontal movements during rifting, the characterization of the successive deformation events, 1169 1170 and the recognition of related depositional systems. Part II of this review (Chenin et al., this 1171 volume) will build on observations and concept derived from the Alps to propose a more 1172 generic model that will then be tested/discussed using global examples of present-day rifted 1173 margins.

1174 **AKNOWLEDGMENTS**

1175 The authors are grateful to C.A.L. Jackson, I. Sharp, A. Pfiffner and S. Tavani for 1176 thorough and very constructive reviews that helped improving the manuscript. We also 1177 thank Editor K. Gallagher for handling both the present manuscript and its companion. 1178 Moreover, we would like to thank all PhD students, Post Docs and colleagues, too 1179 numerous to name all, for the discussions and debates through the last 25 years on 1180 the Alps and its pre-Alpine evolution.

1181

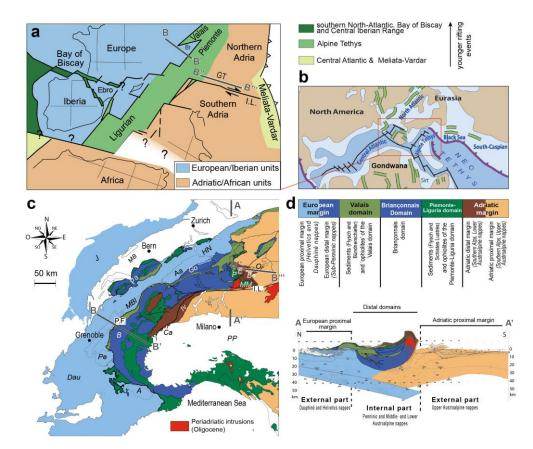
1182 Author contributions:

Gianreto Manatschal: Writing – original draft, Conceptualization, Investigation,
 Funding acquisition

Pauline Chenin: Writing – review & editing, Conceptualization, Investigation
 Jean-François Ghienne: Writing – review & editing, Conceptualization, Investigation
 Charlotte Ribes: Writing – review & editing, Conceptualization, Investigation


- 1188 Emmanuel Masini: Writing review & editing, Conceptualization, Investigation
- 1188 Entimatuel Mastri. Writing review & editing, Conceptualization, inves 1189
- 1190
- 1191 Data Availability Statement:
- 1192 Data sharing is not applicable to this article as no new data were created or analyzed
- in this study.

1194 FIGURE CAPTIONS



1195

1196 (a) Schematic paleogeographic map of the Tethys – Atlantic domain during Early **Fig. 1**. Cretaceous showing three main rift-systems (Meliata-Vardar; Alpine Tethys (Liguria, 1197 Piemonte, Valais); and southern North Atlantic with the Bay of Biscay-Pyrenean and 1198 1199 Central Iberian Range) and surrounding major plates (Africa and Europe) and microplates (Iberia, Ebro, Southern Adria and Northern Adria) (modified after 1200 Manatschal and Müntener, 2009). (b) Paleogeographic map of the western Tethys and 1201 Central and North Atlantic system during Early Cretaceous (modified after Frizon de 1202 1203 Lamotte et al., 2015). The red box shows the outline of the area shown in Fig. 1a. (c) 1204 Tectonic map of the Alps in Western Europe showing the distribution of the main paleogeographic rift domains of the Alpine Tethys in the Alpine orogen (modified 1205 after Schmid et al., 2004). (d) Interpretation of the NFP 20 seismic section across the 1206 Central Alps showing the position of the main paleogeographic rift domains in the 1207 Alpine section (modified after Schmid et al., 1996). For location of the section A-A' 1208 see (c). The B–B' and the B''–B''' transects correspond to sections across the former 1209 1210 European margin and the Grischun transect (GT) across the northern Adria margin that will be presented in Figs. 3, 9 and 10. Note that these two transects are not conjugate 1211 1212 margins but are interpreted to belong both to the Piemonte rift segment. Abbreviations used in Fig. 1: A: Argentera Massif, Aa: Aar Massif, B: Brianconnais Nappes, Be: 1213 Bernina Ca: Canavese Nappe, Dau: Dauphiné Nappes, E: Err Nappe, Go: Gotthard 1214 Massif, HN: Helevetic Nappes, Iv: Ivrea, J: Jura, MB: Molasse Basin, MBI: Mont 1215 Blanc Massif, MM: Malenco-Margna Nappes, Or: Ortler Nappe, P: Platta Nappe, Pa: 1216 Prealps, Pe: Pelvoux Massif, PP: Po Plain. 1217



1219 Evolution of concepts and important players of the "Alpine Tethys": (a) Eduard Suess **Fig. 2:** 1220 was among the first to recognize the existence of former basins in the Alpine domain, 1221 which he named Tethys; figure from Suess (1875). (b) Gustave Steinmann was among 1222 the first to recognize and map the serpentinized peridotite-"diabase"-radiolarite association (the Steinmann trinity) throughout the Alps and to interpret it as a remnant 1223 of a fossil deep ocean floor; figure from Coleman (1977). (c) Emile Argand was among 1224 1225 the first to propose detailed tectonic and paleogeographic restorations by applying a mobilistic view to the Alpine system; figure from Argand (1916). (d) Piero Elter was 1226 the first who suggested mantle exhumation and therefore the magma-poor nature of 1227 1228 the Alpine Tethys; figure from Decandia and Elter (1972). (e) Marcel Lemoine was at 1229 the forefront of the present-day interpretation of the Alpine Tethys as a magma-poor, polyphase rifted margin; figure from Lemoine et al. (1987). 1230

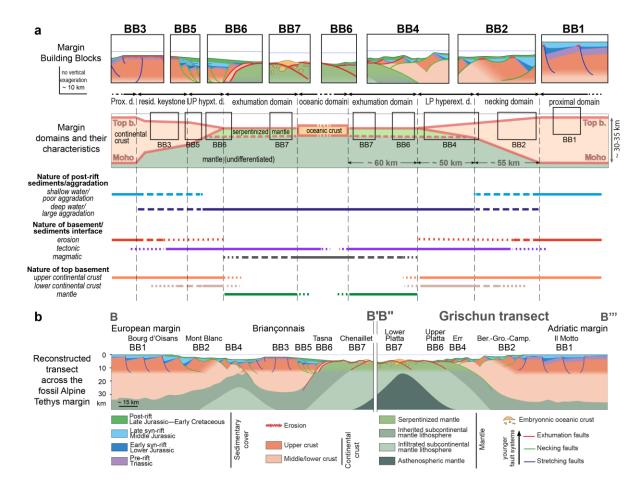
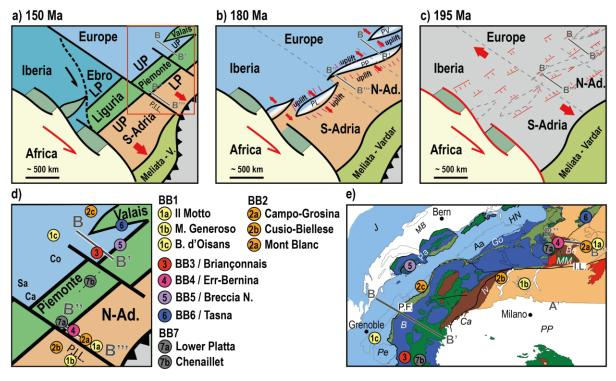
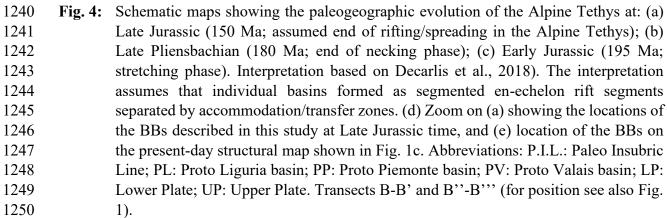
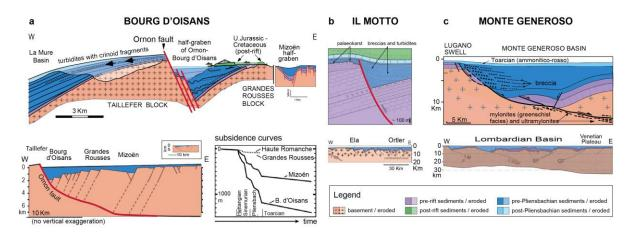


Fig. 3: The Building Block (BB) concept applied to the Alpine Tethys margins: (a) Schematic section across a conjugate magma-poor rifted margin pair and location of the building blocks (BB) (see text for details). The nature of top basement, post-rift sediments, and of their interface vary across the margin and is diagnostic to define rift domains (see Tugend et al., 2014). b) Synthetic reconstruction of a composite transect across the Alpine Tethys rift system (see Fig. 1 for location of B–B' and B''–B''' transects) and location of BBs and projected position of type localities.



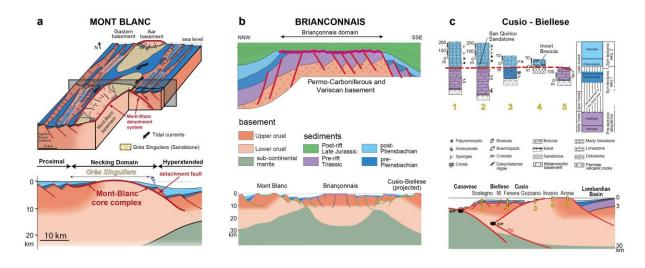






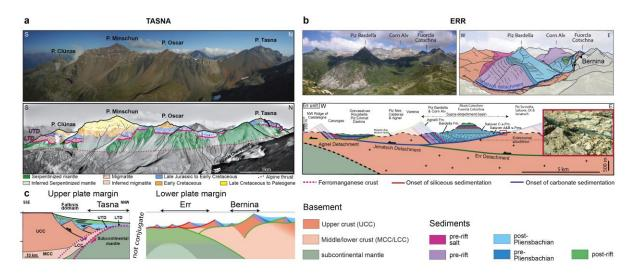
1253 Examples of BB1 exposed in the Alps documenting the stretching stage observed in Fig. 5: 1254 the proximal Alpine Tethys margins: (a) the Bourg d'Oisans Basin in the proximal 1255 European margin (modified after Chevalier, 2002 and De Graciansky et al., 2012); (b) Il Motto Basin in the Upper Austroalpine Ortler Nappe near Livigno in northern Italy 1256 1257 belonging to the former northern Adria proximal margin (modified after Eberli, 1988 1258 and De Graciansky et al., 2012); and (c) the Monte Generoso Basin in the Southern 1259 Alps belonging to the former southern Adria margin (modified after Bertotti et al., 1260 1993 and De Graciansky et al., 2012).

1252



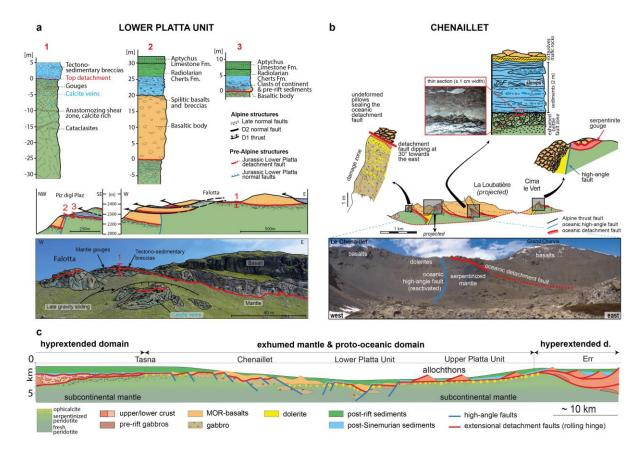
1262

1263 Examples of BB2 and BB3 exposed in the Alps documenting the necking stage **Fig. 6:** observed at the transition between the proximal and distal Alpine Tethys margins and 1264 1265 the future distal part before onset of hyperextension: (a) Mont Blanc core complex representing a remnant of the European necking domain (modified after Ribes et al., 1266 1267 2020a); (b) the Briançonnais domain representing the future distal European margin characterized by a major necking unconformity (modified after De Graciansky et al., 1268 2012); (c) The Cusio – Biellese domain showing the stratigraphic record of the 1269 southern Adria necking domain (modified after Beltrando et al., 2015 and Decarlis et 1270 1271 al., 2018).





Examples of BB4, BB5 and BB6 exposed in the Alps documenting the hyperextension 1273 **Fig. 7:** and early mantle exhumation stage observed in the distal Alpine Tethys margins: (a) 1274 1275 Tasna exposed in the Tasna Nappe in the Engadin Window north of Scuol (SE 1276 Switzerland) and representing the most distal European/Brianconnais margin (modified after Ribes et al., 2020b) (UTD: Upper Tasna Detachment; LTD: Lower 1277 Tasna Detachment); (b) Err exposed in the Lower Austroalpine Err Nappe in SE 1278 1279 Switzerland showing the Bardella extensional allochthon at the Julier Pass; photograph on the lower right corner shows the onlap of syn-tectonic sandstones onlapping onto 1280 the detachment surface indicated by the black colored fault gouges; modified after 1281 Epin & Manatschal (2018) and Ribes et al. (2019a). 1282





1285 Examples of BB7 exposed in the Alpes documenting early seafloor spreading (proto-**Fig. 8:** 1286 oceanic crust) of the Alpine Tethys: (a) the Lower Platta Unit exposed in the Val Surses in SE Switzerland (modified after Epin et al., 2019); (b) Chanaillet Ophiolite 1287 exposed near Briançon along the French/Italian border in the Western Alps (modified 1288 after Manatschal et al., 2011); (c) section across the Ocean Continent Transition of the 1289 1290 Alpine Tethys showing the transition from hyperextended crust to exhumed mantle 1291 and then to proto-oceanic crust (modified after Manatschal & Müntener, 2009). 1292 Section (c) shows localities in (a) and (b).



1294

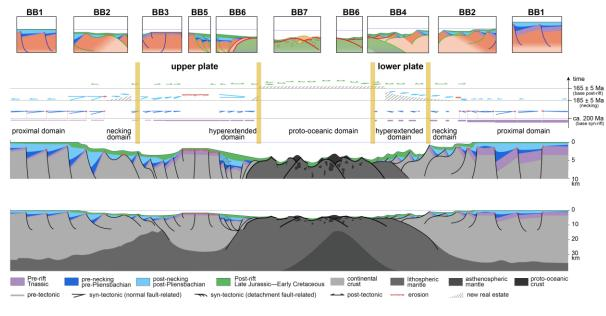


Fig. 9: Section across the Alpine Tethys corresponding to transects introduced in Fig. 3 (for
 location see Figs. 1 and 4). The section highlights the stratigraphic architecture of the
 Alpine Tethys margins across the central Piemonte segment and document the syntectonic evolution in the overlying Wheeler diagram (for details see text).

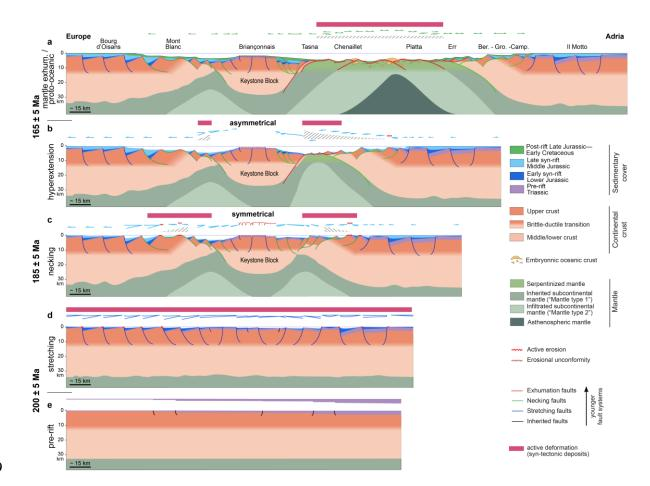


Fig. 10: Main phases of the Alpine Tethys rift evolution: (a) mantle exhumation phase and embryonic seafloor spreading (formation of proto-oceanic crust); (b) hyperextension phase; (c) necking phase; (d) stretching phase; (e) initial stage. See text for a detailed description of the evolution.

	BB1	BB2	BB3	BB4	BB5	BB6	BB7
rift domain	proximal (stretching)	necking	necking (residual keystone)	hyperextended (lower plate)	hyperextended (upper plate)	exhumed	proto-oceanic
type basement	upper continental crust	upper/middle continental crust	upper continental crust	upper/lower continental crust	upper/lower continental crust	exhumed mantle	exhumed mantle/magma
fault-types	high-angle faults	high/low-angle faults	high-angle faults	high/low-angle faults	high/low-angle faults	high/low-angle faults	high/low-angle faults
bathymetry (during formation)	shallow/subareal	shallow/subareal	shallow/subareal	deep/subsiding	deep/subsiding	deep/subsiding	deep/subsiding
type locality (see Fig. 4d & e)	II Motto / Generoso / Bourg d'Oisans)	Campo-Grosina/ Mont Blanc/Cusio- Biellese	Fond Froid – Lac de l'Ascension (Briançonnais)	Err & Bernina	Breccia Nappe	Tasna OCT	Lower Platta / Chenaillet
key reference	Eberli 1988 Ribes et al. 2019a	Mohn et al. 2012 Ribes et al. 2020a	Claudel & Dumont, 1999	Masini et al., 2012 Epin & Manatschal, 2018	Escher et al. 1993 Steffen et al. 1993	Ribes et al. 2020b	Epin et al. 2019, Manatschal et al. 2011

1307 Table 1: Overview of Building Blocks defined for the Alpine Tethys

1308**References:**

- Amann, M., Ulrich, M., Manatschal, G., Pelt, E., Epin, M.E., Autin, J., Sauter, D., 2020. Geochemical
 characteristics of basalts related to incipient oceanization: The example from the Alpine-Tethys
 OCTs. Terra Nov. 32, 75–88. https://doi.org/10.1111/ter.12438
- 1312Angrand, P., Mouthereau, F., Masini, E., Asti, R., 2020. A reconstruction of Iberia accounting for1313Western Tethys-North Atlantic kinematics since the late-Permian-Triassic. Solid Earth 11, 1313–13141332. https://doi.org/10.5194/se-11-1313-2020
- 1315 Argand, E., 1916. Sur l'arc des Alpes occidentales. Bridel, G.
- Badoux, H., & Mercanton, C. H. (1962). Essai sur l'évolution tectonique des Préalpes médianes du
 Chablais. Birkhäuser.
- Barboza, S.A., Bergantz, G.W., Brown, M., 1999. Regional granulite facies metamorphism in the lvrea
 zone: Is the Mafic Complex the smoking gun or a red herring? Geology 27, 447–450.
 https://doi.org/10.1130/0091-7613(1999)027<0447:rgfmit>2.3.co;2
- Barfety, J. C. (1985). Le Jurassique dauphinois entre Durance et Rhône: étude stratigraphique et géodynamique; évolution d'une portion de la marge nord téthysienne (Alpes occidentales françaises) (Doctoral dissertation, Université Scientifique et Médicale de Grenoble).
- 1324Barnett-Moore, N., Hosseinpour, M., Maus, S., 2016. Assessing discrepancies between previous plate1325kinematic models of Mesozoic Iberia and their constraints. Tectonics 35, 1843–1862.1326https://doi.org/10.1002/2015TC004019
- Baumgartner, P.O., 2013. Mesozoic radiolarites accumulation as a function of sea surface fertility on
 Tethyan margins and in ocean basins. Sedimentology 60, 292–318.
 https://doi.org/10.1111/sed.12022
- Beltrando, M., Compagnoni, R., Ferrando, S., Mohn, G., Frasca, G., Odasso, N., ... & Beltrando, M.
 (2014). Crustal thinning and mantle exhumation in the Levone area (Southern Canavese Zone, Western Alps). A Field Guide Across the Margins of Alpine Tethys, Journal of the Virtual Explorer, Electronic Edition, 48.
- Beltrando, M., Stockli, D.F., Decarlis, A., Manatschal, G., 2015. A crustal-scale view at rift localization
 along the fossil Adriatic margin of the Alpine Tethys preserved in NW Italy. Tectonics 34, 1927–
 1951. https://doi.org/10.1002/2015TC003973
- Bernoulli, D., 1964. Zur Geologie des Monte Generoso (Lombardische Alpen): ein Beitrag zur
 Kenntnis der südalpinen Sedimente.
- 1339Berra, F., Galli, M. T., Reghellin, F., Torricelli, S., & Fantoni, R. (2009). Stratigraphic evolution of the
Triassic–Jurassic succession in the Western Southern Alps (Italy): the record of the two-stage

- rifting on the distal passive margin of Adria. Basin Research, 21(3), 335-353.
- 1342Bertotti, G., 1991. Early Mesozoic extension and Alpine shortening in the western Southern Alps: The
geology of the area between Lugano and Menaggio (Lombardy, Northern Italy). Mem. Soc. Geol.
Padova 43, 17–123.
- Bertotti, G., Picotti, V., Bernoulli, D., & Castellarin, A. (1993). From rifting to drifting: tectonic evolution
 of the South-Alpine upper crust from the Triassic to the Early Cretaceous. Sedimentary Geology,
 86(1-2), 53-76.
- Bertrand, M., 1884. Rapports de structure des Alpes de Glaris et du bassin houiller du Nord. Bull. la
 Société Géologique Fr. 3, 318–330.
- Bill, M., O'Dogherty, L., Guex, J., Baumgartner, P. O., & Masson, H. (2001). Radiolarite ages in
 Alpine-Mediterranean ophiolites: Constraints on the oceanic spreading and the Tethys-Atlantic
 connection. GSA Bulletin, 113(1), 129-143.
- Boillot, G., Recq, M., Winterer, E.L., Meyer, A.W., Applegate, J., Baltuck, M., Bergen, J.A., Comas, M.C., Davies, T.A., Dunham, K., Evans, C.A., Girardeau, J., Goldberg, G., Haggerty, J., Jansa, L.F., Johnson, J.A., Kasahara, J., Loreau, J.P., Luna-Sierra, E., Moullade, M., Ogg, J., Sarti, M., Thurow, J., Williamson, M., 1987. Tectonic denudation of the upper mantle along passive margins: a model based on drilling results (ODP leg 103, western Galicia margin, Spain).
 Tectonophysics 132, 335–342. https://doi.org/10.1016/0040-1951(87)90352-0
- Bonin, B., Azzouni-Sekkal, A., Bussy, F., Ferrag, S., 1998. Alkali-calcic and alkaline post-orogenic
 (PO) granite magmatism: Petrologic constraints and geodynamic settings. Lithos 45, 45–70. https://doi.org/10.1016/S0024-4937(98)00025-5
- Cannat, M., Sauter, D., Lavier, L., Bickert, M., Momoh, E., Leroy, S., 2019. On spreading modes and magma supply at slow and ultraslow mid-ocean ridges. Earth Planet. Sci. Lett. 519, 223–233. https://doi.org/10.1016/j.epsl.2019.05.012
- Chenin, P., Manatschal, G., Decarlis, A., Schmalholz, S.M., Duretz, T., Beltrando, M., 2019. Emersion of distal domains in advanced stages of continental rifting explained by asynchronous crust and mantle necking. Geochemistry, Geophys. Geosystems 2019GC008357.
 https://doi.org/10.1029/2019GC008357
- Chenin, P., Manatschal, G., Picazo, S., Müntener, O., Karner, G.D., Johnson, C., Ulrich, M., 2017.
 Influence of the architecture of magma-poor hyperextended rifted margins on orogens produced
 by the closure of narrow versus wide oceans. Geosphere 13, 1–18.
 https://doi.org/10.1130/GES01363.1
- Chenin, P., Picazo, S., Jammes, S., Manatschal, G., Müntener, O., Karner, G., 2018a. Potential role of
 lithospheric mantle composition in the Wilson cycle: a North Atlantic perspective, in: WILSON,
 R.W., HOUSEMAN, G.A., MCCAFFREY, K.J.W., DORÉ, A.G., BUITER, S.J.H. (Eds.), Fifty
 Years of the Wilson Cycle Concept in Plate Tectonics. Geological Society, London, Special
 Publications, 470. https://doi.org/10.1144/SP470.10

- Chenin, P., Schmalholz, S.M., Manatschal, G., Duretz, T., 2020. Impact of crust–mantle mechanical coupling on the topographic and thermal evolutions during the necking phase of 'magma-poor' and 'sediment-starved' rift systems: A numerical modeling study. Tectonophysics 228472.
 https://doi.org/10.1016/j.tecto.2020.228472
- Chenin, P., Schmalholz, S.M., Manatschal, G., Karner, G.D., 2018b. Necking of the lithosphere: A
 reappraisal of basic concepts with thermo-mechanical numerical modeling. J. Geophys. Res.
 Solid Earth 123, 5279–5299. https://doi.org/10.1029/2017JB014155
- 1385 Chessex, R.: La g6ologie de la haute vallée d'Abondance, Haute-Savoie, France. -- Ecl. Geol. Helv.,
 52, p. 295, 1959.
- 1387
 1388
 1388
 1389
 1389
 1390
 Chevalier, F. (2002). Vitesse et cyclicité de fonctionnement des failles normales de rift: implication sur le remplissage stratigraphique des bassins et sur les modalités d'extension d'une marge passive fossile: aplication au demi-graben liasique de Bourg-d'Oisans (Alpes occidentales, France)
 (Doctoral dissertation, Université de Bourgogne).
- Chevalier, F., Guiraud, M., Garcia, J. P., Dommergues, J. L., Quesne, D., Allemand, P., & Dumont, T.
 (2003). Calculating the long-term displacement rates of a normal fault from the high-resolution stratigraphic record (early Tethyan rifting, French Alps). Terra Nova, 15(6), 410-416.
- Claudel, M.E., Dumont, T., 1999. A record of multistage continental break-up on the Briançonnais
 marginal plateau (Western Alps): Early and Middle-Late Jurassic rifting. Eclogae Geol. Helv. 92,
 45–61.
- Coleman, R.G., 1977. Ophiolites. Ancient oceanic lithosphere. Springer-Verlag, Berlin, Heidelberg,
 New York.Coltat, R., Branquet, Y., Gautier, P., Campos Rodriguez, H., Poujol, M., Pelleter, E., ...
 Boulvais, P. (2019a). Unravelling the root zone of ultramafic-hosted black smokers-like
 hydrothermalism from an Alpine analog. Terra Nova, 31(6), 549-561.
- Coltat, R., Boulvais, P., Branquet, Y., Collot, J., Epin, M. E., & Manatschal, G. (2019b). Syntectonic
 carbonation during synmagmatic mantle exhumation at an ocean-continent transition. Geology,
 47(2), 183-186.
- Coltat, R., Branquet, Y., Gautier, P., Boulvais, P., & Manatschal, G. (2020). The nature of the interface
 between basalts and serpentinized mantle in oceanic domains: Insights from a geological section
 in the Alps. Tectonophysics, 797, 228646.
- 1407Conti, P., Manatschal, G., & Pfister, M. (1994). Synrift sedimentation, Jurassic and Alpine tectonics in
the central Ortler nappe (Eastern Alps, Italy). Eclogae Geologicae Helvetiae, 87(1), 63-90.
- Costamagna, L. G. (2016). The Middle Jurassic Alpine Tethyan unconformity and the Eastern
 Sardinia–Corsica Jurassic high: A sedimentary and regional analysis. Journal of Iberian Geology,
 42(3), 311–334.Debelmas, J., 1955. Les zones subbriançonnaise et brianconnaise occidentale
 entre Vallouise et Guillestre (Hautes-Alpes).
- 1413 Decandia, F.A., Elter, P., 1969. Riflessioni sul problema delle ofioliti nell'Appennino settentrionale
 1414 (nota preliminare). Atti della Soc. Toscana di Sci. Nat.

- 1415 Decandia, F. A., & Elter, P. (1972). La" zona" ofiolitifera del Bracco nel settore compreso fra Levanto e
 1416 la Val Gravena (Apennino ligure). Società Geologica Italiana Bulletin, 11, 37-64.
- 1417 Decarlis, A., & Lualdi, A. (2008). Late Triassic-early Jurassic paleokarst from the Ligurian Alps and its
 geological significance (Siderolitico Auct., Ligurian Briançonnais domain). Swiss Journal of
 Geosciences, 101(3), 579-593.
- Decarlis, A., Manatschal, G., Haupert, I., & Masini, E. (2015). The tectono-stratigraphic evolution of
 distal, hyper-extended magma-poor conjugate rifted margins: Examples from the Alpine Tethys
 and Newfoundland–Iberia. Marine and Petroleum Geology, 68, 54-72.
- Decarlis, A., Beltrando, M., Manatschal, G., Ferrando, S., Carosi, R., 2017. Architecture of the Distal
 Piedmont-Ligurian Rifted Margin in NW Italy: Hints for a Flip of the Rift System Polarity.
 Tectonics 36, 2388–2406. https://doi.org/10.1002/2017TC004561
- Decarlis, A., Gillard, M., Tribuzio, R., Epin, M.E., Manatschal, G., 2018. Breaking up continents at magma-poor rifted margins: a seismic vs. outcrop perspective. J. Geol. Soc. London. jgs2018-041.
- 1429 De Graciansky, P. C., Roberts, D. G., & Tricart, P. (2011). The Western Alps, from rift to passive 1430 margin to orogenic belt: an integrated geoscience overview. Elsevier.
- 1431 Desmurs, L., Manatschal, G., & Bernoulli, D. (2001). The Steinmann Trinity revisited: mantle
 1432 exhumation and magmatism along an ocean-continent transition: the Platta nappe, eastern
 1433 Switzerland. Geological Society, London, Special Publications, 187(1), 235-266.
- Desmurs, L., Müntener, O., & Manatschal, G. (2002). Onset of magmatic accretion within a magmapoor rifted margin: a case study from the Platta ocean-continent transition, eastern Switzerland.
 Contributions to Mineralogy and Petrology, 144(3), 365-382.
- 1437 Dietrich, V. J. (1969). Die Ophiolithe des Oberhalbsteins (Graubünden) und das Ophiolithmaterial der
 ostschweizerischen Molasseablagerungen: ein petrographischer Vergleich (Doctoral dissertation,
 ETH Zurich).
- 1440 Dietrich, V., 1970. Die Stratigraphie der Platta-Decke: Fazielle Zusammenhänge zwischen
 1441 Oberpenninikum und Unterostalpin. Geologisches Institut der Eidg. Technischen Hochschule
 1442 und der Universität Zürich.
- Eberli G. P. (1985) Die jurassischen Sedimente in den ostalpinen Decken Graubündens. Dissertation.
 ETH Zurich, Zurich
- 1445Eberli, G. P. (1987). Carbonate turbidite sequences deposited in rift-basins of the Jurassic Tethys1446Ocean (eastern Alps, Switzerland). Sedimentology, 34(3), 363-388.
- Eberli, G.P., 1988. The evolution of the southern continental margin of the Jurassic Tethys Ocen as
 recorded in the Allgäu Formation of the Austroalpine Nappes of Graubünden (Switzerland).
 Eclogae Geol. Helv. 81, 175--214.

- Epin, M.-E., Manatschal, G., Amann, M., Ribes, C., Clausse, A., Guffon, T., Lescanne, M., 2019.
 Polyphase tectono-magmatic evolution during mantle exhumation in an ultra-distal, magma-poor rift domain: example of the fossil Platta ophiolite, SE Switzerland. Int. J. Earth Sci. https://doi.org/10.1007/s00531-019-01772-0
- Epin, M.E., Manatschal, G., 2018. Three-dimensional architecture, structural evolution, and role of
 inheritance controlling detachment faulting at a hyperextended distal margin: the example of the
 Err detachment system (SE Switzerland). Tectonics 37, 4494–4514.
 https://doi.org/10.1029/2018TC005125
- Epin, M.E., Manatschal, G., Amann, M., 2017. Defining diagnostic criteria to describe the role of rift
 inheritance in collisional orogens: the case of the Err-Platta nappes (Switzerland). Swiss J.
 Geosci. 110, 419–438. https://doi.org/10.1007/s00015-017-0271-6
- Escher, A., Masson, H., & Steck, A. (1993). Nappe geometry in the western Swiss Alps. Journal of structural Geology, 15(3-5), 501-509.
- Ferrando, S., Bernoulli, D., & Compagnoni, R. (2004). The Canavese zone (internal Western Alps): a
 distal margin of Adria. Schweizerische Mineralogische und Petrographische Mitteilungen, 84(1-20).
- 1466Finger, W. (1978). Die zone von Samaden (unterostalpine Decken, Graubünden) und ihre
jurassischen Brekzien (Doctoral dissertation, ETH Zurich).
- Flament, N; Gurnis, M., and Muller, R.D, (2013). A review of observations and models of dynamic topography. Lithosphere 2013;; 5 (2): 189–210. doi: https://doi.org/10.1130/L245.1
- Florineth, D., Froitzheim, N., 1994. Transition from continental to oceanic basement in the Tasna
 Nappe: evidence for Early Cretaceous opening of the Valais Ocean. Schweiz. Miner. Petrogr.
 Mitt. 74, 437–448.
- 1473Frisch, W., 1979. Tectonic progradation and plate tectonic evolution of the Alps. Tectonophysics 60,1474121–139. https://doi.org/10.1016/0040-1951(79)90155-0
- Frizon de Lamotte, D., Fourdan, B., Leleu, S., Leparmentier, F., Clarens, P., 2015. Style of rifting and
 the stages of Pangea breakup. Tectonics 34, 1–21.
 https://doi.org/10.1002/2014TC003760.Received
- 1478Froitzheim, N. (1988). Synsedimentary and synorogenic normal faults within a thrust sheet of the1479Eastern Alps (Ortler zone, Graubünden, Switzerland). Eclogae Geologicae Helvetiae, 81(3), 593-1480610.
- 1481Froitzheim, N., Eberli, G.P., 1990. Extensional detachment faulting in the evolution of a Tethys passive
continental margin, Eastern Alps, Switzerland. Geol. Soc. Am. Bull. 102, 1297–1308.
https://doi.org/10.1130/0016-7606(1990)102
- 1484 Froitzheim, N., Manatschal, G., 1996. Kinematics of Jurassic rifting, mantle exhumation, and passive-

- margin formation in the Austroalpine and Penninic nappes (eastern Switzerland). Bull. Geol. Soc.
 Am. 108, 1120–1133. https://doi.org/10.1130/0016-7606(1996)108<1120:KOJRME>2.3.CO;2
- Furrer H (1985) Field Workshop on Triassic and Jurassic Sediments in the Eastern Alps of
 Switzerland: 25th.-29th. August 1985: Guide Book. Geologisches Institut ETH-Zürich, Zurich
- 1489 Gawthorpe, R.L., Leeder, M.R., 2000. Tectono-sedimentary evolution of active extensional basins. 1490 Basin Res. 12, 195–218, https://doi.org/10.1111/i.1365-2117.2000.00121.xGupta, S., Cowie, P. 1491 A., Dawers, N. H., Underhill, J. R. (1998); A mechanism to explain rift-basin subsidence and 1492 stratigraphic patterns through fault-array evolution. Geology 26 (7): 595-598. doi: 1493 https://doi.org/10.1130/0091-7613(1998)026<0595:AMTERB>2.3.CO:2Handy, M.R., M. Schmid, 1494 S., Bousquet, R., Kissling, E., Bernoulli, D., 2010. Reconciling plate-tectonic reconstructions of 1495 Alpine Tethys with the geological-geophysical record of spreading and subduction in the Alps. 1496 Earth-Science Rev. 102, 121-158. https://doi.org/10.1016/j.earscirev.2010.06.002
- Haug, E. (1892). Sur la continuation vers le sud des plis de la Dent du Midi. Bull. Soc. géol. Fr., (3),
 20, p. CLXXXIV-CLXXXIX, séance du 19 décembre 1892, avec remarque de M. Bertrand.
- Haug, E., 1909. Les géosynclinaux de la chaîne des Alpes pendant les temps secondaires. Gauthier Villars.
- Haupert, I., Manatschal, G., Decarlis, A., Unternehr, P., 2016. Upper-plate magma-poor rifted margins:
 stratigraphic architecture and structural evolution. Mar. Pet. Geol. 69, 241–261.
 https://doi.org/10.1016/j.marpetgeo.2015.10.020
- Hendry, H. E. (1972). Breccias deposited by mass flow in the Breccia Nappe of the French pre-Alps.
 Sedimentology, 18(3-4), 277-292.
- Hermann, J., Müntener, O., Trommsdorff, V., Hansmann, W., Piccardo, G.B., 1997. Fossil crust-tomantle transition, Val Malenco (Italian Alps). J. Geophys. Res. 102, 20123.
 https://doi.org/10.1029/97JB01510
- 1509 Hsü, K.J., Briegel, U., 1991. Geologie der Schweiz. Switzerland.
- Incerpi, N., Martire, L., Manatschal, G., Bernasconi, S.M., 2017. Evidence of hydrothermal fluid flow in a hyperextended rifted margin: the case study of the Err nappe (SE Switzerland). Swiss J.
 Geosci. 110, 439–456. https://doi.org/10.1007/s00015-016-0235-2
- Incerpi, N., Martire, L., Manatschal, G., Bernasconi, S.M., Gerdes, A., Czuppon, G., Palcsu, L.,
 Karner, G.D., Johnson, C.A., Figueredo, P.H., 2020. Hydrothermal fluid flow associated to the
 extensional evolution of the Adriatic rifted margin: Insights from the pre- to post-rift sedimentary
 sequence (SE Switzerland, N Italy). Basin Res. 32, 91–115. https://doi.org/10.1111/bre.12370
- Jagoutz, O., Müntener, O., Manatschal, G., Rubatto, D., Péron-Pinvidic, G., Turrin, B.D., Villa, I.M.,
 2007. The rift-to-drift transition in the North Atlantic: A stuttering start of the MORB machine?
 Geology 35, 1087–1090. https://doi.org/10.1130/G23613A.1

- 1520Kaczmarek, M.-A., Müntener, O., 2008. Juxtaposition of Melt Impregnation and High-Temperature1521Shear Zones in the Upper Mantle; Field and Petrological Constraints from the Lanzo Peridotite1522(Northern Italy). J. Petrol. 49, 2187–2220. https://doi.org/10.1093/petrology/egn065
- 1523 Kilian, W., 1891. Sur quelques Céphalopodes nouveaux ou peu connus de la période secondaire.
- Lagabrielle, Y., & Cannat, M. (1990). Alpine Jurassic ophiolites resemble the modern central Atlantic basement. Geology, 18(4), 319-322.
- Lagabrielle, Y., 1994. Ophiolites of the southwestern Alps and the structure of the Tethyan oceanic
 lithosphere. Ofioliti 19, 413–434.
- Lagabrielle, Y., Vitale Brovarone, A., Ildefonse, B., 2015. Fossil oceanic core complexes recognized in the blueschist metaophiolites of Western Alps and Corsica. Earth-Science Rev. https://doi.org/10.1016/j.earscirev.2014.11.004
- Landry ,P. (1978): Données nouvelles sur la couverture sédimentaire des massifs cristallins externes
 au Sud du Mont-Blanc. -Géol. alp. (Grenoble) 54, 83-112.
- Lavier, L.L., Manatschal, G., 2006. A mechanism to thin the continental lithosphere at magma-poor margins. Nature 440, 324–328. https://doi.org/10.1038/nature04608
- Le Breton, E., Brune, S., Ustaszewski, K., Zahirovic, S., Seton, M., & Müller, R. D. (2020). Kinematics
 and extent of the Piemont-Liguria Basin–implications for subduction processes in the Alps. Solid
 Earth Discussions, 1-42.
- Lemoine, M., 1961. La marge externe de la fosse piémontaise dans les Alpes occidentales. Rev.
 Géogr. phys. Géol. dyn 2, 163–180.
- Lemoine, M. (1967). Brèches sédimentaires marines à la frontière entre les domaines briançonnais et piémontais dans les Alpes occidentales. Geologische Rundschau, 56(1), 320-335.
- Lemoine, M., Bas, T., Arnaud-Vanneau, A., Arnaud, H., Dumont, T., Gidon, M., Bourbon, M., de
 Graciansky, P.C., Rudkiewicz, J.L., Megard-Galli, J., Tricart, P., 1986. The continental margin of
 the Mesozoic Tethys in the Western Alps. Mar. Pet. Geol. 3, 179–199.
 https://doi.org/10.1016/0264-8172(86)90044-9
- Lemoine, M., Tricart, P., Boillot, G., 1987. Ultramafic and gabbroic ocean floor of the Ligurian Tethys
 (Alps, Corsica, Apennines): In search of a genetic imodel. Geology 15, 622–625.
 https://doi.org/10.1130/0091-7613(1987)15
- Lescoutre, R., Manatschal, G., 2020. Role of rift-inheritance and segmentation for orogenic evolution:
 example from the Pyrenean-Cantabrian system. Tectonics.
- Li, X.-H.H., Faure, M., Lin, W., Manatschal, G., 2013. New isotopic constraints on age and magma genesis of an embryonic oceanic crust: The Chenaillet Ophiolite in the Western Alps. Lithos 160–

- 1553 161, 283–291. https://doi.org/10.1016/j.lithos.2012.12.016
- Lory, C., 1866. Sur le gisement de la Terebratula diphya dans les calcaires de la Porte-de-France, aux environs de Grenoble et de Chambéry. Bull. la Soc. Geol. Fr. 2, 516–521.
- Lory, C., 1860. Description géologique du Dauphiné pour servir d'explication à la carte géologique de cette province.
- MacLeod, C. J., Searle, R. C., Murton, B. J., Casey, J. F., Mallows, C., Unsworth, S. C., ... & Harris, M.
 (2009). Life cycle of oceanic core complexes. Earth and Planetary Science Letters, 287(3-4),
 333-344.
- 1561
1562Manatschal, G. (1999). Fluid-and reaction-assisted low-angle normal faulting: evidence from rift-
related brittle fault rocks in the Alps (Err Nappe, eastern Switzerland). Journal of Structural
Geology, 21(7), 777-793.
- Manatschal, G., Engström, A., Desmurs, L., Schaltegger, U., Cosca, M., Müntener, O., Bernoulli, D.,
 2006. What is the tectono-metamorphic evolution of continental break-up: The example of the
 Tasna Ocean-Continent Transition. J. Struct. Geol. 28, 1849–1869.
 https://doi.org/10.1016/j.jsg.2006.07.014
- 1568Manatschal, G., Müntener, O., 2009. A type sequence across an ancient magma-poor ocean--
continent transition: the example of the western Alpine Tethys ophiolites. Tectonophysics 473, 4–
19. https://doi.org/10.1016/j.tecto.2008.07.021
- Manatschal, G., Nievergelt, P., 1997. A continent-ocean transition recorded in the Err and Platta nappes (Eastern Switzerland). Eclogae Geol. Helv. 90, 3–27.
- Manatschal, G., Sauter, D., Karpoff, A.M., Masini, E., Mohn, G., Lagabrielle, Y., 2011. The Chenaillet
 Ophiolite in the French/Italian Alps: An ancient analogue for an Oceanic Core Complex? Lithos
 124, 169–184. https://doi.org/10.1016/j.lithos.2010.10.017
- Manatschal, G., Chenin, P., Lescoutre, R., Miró, J., Cadenas, P., Saspiturry, N., Masini, E., Chevrot, 1576 1577 S., Ford, M., Jolivet, L., Mouthereau, F., Thinon, I., Issautier, B., and Calassou, S. (2021). The role of inheritance in forming rifts and rifted margins and building collisional orogens: a Biscay-1578 1579 Pyrenean perspective; BSGF, DOI: https://doi.org/10.1051/bsgf/2021042 Marroni, M., Feroni, 1580 A.C., Di Biase, D., Ottria, G., Pandolfi, L., Taini, A., 2002. Polyphase folding at upper structural 1581 levels in the Borbera Valley (northern Apennines, Italy): Implications for the tectonic evolution of 1582 the linkage area between Alps and Apennines. Comptes Rendus - Geosci. 334, 565–572. 1583 https://doi.org/10.1016/S1631-0713(02)01784-4
- Masini, E., Manatschal, G., Mohn, G., Ghienne, J. F., & Lafont, F. (2011). The tectono-sedimentary evolution of a supra-detachment rift basin at a deep-water magma-poor rifted margin: The example of the Samedan Basin preserved in the Err nappe in SE Switzerland. *Basin Research*, *23*(6), 652-677.
- Masini, E., Manatschal, G., Mohn, G., 2013. The Alpine Tethys rifted margins: Reconciling old and new ideas to understand the stratigraphic architecture of magma-poor rifted margins. Sedimentology 60, 174–196. https://doi.org/10.1111/sed.12017

- Masini, E., Manatschal, G., Mohn, G., Unternehr, P., 2012. Anatomy and tectono-sedimentary
 evolution of a rift-related detachment system: The example of the Err detachment (central Alps,
 SE Switzerland). Bull. Geol. Soc. Am. 124, 1535–1551. https://doi.org/10.1130/B30557.1
- McCarthy, A., Müntener, O., 2015. Ancient depletion and mantle heterogeneity: Revisiting the
 Permian-Jurassic paradox of Alpine peridotites. Geology 43, 255–258.
 https://doi.org/10.1130/G36340.1
- McCarthy, A., Tugend, J., Mohn, G., Candioti, L., Chelle-Michou, C., Arculus, R., Schmalholz, S.M.,
 Müntener, O., 2020. A case of Ampferer-type subduction and consequences for the Alps and the
 Pyrenees. Am. J. Sci. 320, 313–372. https://doi.org/10.2475/04.2020.01
- 1599 McKenzie, D. (1978). Some remarks on the development of sedimentary basins. Earth and Planetary science letters, 40(1), 25-32.
- 1601Mohn, G., Manatschal, G., Beltrando, M., Haupert, I., 2014. The role of rift-inherited hyper-extension in1602Alpine-type orogens. Terra Nov. 26, 347–353. https://doi.org/10.1111/ter.12104
- Mohn, G., Manatschal, G., Beltrando, M., Masini, E., Kusznir, N., 2012. Necking of continental crust in magma-poor rifted margins: Evidence from the fossil Alpine Tethys margins. Tectonics 31, TC1012. https://doi.org/10.1029/2011TC002961
- 1606Mohn, G., Manatschal, G., Masini, E., Müntener, O., 2011. Rift-related inheritance in orogens: a case1607study from the Austroalpine nappes in Central Alps (SE-Switzerland and N-Italy). Int. J. Earth1608Sci. 100, 937–961. https://doi.org/10.1007/s00531-010-0630-2
- Mohn, G., Manatschal, G., Müntener, O., Beltrando, M., Masini, E., 2010. Unravelling the interaction
 between tectonic and sedimentary processes during lithospheric thinning in the Alpine Tethys
 margins. Int. J. Earth Sci. 99, 75–101. https://doi.org/10.1007/s00531-010-0566-6
- Montadert, L., de Charpal, O., Roberts, D., Guennoc, P., Sibuet, J.-C., 1979. Northeast Atlantic
 passive continental margins: Rifting and subsidence processes, in: Talwani, M., Hay, W., Ryan,
 W.B.F. (Eds.), Deep Drilling Results in the Atlantic Ocean: Continental Margins and
 Paleoenvironment, Volume 3. American Geophysical Union (AGU), pp. 154–186.
 https://doi.org/10.1029/me003p0154
- 1617Müntener, O., Manatschal, G., Desmurs, L., Pettke, T., 2010. Plagioclase peridotites in ocean-
continent transitions: Refertilized mantle domains generated by melt stagnation in the shallow
mantle lithosphere. J. Petrol. 51, 255–294. https://doi.org/10.1093/petrology/egp087
- Müntener, O., Pettke, T., Desmurs, L., Meier, M., Schaltegger, U., 2004. Refertilization of mantle
 peridotite in embryonic ocean basins: trace element and Nd isotopic evidence and implications
 for crust-mantle relationships. Earth Planet. Sci. Lett. 221, 293–308.
 https://doi.org/10.1016/S0012-821X(04)00073-1
- Müntener, O., Piccardo, G.B., 2003. Melt migration in ophiolitic peridotites: the message from Alpine Apennine peridotites and implications for embryonic ocean basins. Geol. Soc. London, Spec.
 Publ. 218, 69–89. https://doi.org/10.1144/GSL.SP.2003.218.01.05

- Nirrengarten, M., Manatschal, G., Tugend, J., Kusznir, N., Sauter, D., 2018. Kinematic Evolution of the
 Southern North Atlantic: Implications for the Formation of Hyperextended Rift Systems.
 Tectonics 37, 89–118. https://doi.org/10.1002/2017TC004495
- 1630 Nirrengarten, M., Manatschal, G., Tugend, J., Kusznir, N.J., Sauter, D., 2017. Nature and origin of the
 J-magnetic anomaly offshore Iberia Newfoundland: implications for plate reconstructions. Terra
 1632 Nov. 29, 20–28. https://doi.org/10.1111/ter.12240
- 1633 Nirrengarten, M., Manatschal, G., Yuan, X. P., Kusznir, N. J., & Maillot, B. (2016). Application of the
 1634 critical Coulomb wedge theory to hyper-extended, magma-poor rifted margins. Earth and
 1635 Planetary Science Letters, 442, 121-132.
- Péron-Pinvidic, G., & Manatschal, G. (2019). Rifted margins: state of the art and future challenges.
 Frontiers in Earth Science, 7, 218.Petri, B., Duretz, T., Mohn, G., Schmalholz, S.M., Karner,
 G.D., Müntener, O., 2019. Thinning mechanisms of heterogeneous continental lithosphere. Earth
 Planet. Sci. Lett. 512, 147–162. https://doi.org/10.1016/J.EPSL.2019.02.007
- Petri, B., Mohn, G., Štípská, P., Schulmann, K., Manatschal, G., 2016. The Sondalo gabbro contact aureole (Campo unit, Eastern Alps): implications for mid-crustal mafic magma emplacement. Contrib. to Mineral. Petrol. 171, 52. https://doi.org/10.1007/s00410-016-1263-7
- Petri, B., Skrzypek, E., Mohn, G., Mateeva, T., Galster, F., Manatschal, G., 2017. U–Pb
 geochronology of the Sondalo gabbroic complex (Central Alps) and its position within the
 Permian post-Variscan extension. Int. J. Earth Sci. https://doi.org/10.1007/s00531-017-1465-x
- Picazo, S., Müntener, O., Manatschal, G., Bauville, A., Karner, G.D., Johnson, C., 2016. Mapping the nature of mantle domains in Western and Central Europe based on clinopyroxene and spinel chemistry: evidence for mantle modification during an extensional cycle. Lithos. https://doi.org/10.1016/j.lithos.2016.08.02
- Piccardo, G.B., Müntener, O., Zanetti, A., Romairone, A., Bruzzone, S., Poggi, E., Spagnolo, G., 2004.
 The Lanzo South peridotite: melt/peridotite interaction in the mantle lithosphere of the Jurassic
 Ligurian Tethys. Ofioliti 29, 37–62. https://doi.org/10.4454/OFIOLITI.V29I1.205
- Piccardo, G.B., Rampone, E., Vannucci, R., 1990. Upper mantle evolution during continental rifting
 and ocean formation: evidences from peridotite bodies of the western Alpine-northern Apennine
 system. Mémoires la Société géologique Fr. 156, 323–333.
- Piccardo, G.B., Zanetti, A., Müntener, O., 2007. Melt/peridotite interaction in the Southern Lanzo
 peridotite: Field, textural and geochemical evidence. Lithos 94, 181–209.
 https://doi.org/10.1016/j.lithos.2006.07.002
- 1659Pinto, V.H.G., Manatschal, G., Karpoff, A.-M., Viana, A., 2015. Tracing mantle-reacted fluids in
magma-poor rifted margins: The example of Alpine Tethyan rifted margins. Geochemistry,
Geophys. Geosystems 16, 3271–3308. https://doi.org/10.1002/2015GC005830

Pinto, V. H. G., Manatschal, G., Karpoff, A. M., Ulrich, M., & Viana, A. R. (2017). Seawater storage and element transfer associated with mantle serpentinization in magma-poor rifted margins: A

- 1664quantitative approach. Earth and Planetary Science Letters, 459, 227-237.Quick, J.E., Sinigoi,1665S., Negrini, L., Demarchi, G., Mayer, A., 1992. Synmagmatic deformation in the underplated1666igneous complex of the Ivrea-Verbano zone. Geology 20, 613–616. https://doi.org/10.1130/0091-16677613(1992)020<0613:sditui>2.3.co;2
- 1668Rampone, E., Borghini, G., Basch, V., 2020. Melt migration and melt-rock reaction in the Alpine-1669Apennine peridotites: Insights on mantle dynamics in extending lithosphere. Geosci. Front. 11,1670151–166. https://doi.org/10.1016/j.gsf.2018.11.001
- Rampone, E., Hofmann, A.W., Piccardo, G.B., Vannucci, R., Bottazzi, P., Ottolini, L., 1995. Petrology,
 mineral and isotope geochemistry of the external liguride peridotites (Northern Apennines, Italy).
 J. Petrol. 36, 81–105. https://doi.org/10.1093/petrology/36.1.81
- 1674Rampone, E., Hofmann, A.W., Raczek, I., 1998. Isotopic contrasts within the Internal Liguride ophiolite1675(N. Italy): the lack of a genetic mantle–crust link. Earth Planet. Sci. Lett. 163, 175–189.1676https://doi.org/10.1016/S0012-821X(98)00185-X
- Rampone, E., Piccardo, G.B., Vannucci, R., Bottazzi, P., 1997. Chemistry and origin of trapped melts
 in ophiolitic peridotites. Geochim. Cosmochim. Acta 61, 4557–4569.
 https://doi.org/10.1016/s0016-7037(97)00260-3
- Renna, M.R., Tribuzio, R., Sanfilippo, A., Thirlwall, M., 2018. Role of melting process and melt–rock
 reaction in the formation of Jurassic MORB-type basalts (Alpine ophiolites). Contrib. to Mineral.
 Petrol. 173, 1–21. https://doi.org/10.1007/s00410-018-1456-3
- 1683Ribes, C., Ghienne, J.F., Manatschal, G., Dall'Asta, N., Stockli, D.F., Galster, F., Gillard, M., Karner,1684G.D., 2020a. The Grès Singuliers of the Mont Blanc region (France and Switzerland):1685stratigraphic response to rifting and crustal necking in the Alpine Tethys. Int. J. Earth Sci. 109,16862325–2352. https://doi.org/10.1007/s00531-020-01902-z
- Ribes, C., Ghienne, J. F., Manatschal, G., Decarlis, A., Karner, G. D., Figueredo, P. H., & Johnson, C.
 A. (2019b). Long-lived mega fault-scarps and related breccias at distal rifted margins: insights from present-day and fossil analogues. Journal of the Geological Society, 176(5), 801-816.
- 1690Ribes, C., Manatschal, G., Ghienne, J.-F., Karner, G.D., Johnson, C.A., Figueredo, P.H., Incerpi, N.N.,1691Epin, M., 2019a. The syn-rift stratigraphic record across a fossil hyper-extended rifted margin:1692the example of the northwestern Adriatic margin exposed in the Central Alps. Int. J. Earth Sci.1693108, 2071–2095. https://doi.org/DOI: 10.1007/s00531-019-01750-6
- Ribes, C., Petri, B., Ghienne, J., Manatschal, G., Galster, F., Karner, G.D., Figueredo, P.H., Johnson,
 C.A., Karpoff, A., 2020b. Tectono-sedimentary evolution of a fossil ocean-continent transition:
 Tasna nappe, central Alps (SE Switzerland). Geol. Soc. Am. Bull. 1–20.
 https://doi.org/10.1130/B35310.1/4863878/b35310.pdf
- 1698Robertson, A. H. F., & Searle, M. P. (1990). The northern Oman Tethyan continental margin:
stratigraphy, structure, concepts and controversies. Geological Society, London, Special
Publications, 49(1), 3-25.
- 1701 Rosenbaum, G., Lister, G.S., Duboz, C., 2002. Relative motions of Africa, Iberia and Europe during

- 1702 Alpine orogeny. Tectonophysics 359, 117–129. https://doi.org/10.1016/S0040-1951(02)00442-0
- Sanfilippo, A., Salters, V., Tribuzio, R., Zanetti, A., 2019. Role of ancient, ultra-depleted mantle in MidOcean-Ridge magmatism. Earth Planet. Sci. Lett. 511, 89–98.
 https://doi.org/10.1016/j.epsl.2019.01.018
- Sauter, D., Cannat, M., Rouméjon, S., Andreani, M., Birot, D., Bronner, A., Brunelli, D., Carlut, J.,
 Delacour, A., Guyader, V., MacLeod, C.J., Manatschal, G., Mendel, V., Ménez, B., Pasini, V.,
 Ruellan, E., Searle, R., 2013. Continuous exhumation of mantle-derived rocks at the Southwest
 Indian Ridge for 11 million years. Nat. Geosci. 6, 314–320. https://doi.org/10.1038/ngeo1771
- Schaltegger, U., Desmurs, L., Manatschal, G., Müntener, O., Meier, M., Frank, M., & Bernoulli, D.
 (2002). The transition from rifting to sea-floor spreading within a magma-poor rifted margin: Field and isotopic constraints. Terra Nova, 14(3), 156-162.
- Schettino, A., & Turco, E. (2011). Tectonic history of the western Tethys since the Late Triassic.
 Bulletin, 123(1-2), 89-105.Schmid, S.M., Fgenschuh, B., Kissling, E., Schuster, R., Fügenschuh,
 B., 2004. Tectonic map and overall architecture of the Alpine orogen. Eclogae Geol. Helv. 97,
 93–117. https://doi.org/10.1007/s00015-004-1113-x
- Schmid, S.M., Pfiffner, O.A., Froitzheim, N., Schönborn, G., Kissling, E., 1996. Geophysical-geological transect and tectonic evolution of the Swiss-Italian Alps. Tectonics 15, 1036–1064. https://doi.org/10.1029/96TC00433
- Şengör, A.M.C., 2014. Eduard Suess and Global Tectonics: an Illustrated `Short Guide'. Austrian J.
 Earth Sci. 107, 6–82.
- Speranza, F., Minelli, L., Pignatelli, A., Chiappini, M., 2012. The Ionian Sea: The oldest in situ ocean
 fragment of the world? J. Geophys. Res. B Solid Earth 117.
 https://doi.org/10.1029/2012JB009475
- Stampfli, G. M., 1993, Le Briançonnais, terrain exotique dans les Alpes?: Eclogae Geologicae
 Helvetiae, v. 86, p. 1–45.
- Stampfli, G. M. (2000). Tethyan oceans. Geological society, london, special
 publications, 173(1), 1-23.Steffen, D., Jaques, C., Nydegger, T. H., Petroons, D., & Wildi,
 W. (1993). La Brèche du Chablais à son extrémité occidentale (Hte Savoie, France):
 Sédimentologie, éléments stratigraphiques et interprétation paléogéographique. Eclogae
 Geologicae Helvetiae, 86(2), 543-568.
- Steinmann, G., 1905. Geologische Beobachtungen in den Alpen. Wagners Universitäts Buchdruckerei.
- 1734 Suess, E., 1875. Die Entstehung der Alpen. Braumüller. Wien.
- Suess, E., 1883. Das Antlitz der Erde, Ia (Erste Abtheilung). F. Tempsky, Prag G. Freytag, Leipzig
 310.

- Sutra, E., Manatschal, G., Mohn, G., & Unternehr, P. (2013). Quantification and restoration of
 extensional deformation along the Western Iberia and Newfoundland rifted margins.
 Geochemistry, Geophysics, Geosystems, 14(8), 2575-2597.
- Szameitat, L. S., Manatschal, G., Nirrengarten, M., Ferreira, F. J., & Heilbron, M. (2020). Magnetic
 characterization of the zigzag shaped J-anomaly: Implications for kinematics and breakup
 processes at the Iberia–Newfoundland margins. Terra Nova, 32(5), 369-380.
- Tavani, S., Bertok, C., Granado, P., Piana, F., Salas, R., Vigna, B., Muñoz, J.A., 2018. The IberiaEurasia plate boundary east of the Pyrenees. Earth-Science Rev.
 https://doi.org/10.1016/j.earscirev.2018.10.008
- 1746 Termier, P. (1899). Les nappes de recouvrement du Briançonnais. Bull. Soc. géol. France, (3),27, p.
 1747 47-84
- Tribuzio, R., Thirlwall, M.F., Vannucci, R., 2004. Origin of the Gabbro–Peridotite Association from the
 Northern Apennine Ophiolites (Italy). J. Petrol. 45, 1109–1124.
 https://doi.org/10.1093/petrology/egh006
- Tricart, P., & Lemoine, M. (1988). A l'origine de la structure des Schistes lustrés à ophiolites du
 Queyras (Alpes françaises): un mode atypique d'obduction, conséquence de la structure
 particulière de la croûte océanique ligure. Comptes rendus de l'Académie des sciences. Série 2,
 Mécanique, Physique, Chimie, Sciences de l'univers, Sciences de la Terre, 306(4), 301-306.
- 1755 Trümpy, R. (1971) Stratigraphy in mountain belts. Quart J Geol SocLond 126:293–318
- Trümpy, R., 1975. Penninic-Austroalpine boundary in the Swiss Alps: a presumed former continental
 margins and its problems. Am. J. Sci. 275, 209–238.
- Trümpy, R. 1980: Geology of Switzerland. schweizerische Geologische Kom-mission, Wepf & co,
 basel.
- Tugend, J., Manatschal, G., Kusznir, N.J., Masini, E., 2014. Characterizing and identifying structural domains at rifted continental margins: application to the Bay of Biscay margins and its Western Pyrenean fossil remnants. Geol. Soc. London Spec. Publ. 413, SP413--3. https://doi.org/10.1002/2014TC003529
- van Hinsbergen, D. J., Vissers, R. L., & Spakman, W. (2014). Origin and consequences of western
 Mediterranean subduction, rollback, and slab segmentation. Tectonics, 33(4), 393-419.
- Van Hinsbergen, D. J., Torsvik, T. H., Schmid, S. M., Matenco, L. C., Maffione, M., Vissers, R. L., ... & Spakman, W. (2020). Orogenic architecture of the Mediterranean region and kinematic reconstruction of its tectonic evolution since the Triassic. Gondwana Research, 81, 79-229.
 Vissers, R.L.M., Meijer, P.T., 2012. Mesozoic rotation of Iberia: Subduction in the Pyrenees? Earth-Science Rev. 110, 93–110. https://doi.org/10.1016/j.earscirev.2011.11.001
- 1771 Weissert, H. J., & Bernoulli, D. (1985). A transform margin in the Mesozoic Tethys: evidence from the

- 1772 Swiss Alps. Geologische rundschau, 74(3), 665-679.
- Weidman, M. 1972. Le front de la Breche du Chablais dans le secteur de Saint-Jean-d'Aulph (Haute-Savoie). Géologie Alpine, 48, 229–246.
- Wernicke, B., 1985. Uniform-sense normal simple shear of the continental lithosphere. Can. J. Earth
 Sci. 22, 108–125. https://doi.org/10.1139/e85-009
- Whitmarsh, R.B., Manatschal, G., Minshull, T. a, 2001. Evolution of magma-poor continental margins
 from rifting to seafloor spreading. Nature 413, 150–154. https://doi.org/10.1038/35093085
- Wilson, R. C. L., Manatschal, G., & Wise, S. (2001). Rifting along non-volcanic passive margins:
 stratigraphic and seismic evidence from the Mesozoic successions of the Alps and western
 Iberia. Geological Society, London, Special Publications, 187(1), 429-452.
- 1782

1783 Submitted

- Chenin, P. Manatschal, G., Ghienne, J.-F., Chao, P. (this volume): The syn-rift tectono-stratigraphic
 evolution of rifted margins (Part II): a new model to break through the proximal/distal
 interpretation frontier
- 1787

1788