

First characterization of the volcanism in the southern Mozambique Channel: Geomorphological and structural analyses

Carole Berthod, Patrick Bachèlery, S.J. J Jorry, M. Pitel-Roudaut, Gilles Ruffet, Sidonie Revillon, S. Courgeon, Régis Doucelance

▶ To cite this version:

Carole Berthod, Patrick Bachèlery, S.J. J Jorry, M. Pitel-Roudaut, Gilles Ruffet, et al.. First characterization of the volcanism in the southern Mozambique Channel: Geomorphological and structural analyses. Marine Geology, 2022, 445, pp.106755. 10.1016/j.margeo.2022.106755. insu-03582346

HAL Id: insu-03582346 https://insu.hal.science/insu-03582346

Submitted on 21 Feb 2022

HAL is a multi-disciplinary open access archive for the deposit and dissemination of scientific research documents, whether they are published or not. The documents may come from teaching and research institutions in France or abroad, or from public or private research centers.

L'archive ouverte pluridisciplinaire **HAL**, est destinée au dépôt et à la diffusion de documents scientifiques de niveau recherche, publiés ou non, émanant des établissements d'enseignement et de recherche français ou étrangers, des laboratoires publics ou privés.

First characterization of the volcanism in the southern Mozambique Channel: Geomorphological and structural analyses

C. Berthod, P. Bachèlery, S.J. Jorry, M. Pitel-Roudaut, G. Ruffet,

S. Revillon, S. Courgeon, R. Doucelance

PII: S0025-3227(22)00026-3

DOI: https://doi.org/10.1016/j.margeo.2022.106755

Reference: MARGO 106755

To appear in: *Marine Geology*

Received date: 29 July 2021


Revised date: 13 December 2021

Accepted date: 10 February 2022

Please cite this article as: C. Berthod, P. Bachèlery, S.J. Jorry, et al., First characterization of the volcanism in the southern Mozambique Channel: Geomorphological and structural analyses, *Marine Geology* (2021), https://doi.org/10.1016/j.margeo.2022.106755

This is a PDF file of an article that has undergone enhancements after acceptance, such as the addition of a cover page and metadata, and formatting for readability, but it is not yet the definitive version of record. This version will undergo additional copyediting, typesetting and review before it is published in its final form, but we are providing this version to give early visibility of the article. Please note that, during the production process, errors may be discovered which could affect the content, and all legal disclaimers that apply to the journal pertain.

© 2022 Published by Elsevier B.V.



characterization of the volcanism in First the southern

Mozambique Channel: Geomorphological and structural analyses

C. Berthod¹, P. Bachèlery¹, S.J. Jorry², M. Pitel-Roudaut², G. Ruffet^{3, 4}, S. Revillon⁵, S.

Courgeon⁶, R. Doucelance¹

¹ Université Clermont Auvergne, CNRS, IRD, OPGC, Laboratoire Magmas et Volcans, 6

avenue Blaise Pascal, 63178 Aubière, France.

² Geo-Ocean, Ifremer, Université de Bretagne Occidentale, CNTS, 29280 Plouzané, France

³ Université de Rennes 1, Géosciences Rennes, F-35042 Renne. Cedex, France

⁴ CNRS (CNRS/INSU) UMR 6118, Géosciences Rennes, 1-25042 Rennes Cedex, France

⁵ SEDISOR: Univ. Brest UMR6538, IUEM, Plouzané, Funce

⁶Geneva Petroleum Consultants International, Chemin as Vergers 4, CH-1205, Switzerland

Corresponding author: carole.berthod@uca.fr

Abstract

The southern part of the Mozambique Channel is characterized by a cluster of isolated seamounts, including the Bassas da India atoll and Europa Island, ranging in latitude from 20°S to 22°S and from 38° to 40° in longitude, and located at the Rovuma-Lwandle plate boundary. Only Cenozoic carbonate platforms have previously been studied in this region, with very little work done on the volcanic history. We confirm here the volcanic nature of the basement of the Bassa da India/Europa complex by providing important constraints on the setting of this hitherto poorly understood volcanism.

Recent bathymetric surveys and dredging operations allowed us to map and date these seamounts, comprising, from west to east, the Hall Bank, the Jaguar Bank, Bassas da India, Ptolemee, and Europa. In addition, we discovered, to the south of Bassas da India, two large new polygenetic volcanic edifices, Pamela Seamount 1 (PS1) and Pamela Seamount 2 (PS2),

showing heights and diameters of up to 900 m and 13 km, respectively. Mapping and statistical analysis carried out revealed that the volcanic structures of the Bassas da India/Europa complex are organized along two main alignments with different stages of development: (i) a NE-SW volcanic alignment characterized by volcanic ridges up to 700 m in height, comprising small individual volcanic cones; and (ii) a NW-SE volcanic alignment in which many large and well-developed individual volcanic cones can be found. From this distribution of the volcanism, we suggest that the large volcanic edifices of the Bassas da India/Europa complex were fed by long-lived magma systems, repeatedly supplied from deep magma reservoirs through a significant network of dykes and faults, with lateral injections of magma guided by a dense network of faults allowing magma to each the surface along riftzones. ⁴⁰Ar/³⁹Ar dating confirms that the volcanism covers a condition the Oligo-Miocene to the Pleistocene, and probably extends to the present (ay. The two volcanic alignments are also consistent with the tectonic features already recognised for the region and are spatially superimposed by active seismicity. Magma ascent is strengly controlled by large pre-existing crustal structures.

Keywords: Mozambique channel, l'assas da India, Europa, volcanic ridge, volcanic cones, structural inheritance.

Highlights

- Bassas da India/Europa scatte or is characterized by seven large seamounts and more than 430 volcanic cones
- Miocene to Pleisuse volcanism is distributed along two main trends with different stages of maturation
- Magma ascent is strongly controlled by large pre-existing crustal structures
- Large edifices are fed by a well-developed magmatic system whereas volcanic ridges are supplied by episodic lateral magma migration though a network of faults.

1) Introduction

The most voluminous volcanic activity on Earth occurs in the deep sea environment (Crisp, 1984), but it is also the least known. Based on bathymetric surveys and satellite data, the number of estimated seamounts varies by several orders of magnitude, from 200,000 for large seamounts to 25 million including those with smaller features (Wessel, 2007; Wessel et al., 2010; Yesson et al., 2011). Despite the large number of volcanic seamounts, their eruptions are difficult to access, and they are rarely studied in sufficient detail to allow a good understanding of the eruption processes and magma emplacement in the submarine realm (Fornari et al., 1988; Rubin et al., 2012).

The Mozambique Channel is characterized by scattered young submarine volcanism. Over the past fifty years, much work has been done to understand the evolution of the Mozambique channel and its margins (e.g., Heirtzler & Puncughs, 1971; Scrutton, 1978; Norton and Sclater, 1979; Segoufin and Patriat, 1980; Thompson et al., 1982; Martin and Hartnady, 1986; Mougenot et al., 1986; Coffin and Kacinowitz, 1987; Leclaire et al., 1989; Raillard, 1990; Cox, 1992; Hartnady et al., 1992; Ben Avraham et al., 1995; Tikku et al., 2002; Jokat et al., 2003; Bernard et al., 2005; König and Jokat, 2006; Eagles and König, 2008; König and Jokat, 2010; Leinweber and Joha. 2012; Mahanjane, 2012; Leinweber et al., 2013; Reeves, 2014; Davis et al., 2016; Klimko et al. 2016; Mueller et al., 2016; Nguyen et al., 2016; Phethean et al., 2016; Reeves et al. 2016; Mueller and Jokat, 2017; Klimko et al. 2018; Reeves, 2018; Stamps et al., 2012; Vormann et al., 2020; Stamps et al., 2021; Vormann and Jokat, 2021a). However, Corozaic volcanism in the Mozambique Channel remains little studied.

Since the Crearchy, volcanism has spread to many places in the Mozambique Channel, forming archipe agoes, isolated islands, atolls, seamounts and volcanic ridges. The morphology, nature and age of this volcanism, from the northernmost archipelagoes (i.e., Glorieuses and Comoros Islands, Fig. 1a) to the southernmost islands and seamounts (Europa and Bassas da India, Mt Bourcart, Almirante Leite, and Mozambique Ridge, Fig. 1b), is poorly known or incompletely understood, particularly with regard to the submarine part of these edifices. Several hypotheses coexist as to the source of this Cenozoic volcanism, suggesting a link with the East African Rift System (Kusky et al. 2010; Franke et al., 2015; Michon, 2016; Courgeon et al., 2018; Deville et al., 2018; O'Connor et al. 2019; Famin et al., 2020; Wiles et al. 2020; Vormann and Jokat, 2021b), involving lithospheric fractures and/or a combination of tectonic microplates (Upton, 1982; Nougier et al., 1986; Saria et al., 2014;

Franke et al., 2015; Michon, 2016; Deville et al, 2018; Courgeon et al, 2018; Stamps et al., 2018; Famin et al., 2020; Stamps et al., 2021; Tzevahirtzian et al., 2021), and/or the influence of plume-related thermal anomalies or a superplume mantle under East Africa (e.g., Emerick and Duncan, 1982; Hartnady, 1985; Späth et al., 1996; Class et al., 1998; O'Connor et al. 2019).

The northern entrance of the Mozambique channel is the site of a frequently active volcanism in the Comoros archipelago (Fig. 1a). Indeed, Karthala volcano (Grande Comore Island), which forms the highest point of the Comoros archipelago, is one of the largest active volcanoes in the world and the second most active volcano in the Indian Ocean (Bachèlery et al., 2016). In addition, volcanic products a few thousand grant old have recently been identified on the island of Anjouan, southeast of Grande Comore (Quidelleur et al., 2022). Mayotte Island, the most easterly island of the archipelago is also affected by active volcanism with unprecedented offshore seismo-volcanic activity (Cesca et al., 2020; Lemoine et al., 2020; Berthod et al., 2021a; Feuillet et al., 2021). It is obvious that volcanism represents a major risk for the population living in the Comoros archipelago. Consequently, this active volcanism at the northern entrance of the Mozambique Channel is a focal point for study by the scientific community.

The southern part of the Mozembique Channel is also characterized by several scattered volcanic edifices, including Nt. Bourcart and an unnamed seamount identified as Mt. X (Breitzke et al., 2017), Alexirante Leite (Hartnady, 1985; Wiles et al., 2014; O'Connor et al., 2019), and a cluster of volcanic landforms consisting of two uninhabited islands, the atoll of Bassas da India and the island of Europa (Fig. 1b, Jokat, 2006; Courgeon et al., 2016, 2017; Breitzke et al., 2017, Courgeon, 2017; Dorschel et al., 2018), where healthy and flourishing coral reefs and be observed (Bouchard and Crumplin, 2011; Jorry et al., 2016; Levin et al., 2018; McClanahan et al., 2021), as well as two drowned Neogene shallow-water carbonate platforms (Hall and Jaguar Banks, Fig. 1c), whose platform tops are currently located at a depth of hundreds of meters below sea level (Courgeon et al., 2016). These edifices are the most striking parts of a submarine volcanic complex extending over a length of 200 km. This complex, located between 21.5°S – 22.3° S and 39.5°E – 40.3° E, is poorly understood and is the target of our work.

Previous work by Courgeon et al., (2016), Courgeon (2017), and Counts et al. (2018) focused on the carbonate platforms and the associated superficial volcanic structures of this complex. The goal of this paper is to describe from a morphological perspective the volcanic

bedrock of these carbonate platforms, in order to better understand the origin of the Bassas da India/Europa complex and the related magmatic processes. For this purpose, we analyzed bathymetry DEMs and imaged the regional distribution and the morphology of the volcanic structures, using multibeam bathymetry and acoustic backscatter images extending around Bassas da India and Europa and the surrounding edifices, acquired during the PAMELA-MOZ01 (Olu, 2014) and PAMELA-MOZ04 (Jouet and Deville, 2015) cruises. We also carried out the first ⁴⁰Ar/ ³⁹Ar dating on dredged volcanic samples from this area. Our study confirms the volcanic nature of the Bassas da India/Europa complex, shows a clear tectonic control for the formation of the submarine seamounts, and highlights the relevance of considering Cenozoic volcanism in the geodynamic evolution of the Mozambique Channel.

2) Geological context

Gondwana break-up and inherited structures

The Mozambique Channel, in the SW Indian Go an, between the East-African continental margin and the Madagascar continental fragment, is related to the break-up of Gondwana supercontinent and the relative drift of u. African and "Antarctico-Indio-Madagascarian" continental blocks. The history of the poening of the Mozambique Channel has been well documented (Cox, 1992; Reeves, 2007; Jokat et al., 2003; König and Jokat, 2006; Eagles and König, 2008; Leinweber and Jok. 1, 2012; Mahanjane, 2012; Reeves 2014; Mueller and Jokat, 2017; Tuck-Martin et al, 2018, Mueller and Jokat, 2019; Thompson et al., 2019). The southward motion of Madaga car relative to Africa occurred from the Middle Jurassic to the Early Cretaceous (~1.5-1.20 Ma, Coffin and Rabinowitz, 1987; Leinweber and Jokat, 2012; Mahanjane, 2014; Mueller and Jokat, 2019; Thompson et al., 2019) through the activity of a major NNW-SSE transform fault known as "Davie Ridge" (Fig. 1a, Scrutton, 1978; Rabinowitz et al., 1983; Coffin and Rabinowitz, 1987; Leclaire et al., 1989; Bassias and Leclaire, 1990; Bassias, 1992; Mahanjane, 2014; Bassias and Bertagne, 2015; Courgeon et al., 2018; Vormann et al., 2020; Vormann and Jokat, 2021a).

To the south of this major tectonic structure, the Mozambique Basin is part of the Africa-Antarctica Corridor extending from the Mozambique coast in SE-Africa to the coast of East-Antarctica (Bernard et al., 2005; Mueller and Jokat, 2019). Since the northern part is characterized by east—west striking magnetic anomalies from about 20°S to 27°S (Fig. 1a), the Mozambique Basin was recognised to have been created by almost north—south oriented

spreading between Africa and Antarctica (Mueller and Jokat, 2019). Three major north—south oriented tectonic features, the Eric Simpson Fracture Zone (ESFZ), the Prince Edward Fracture Zone (PEFZ) and the Andrew Bain Fracture Zone (Fig. 1a), have been identified and divide the Africa-Antarctica Corridor into three discrete spreading segments (Mueller and Jokat, 2019).

Cenozoic tectonic setting

The relative drift during the Jurassic was followed by volcano-tectonic stages associated with the separation of India and Antarctica from Madagascar during the Cretaceous period, and then with the development of the East African rift system (EARS) from the Oligocene up to the present (Chorowicz, 2005; Ebinger, 2012; MacGregor, 2015). The present-day EARS is a well-defined continental-scale rift, linked to volcanism and earthquakes, which extends southward along two main terrestrial branches (Chorowicz, 2005). These eastern and western branches separate the Nubian and Somalian plates, and by tween them lie two microplates, the northern Victoria and southern Rovuma microplates which have developed in response to rift kinematics with a third microplate, the Lwandia microplate (Hartnady, 2002; Stamps et al., 2008; Saria et al., 2014; Stamps et al., 2021). The southern extension of the EARS is wellestablish north of the Mozambique Chan, el (Mougenot et al., 1986; Grimison and Chen, 1988; Calais et al. 2006; Stamps et al. 2008; Yang and Chen, 2010; Franke et al., 2015, Michon 2016). In addition, recent stild is based largely on GPS measurements, seismology and structural analysis, proposed that the southern part of the Mozambique Channel is crossed, from NE to SW, by the Povuma/Lwandle plate boundary, following the Quathlamba seismic axis, a linear cluster of seismicity between Madagascar and southern Mozambique (Hartnady, 1990; Hartnady et al., 1992; Stamps et al., 2008; Déprez et al., 2013; Saria et al., 2014; Stamps et al., 2015, 2021). Analysis of the spatial distribution of active faults in the area, performed by Deville et al. (2018), reveals the presence of a 200 km - wide system of faults, trending N45-80°, superimposed onto the Quathlamba seismic axis. An east-west orientated steep-flanked depression located in the southern part of the Mozambique Channel is also interpreted as the superficial expression of this regional extension, and associated with the present-day kinematics of the East African Rift System (Wiles et al., 2020). Furthermore, the structural study carried out by Deville et al. (2018) demonstrates that a second set of N160–180° trending faults, mostly observed north of 20°S, is probably associated with, and controlled by, the Davie Ridge structure.

Cenozoic volcanism

Since the Cretaceous, volcanic activity has been concentrated in several sectors along the Mozambique Channel. To the north, the origin of the Neogene Comoros volcanism is the subject of a long-lasting debate (Emerick and Duncan, 1982; Emerick, 1985; Class et al., 1998; Späth et al., 1996; Debeuf et al., 2003; Debeuf, 2009; Michon, 2016). Michon (2016) points out that the Comorian volcanism is superimposed onto seismic zones and graben structures (Nougier et al., 1986; Zinke et al., 2003; Debeuf, 2009; Pelleter et al., 2014). This has led the volcanism across the Comoros archipelago to be interpreted as being related to an E-W right-lateral shear zone or a wide trans-tensional boundary between the Lwandle and Somali plates, rather than simply the surface expression of a deep mantle plume (Michon, 2016; Famin et al., 2020; Feuillet et al., 2021; Tzevahirtzian et al., 2021). The Cretaceous Glorieuses volcanism to the north is older (ca. 69 Ma, Leronx et al., 2020), and has recently been explored and sampled (Berthod et al., 2021b).

To the south, Cenozoic volcanism has been recognized for the Sakalaves seamounts, the Bassas da India atoll, Europa Island, Hall and Jagu at Lonks, Mt. Bourcart and an unnamed seamount identified as Mt. X which was discovered luring the RV Sonne cruise SO-183 (Fig. 1b, Jokat, 2006). Young volcanic edifices are also present in the heart of the Natal Valley and on the Mozambique Ridge (Hartnady, 1903; Ben Avraham et al., 1995; Jokat, 2009, 2014; Castelino et al., 2016; O'Connor et al., 2019). The isotopic signature of these ~7 Ma basanites-alkaline basalts, coupled vita recent tomographic models of the Afro-Arabian mantle (Hansen et al., 2012), suggests a link with an African Superplume beneath eastern Africa (O'Connor et al., 2019). Uplift of the South African Plateau during the Upper Cretaceous and Cenozoic has been documented (Ponte et al., 2019; Baby et al., 2020), interpreted as the African Place passing over the African Superplume, and resulting in a partial rejuvenation of the topography in the Neogene (Baby et al., 2020).

Bassas da India/Europa region

The general features of the seafloor geomorphology of the Bassas da India/Europa region have been outlined by Breitzke et al. (2017), Dorschel et al. (2018), and Wiles et al. (2020). Volcanism appears to be diversely distributed in space, with an alignment of five edifices in two distinct directions (Figs 1 and 2). Hall and Jaguar Banks and Bassas da India atoll are roughly aligned along the N40° trend with the Mt. Bourcart and Almirente Leite seamounts, whereas in the southeast, Europa Island, Ptolemee seamount and Bassas da India atoll are aligned along a N150° trend. Furthermore, Europa Island and Mt. X are also aligned along the

N40° trend (Fig. 1b). Bassas da India atoll and Europa Island are topped by modern carbonate platforms (Fig. 1c). Hall and Jaguar Banks, SW of Bassas da India, which consist of drowned shallow-water carbonate platforms, now also lie at a depth of hundreds of meters (Courgeon et al. 2016). Sediment transfer on the slopes of Bassas da India, Europa and the carbonate platforms has been widely described by Counts et al. (2018). Volcanic rocks, identified as olivine basalts, pyroxene-phyric basalts and altered basalts, have been dredged from the flanks of the Jaguar seamount (Jokat, 2006). In addition, volcanic seamounts, such as Ptolemee seamount, southeast of Bassas da India (Fig. 1c; Jorry, 2014), were highlighted during recent oceanographic surveys (Jorry, 2014; Olu, 2014). In this region, the overall evolution of drowned flat-topped carbonate platforms is intimately linked with tectonics and rejuvenated volcanism (Courgeon et al., 2016, 2017; Courgeon, 2017). Previous studies mostly focus on shallow-water carbonate platforms and on; give an indirect indication of the age and chronology of the recent volcanic activity. The Hall and Jaguar drowned carbonate platforms are locally overlain by volcaniclastic depr sits and can have been cut by explosive volcanic features (e.g., craters - see Courgeon et a., 2017). These carbonate platforms and terraces are occasionally covered by su'n arm volcanic lava flows, indicating relatively recent (i.e., Late Cenozoic) volcanic ac vity, synchronous and/or postdating carbonate platform growth (Courgeon et al., 2017, Deville et al., 2018). These carbonate platforms have been dated at 16.3 to 5.4 Ma, giving a minimum age for the building of the volcanic edifice (Courgeon, 2017; Courgeon et 1., 2017). Based on 2D seismic sections, Courgeon et al. (2017) proposed that volcanism usgan during Upper Oligocene times.

By describing the volcanic forms (cones, craters, calderas) and erosional-depositional features (landslide scars channels, mass-wasting deposits) on their submarine flanks and neighboring slopes, our compilation of multibeam bathymetry data significantly improves our knowledge of the general seafloor geomorphology of the Bassas da India/Europa volcanic edifices (Breitzke et al., 2017; Dorschel et al., 2018; Wiles et al., 2020), and updates the various morphometric features published by Courgeon et al., (2016), Courgeon (2017), and Counts et al. (2018).

3) Material and methods

We performed a basic analysis of physical variables of all identified volcanic cones to describe the characteristics and distribution of the volcanic structures that form the Bassas da India/Europa complex. Our study was based on bathymetry and reflectivity data collected by Kongsberg EM122 and Kongsberg EM 710 multibeam echosounders (MBES), on board the R/V Atalante, during the PAMELA-MOZ01 (Olu, 2014) and PAMELA-MOZ04 (Jouet and Deville, 2015) cruises. For shallow water (0-1500 m), Kongsberg EM710 MBES was deployed with its 70 – 110 kHz frequency and 256 beams (400 in high-resolution mode). For deeper water, Kongsberg EM122 multibeam was used with its 12 kHz frequency and 288 beams (432 in high-resolution mode).

Geomatics

Acoustic data were processed by the Ifremer hydrography team with Caraibes software version 4.3 (©Ifremer): automatic and manual quality controls, tide and sound velocity corrections and gridding. We used the average of all the depths measured in each cell to grid the cleaned XYZ data. Cell size resolution of bathyn etric and reflectivity rasters were chosen according to the spatial resolution of the empsoynder, thus the sampling varies from 100 m to 10 m, accordingly. We used the datum Work84 coordinate system with Mercator projection.

Individual seamounts were identified by visual inspection coupled with the bathymetry using ArcGISTMv10.3 software, based on bathymetry, associated slope and reflectivity data whose space grid resolutions range from 10 m to 30 m. The basal outlines of seamounts were then redigitized and combined in a shapefile in the WGS84 geographic coordinate system.

For the geometrical analysis, the perimeters, lengths and areas of seamounts were calculated with the $c.rc_Py/ddGeometryAttributes_management$ arcpy tool in a geodesic coordinate system. To define the direction of each seamount, we used the rotation values from the theoretic ellipses calculated for each seamount polygon in the Mercator projection system with the Spatial Statistics Tools/Directional Distribution ArcGis tool.

For the spatial analysis, in order to obtain comparable statistic results for each area studied, we used the bathymetric raster of 100 m cell size resolution which covers all seamounts homogeneously. Mean, maximum, minimum and the range of bathymetric values for each seamount were calculated with the *Spatial Analyst/Zonal statistics as table* ArcGis Tool. Maximum and mean slopes were calculated with the same ArcGis Tool directly from the 100 m slope raster, derived from the 100 m bathymetric raster.

⁴⁰Ar/³⁹Ar dating

Dredges were performed on Hall and Jaguar Banks (DW05 and DR19, respectively, Fig. 1c, Tab. 1) and Bassas da India (DR08) during the PAMELA-MOZ01 (Olu, 2014) and PAMELA-MOZ04 (Jouet and Deville, 2015) cruises. Thin sections (Fig. S1 in supplementary material) helped select the freshest samples (Tab. 1): MOZ01-DW05-01 and MOZ01-DW05-13 (Hall Bank), MOZ01-DR19-04 (Jaguar Bank) and MOZ04-DR08-01(Bassas da India). MOZ01-DW05-01 is a basanite made of olivine phenocrysts mostly iddingsitized in a finegrained microcrystalline mesostasis (Fig. S1a in supplementary material). MOZ01-DW05-13 presents a more evolved composition with large euhedral reldspar phenocrysts in a groundmass composed of alkali feldspar, nepheline, anapyroxene, biotite, titanite, amphibole and Fe-Ti oxides (Fig. S1b in supplementary material). MOZ01-DR19-04 and MOZ04-DR08-01 are ultramafic rocks and consist of sub-euhedral to euhedral olivine and zoned clinopyroxene phenocrysts embedded in an oxidized matrix (Fig. S1c,d in supplementary material). Using these petrologic 1 of servations, we selected three millimetric (1 - 2 mm) whole rock grains (MOZ01-Pw75-31, MOZ01-DR19-04 and MOZ04-DR08-01) and one biotite crystal (MOZ01-DW05-13, Selected fractions were analyzed by the ⁴⁰Ar/³⁹Ar method in step-heating using a CO₂ lase probe coupled with a MAP 215 mass spectrometer. The whole procedure is described in detail in Ruffet et al., (1991, 1995, 1997). These samples were irradiated in two batches. 1932 and IR34, in the 8C facility of the McMaster Nuclear Reactor (Hamilton, Ontario, Canada). Irradiation of biotite MOZ01-DW05-13 lasted 49.58 h with a global efficiency (1/h) of 8.201 x 10⁻⁵ h⁻¹ whereas irradiation of whole-rock samples MOZ01-DW5-01, MCZ01-DR19-04 and MOZ04-DR08-01 lasted 50.00 h with a global efficiency (J/h) of 8.618 x 10^{-5} h⁻¹. The irradiation standard was sanidine TCRs (28.608 \pm 0.033 Ma, see Renne et al., 1998, 2010, 2011). Blanks were performed routinely each first or third/fourth run and are subtracted from the subsequent sample gas fractions. Apparent age errors are plotted at the 2σ level and do not include the errors on the $^{40}\text{Ar}^*/^{39}\text{Ar}_K$ ratio, and age of the monitor and decay constant. Plateau ages were calculated if 70% or more of the ³⁹Ar_K was released in at least three or more contiguous steps that defined apparent ages in agreement, to within 25, with the integrated age of the plateau segment. The errors on the ⁴⁰Ar*/³⁹Ar_K ratio and age of the monitor and decay constant are included in the final calculation of the error margins on the plateau ages.

 40 Ar/ 39 Ar ages are provided with 2σ errors. Analytical data and parameters used for calculations (e.g., isotopic ratios measured on pure K, Ca and Cl salts; mass discrimination; atmospheric argon ratios; J parameter; decay constants) and reference sources are available in the supplementary Table S1.

4) Results

Mapping and distribution of the volcanic edifices

A detailed analysis of the geomorphological features of each main edifice and of their submarine neighboring slopes, based on the multibeam backs and bathymetric data set, is provided in the following sections.

a. Hall Bank

Hall Bank is located in the western part of the argustic died (21°52' S, 39°04' E; Figs 1 and 2). Morphologically, Hall Bank constitutes a cir ".1a" seamount with a diameter of 26 km that rises more than 2600 m from the surrounding seafloor (Fig. 3). The flat top of the seamount, 8 km in diameter and rising to within 500 m. of sea level, corresponds to a drowned Cenozoic carbonate platform (Courgeon et al., 2016). Volcanic structures and material (Fig. 4a), including a clearly identifiable explosion crater (Fig. 5a), have been previously reported at the top of the platform indicating recent volcanic activity, postdating the carbonate platform development (Pliocene in age, Courgeon et al., 2017). Samples of volcanic rocks have been collected by dredging (MO?o! DW05, see location on Figs 1c and 5a, b) from the top of the carbonate platform. Ar, 39 Ar age spectra yielded by analysis of a millimetric whole-rock fragment and biotite cravals from dredged samples MOZ01-DW05-01 and MOZ01-DW05-13, provided two perfectly concordant plateau ages at 20.5 ± 1.5 Ma and 20.2 ± 0.1 Ma (Fig. 6 and supplementary Table S1).

The carbonate platform and volcanic edifice are affected by several faults and numerous landslide scars (W, SW, NW, S and NE flanks, Figs 4b and 5a, b). The SW, W and NE flanks of the edifice are characterized by the presence of marked erosional channels and gullies that extend to the base of the seamount (Figs 2 and 5a, b). Volcanic cones can be identified on the north and southeast flanks of Hall Bank, as well as eastwards along a submarine structure toward Jaguar Bank. A cluster of volcanic cones is observed on the northern flank of Hall Bank (Fig. 5a, b). In this area, we also identified a surface morphology with irregular

contours, a constant slope and a high and homogenous sonar backscatter signal. Since high acoustic backscatter signals can be interpreted as volcanic units not covered by significant marine sedimentation, this surface morphology seems to reveal a lava flow that spreads more than 5 km northwards. The dimensions of this unit are up to 8 km in length, 50 - 100 m in height and more than 2 km in width (Fig. 5a, b). A similar acoustic signature and slope are observed in the southwestern portion of Hall Bank, where a thin lava flow might extend over an area of at least 4 km in length and 200 m in width (Fig. 5a, b). Alternatively, this high-backscatter trail can be interpreted as a recent coarse-grained volcaniclastic flow within a channel.

In other places, at a depth of more than 1200 m, the seafle at 15 characterized by a patchy backscatter pattern probably indicative of a coarse- to fine-grained sedimentary cover. In contrast, east of Hall Bank, a submarine high which is ever 15 km long and 5 km wide, with high-backscatter and high topography, appears to extend the seamount with an average along-axis slope of 8 to 11° toward Jaguar Bank (Figs 3b, fa, c). Interpreted as a volcanic ridge, the unit is marked by the presence of normal faul s, cones, cone alignments and inferred lava flows.

b. Jaguar Bank

Jaguar Bank lies immediately to the east of Hall Bank (21°54' S, 39°26' E; Figs 1 and 2). This 2000 m-high seamount sisplays a triangular shape, extending over more than 40 km along its greatest axis, following NNW-SSE and WSW-ENE orientations (Fig. 2). The submarine relief is marked up a flat-topped morphology (Fig. 3a), which corresponds to a submerged Oligocene Marcane shallow-water carbonate platform lying at about 300 – 500 m below sea level, previously described by Courgeon et al. 2017 (Fig. 5c, d). The carbonate platform top is characterized by a smooth surface and the presence of volcanic morphologies interpreted as being lava flows (Courgeon et al., 2017), and by a dense network of N70 – 75° oriented normal faults (Fig. 2) that lower the southern part of the platform surface (Courgeon et al., 2016; Miramontes et al., 2019). Following Courgeon et al. (2017), some of these faults are associated with volcanic activity. Similarly to Hall Bank, the edge of the carbonate platform is affected by multiple landslide scars that are associated with erosive channels and gullies affecting most of the edifice (Fig. 5c, d).

The slopes of the Jaguar edifice extend NNW with a 12 km-wide topographic high, trending N150° along a radial direction from the carbonate platform (Figs 2 and 5a, b). This

flank, with its uneven relief, and on which volcanic cones can be identified, can be considered a remnant of the volcanic bedrock. The acoustic backscatter pattern on this morphological high is not uniformly high, suggesting the presence, at least partially, of a sedimentary cover. The eastern part of this volcanic flank is cross-cut by a N60° normal fault that seems to be overlain by a large volcanic cone (labelled "Post-fault volcanic cone" on Fig. 5c, d).

North-east of Jaguar Bank, a volcanic ridge is clearly revealed by the bathymetry and the high-backscatter signal, contrasting with the lower backscatter of the surrounding seabed on either side of the ridge, indicative of a smooth, fine-grained sediment cover (Fig. 5c, d). This well-developed N65° volcanic ridge, with an average along-axis slope of 4°, rises locally to more than 1000 m above the surrounding seafloor (Fig. 2b). This ridge has a slightly convex along-axis profile, from the carbonate platform to the deep sea, with steeper slopes (up to 17°), before terminating in an extension compose 1 of c series of pointy volcanic cones over 200 m high (Figs 5c, d and 7b). Numerous voica ic cones have been identified, their distribution providing insight into the preferential incusion paths and extension of this volcanic ridge to more than 20 km from the carl ona e platform. This volcanic relief, about 10 km wide, is parallel to a dense network of pluti-kilometric N60 – 75° normal faults (Figs 2 and 5c, d) and spreads to Bassas da India and ridge seem also to be aligned along a N140° direction (Fig. 5c, d). A whole-rock fragment of the MOZ01-DR19-04 sample dredged on the northern flank of the ridge (see location on Figs 1c and 5c, d) yielded concordant plateau and isochron ages of 9.6 ± 0.2 Ma and 9.7 ± 0.3 Ma, respectively (Fig. 6 and supplymentary Table S1).

It is likely that Jagua. Bank also extends in a SSE direction with the presence of several volcanic cones (see Fig. 2). The lack of bathymetric data in this area does not allow us to fully describe this submarine extension of the bank.

c. Bassas da India

Bassas da India atoll is located in the northeastern part of the volcanic complex (21°54' S, 39°26' E; Figs 1 and 2). The edifice constitutes a circular volcanic feature, 45 km in diameter, which rises more than 3000 m from the surrounding seafloor (Fig. 3a). On the northwestern to northeastern sides, submarine slopes are relatively steep, cut by slope failures and many erosive channels and gullies (Figs 2 and 7c, and *Figs 3b and 9b in Count et al.*, 2018). Mass transport deposits have been recognized from interpretation of seismic data (Counts et al., 2018). The atoll itself is fringed by a drowned terrace, at a depth of about 400

m to 600 m, and mainly developed towards the south (Fig. 2). A major WSW-ENE normal fault is clearly discernible, separating this submarine terrace from the main platform, and affecting the flanks of the seamount (Figs 1 and 2 - see also Courgeon et al. 2016, Fig. 3a). Courgeon et al. (2017) recognized successive collapse structures along this southern flank related to normal faulting. Volcanic landforms have been identified along the southern edge of this submarine terrace (Fig. 4c and Courgeon et al., 2017), and volcanic rocks have been collected from there (MOZ04-DR08, Fig. 1c). A single whole rock fragment of sample MOZ04-DR08-01 yielded perfectly concordant plateau and isochron ages at 8.0 ± 0.2 Ma (Fig. 6 and supplementary Table S1).

The southern flank of Bassas da India shows high backscatter signals that are interpreted as areas of predominantly volcanic material (Fig. 2, and 8a, b). The sector is characterized by N60° normal faults and many aligned velanic cones, which is consistent with a preferential intrusion path. East of Bassas da Incia, the high-offset normal fault runs down the middle of a small volcanic ridge (average alo. 9-axis slope of 11°, about 10 km in length, 5 km in width, and 400 m in height at is maximum). To the southwest of Bassas da India, a volcanic promontory (10 km in via h), ssociated with a dense fault network (Figs 2 and 7b), extends toward Jaguar Bank. This tructure, which extends more than 15 km beyond the Bassas da India submarine terrace, vith an along-axis average slope of 6° in its median section, seems to connect with the voice nic ridge northeast of Jaguar Bank described above, with a group of tall pointy volunic cones marking the continuity between the two ridges (Figs 3b, 7b). In these areas, occanism seems to be closely related to tectonics, with a dense networks of faults and volcanic cones. Although the faults frequently intersect the volcanic structures, at least some of the volcanic cones mask the fault zone, indicating later emplacement (Fig. 8a, 1). This suggests that eruptive activity was coeval with tectonic activity, at least in this region.

d. Ptolemee seamount

Located between Bassas da India and Europa (22.00° S, 46.06° E, Figs 1 and 2), Ptolemee seamount was discovered in 2014 during the Ptolemee oceanographic expedition (Jorry, 2014). This circular edifice is about 20 km in diameter and up to 2000 m in height (Fig. 3a). The seamount rises to 770 m below sea level, and at least three distinct ridges extend south-southeast, north-northwest and east, from a very well-preserved caldera at its summit (Figs 7d and 8c, d). This caldera, about 5 km² in area, extending N70° – 75°, has a

horseshoe shape open to the east. Several volcanic cones are identifiable within and along the rim of the caldera. The main volcanic ridges are well defined by their high backscatter signal and numerous elongated and aligned volcanic cones (Fig. 8c, d). The north-northwest and south-southeast volcanic ridges share the same orientation (N155°). Together they are about 40 km in length and 3-6 km in width. The north-northwest volcanic ridge ends abruptly at the northern limit, whereas the south-southeast volcanic ridge extends to the south up to the Europa edifice with an average along-axis slope of 4° (Figs 3b, 7d, 8c, f). These volcanic ridges are dominated by the presence of numerous large volcanic cones. Another 3 km-wide volcanic ridge extends more than 18 km eastwards from the summit of Ptolemee seamount, with an along-axis average slope of 6°, and several large volcanic cones, mainly towards its eastern end (Figs 7d and 8c, d). To the west of the summit a topographic high and a cone alignment, with almost the same orientation as the eastern "idge, appears to exist. No mass transport deposits, erosive channels or superficial expression of faults were observed in this zone. Apart from the volcanic ridges and cones described above, the flanks of Ptolemee seamount are characterized by low acoustic backacetter, indicative of a smooth, fine-grained sedimentary cover.

e. Pamela Seamounts 1 and 2

The area between Bassas de India atoll and Ptolemee seamount comprises two domains characterized by massi e and reflective edifices, and numerous volcanic features, suggesting the existence of two arge volcanic edifices, previously unknown, hereafter called Pamela Seamount 1 (21.37° s, 39.56° E, Fig. 2) and Pamela Seamount 2 (21.80° S, 40.06° E). The existence of Pank la Seamount 1 (PS1) can be inferred from the 952 m-resolution 2014 GEBCO bathymetry but the new bathymetric map carried out during the PAMELA cruises provides greater accuracy, from 100 m to 30 m-resolution, of the morphology and characteristics of the northern and eastern flanks of this seamount. Its diameter and height were estimated at about 30 km and 1500 m, respectively (Fig. 7c, d). Numerous volcanic cones have been identified that lie along two main alignments oriented N70° and N115° (Figs 7d and 8a, b). These preferential orientations are also observed in the morphology of the elongated cones. As for Ptolemee seamount, 3 – 5 km-wide volcanic ridges radiating from the summit are identifiable to the east (average along-axis slope of 4°) and the south-southwest (with an along-axis average slope of 8°). They concentrate most of the identifiable volcanic cones of PS1. Extending the south-southeast volcanic ridge southwards, several large, isolated

pointy cones (over 400 m high) occur on the seafloor between PS1 and PS2 (Figs 3b and 7d). To the northwest of PS1, several faults can be identified, suggesting a NE-SW trending graben, a few hundred meters deep (Fig. 7c), between PS1 and Bassas da India. Volcanic cones are numerous in this region, and are distributed along a main NW-SE trend (Fig. 8a, b). This trend defines a topographic high between PS1 and Bassas da India, rising to about 700 m above the surrounding seabed, locally downcut by the NE-SW trending graben (Fig. 7a,c and 8a, b). On the eastern flank of PS1, a gully over 300 m wide and about 200 m deep is identifiable (Fig. 7a, c). It could be associated with a fault intersecting a volcanic cone (Fig. 8a, b).

Pamela seamount 2 (PS2) rises more than 900 m high from the seafloor to the north of Ptolemee (Fig. 7d). This seamount, also not previously reported in the literature, displays similar features to the Ptolemee seamount. The edifice is reade of numerous volcanic cones and displays a roughly oval morphology (16 x 10 l m in diameter) with an elongated base along a N50° axis, and no discernible volcanic ridges.

f. Europa

Europa Island, located in the south stern part of the study area (22°21' S, 40°21' E; Figs 2 and 8e, f), rises more than 2500 m from the ocean floor (Fig. 3). The island, 6 km in diameter, with a maximum altitude of 6 m, is surrounded by a well-developed fringing reef (Jorry et al., 2016). Europa edifica exhibits a circular shape with a basal diameter of up to 40 km. The slopes are largely covered by a thin sedimentary cover, as evidence from seismic data and acoustic backscatter 5, Counts et al. (2018). Significant areas of erosion with many channels are identified an around the edifice (Fig. 8f). Some of them with higher backscatter values can be active. Irregular and undulating surfaces, located downslope of these channels, have been interpreted as downslope mass transport and gravity flow deposits (Counts et al., 2018). A normal fault has been identified in the northern part of Europa. The fault is oriented $N40^{\circ}$, which is similar to the $N40 - 80^{\circ}$ system observed between Hall Bank and Bassas da India (Fig. 5). This fault seems to mark a transition zone between the well-defined channels running along the northern flank of Europa, and lobes of mass-wasting deposits (Fig. 8e, f). The presence of deposits at the base of the fault can be associated with a steep decrease in slope between the fault scarp and the plain. The absence of a change in slope and the regular decrease in slope along the channel confirm that its activity postdates the faulting, and indicates longterm channel activity (Fig. 8e). A few volcanic cones and volcanic outcrops,

even megablocks, with high-backscatter signatures, are visible around Europa (Figs 2 and 8e, f). Volcanic cones present no preferential distribution. Some of them seem to overlie mass transport deposits in the northern part of Europa, indicating a volcanic activity that could locally postdates sedimentation processes reaching the deep seafloor (see *Fig. 7a in Counts et al.*, 2018).

Characteristics of the volcanic cones

Numerous volcanic cones and their alignments can be identified either on the flanks of the seven large edifices or along the volcanic ridges (Figs 2, 5 and 8). A total of 430 volcanic cones have been mapped with multibeam data used in this arrays is and their morphology investigated. This number is certainly underestimated, as array about 45% of the Bassas da India/Europa region has been mapped by multibeam survey (Fig. 1c). The spatial distribution and shape of the cones are clearly non-random. Characteristics and distribution of the volcanic structures in this archipelago are given in Table 2 and described below.

Volcanic cones have mostly conical or can cal-like forms with circular to elongate bases. A crater or a horseshoe-shaped crace have only been observed at the summit of less than 5% of the edifices (Figs 5 and 8). The basal area of individual volcanic cones ranges from 0.01 to 4.95 km² (Fig. 9a). The average basal area for volcanic cones around Ptolemee, PS1 and PS2 seamounts varies withir a narrow range of between 0.92 and 1.2 km², whereas those in Hall and Jaguar Banks, Passas da India and Europa region display smaller average values (0.24, 0.27, 0.49 and 0.41 km², respectively). Thus, the larger edifices are mainly located along the NW-SF volcanic alignment, from PS1 to Europa (Fig. 9a, 9d). Volcanic cone elevations range from 10 m to over 670 m (Fig. 9b) and almost 50% of cones are < 150 m in height. Only 2% of volcanic cones are > 500 m in relief and are mainly located on the northern part of Ptolemee seamount (Fig. 9b). In contrast, many small volcanic cones, with a height of < 100 m, are found on the volcanic ridge located between the eastern part of the Jaguar Bank and Bassas da India (Fig. 9b). The same tendency can be observed for average values. Average height is above 200 m for volcanic cones located around Ptolemee, PS1 and PS2 seamounts (230 m, 207 m and 280 m, respectively) whereas those around Hall and Jaguar Blanks, Bassas da India and Europa yield a smaller average height of 157 m, 124 m, 151 m and 158 m, respectively.

Aspect ratios (height/average base length) of the volcanic cones vary from 0.04 to 0.46 (Fig. 9c). Volcanic cones around Pamela Seamount 1 present the smaller average aspect ratio

of 0.18, whereas those located around Hall Bank display the highest (0.26 on average). With an average of 0.21, all of our results are in agreement with those obtained for scoria cones in many volcanic provinces such as the Comoros Archipelago (Tzevahirtzian et al. 2021), at Linosa (Romagnoli et al., 2020), Pico Island (Stretch et al., 2006; Mitchell et al., 2012), Terceira (Casalbore et al., 2015; Weiß et al., 2015), and higher than those in Canary (Mitchell et al., 2002) and Hawaii (Clague et al., 2000).

The mean slope distribution is presented in Figures 9d and 9e. 95% of mean slopes of the volcanic cones are $< 25^{\circ}$ (410/430), with 85% ranging from 10° to 25° (Fig. 9d). Less than 5% exceed 25°. Both small and large edifices can have mean slopes up to 20° (Fig. 9d). Moreover, small edifices with a basal area < 1 km² tend to resent a large range of mean slopes varying from 4° to 29° (Fig. 9d). On the contrary, large diffices with a basal area of up to 2 km² are characterized by elevated mean slopes that are ", to 15°. The distribution of the mean slopes is fairly unimodal, centered on $15 - 2J^{\circ}$ for Pamela Seamount 1 and Pamela Seamount 2 and on 20 – 25° for Bassas da India, Pholenge and Europa, and Hall Bank (Fig. 9e). Jaguar Bank presents a larger range of dis riou ion, with mean slopes between 10° and 25°. As for the mean slopes, the distribution of maximum slope is fairly unimodal with the most frequent slope being between 25° and 35° (Fig. 9f). Volcanic cones of Hall Bank, Ptolemee and Bassas da India display the most elevated maximum slopes, with angles of 30 – 35°. There appears to be a correlation between maximum slope and volcanic cone elevation. In fact, we observe a logarith ic increase of the maximum slope with height (Fig. 9g). Maximum slopes are found on high edifices, but we note that values rarely exceed 40° (Fig. 9g).

Directions of elongation have been obtained for each volcanic cone and plotted in Figure 9h. The distribution of directions of elongation is more or less bimodal. The most frequent direction ranges from 160 to 200°, while a second subset lies between 080 and 100°.

5) Discussion

a. Volcanic morphologies

The complex morphologies of volcanic edifices result from a long-term equilibrium between cyclic stages of growth and destruction (e.g., Mitchell et al., 2002). The landforms depicted on the submarine areas of the volcanic islands and seamounts are usually classified into two groups: landforms of volcanic origin and those derived from erosive-depositional

processes (Casalbore, 2018). Volcanic landforms primarily consist of volcanic cones, lava flows, calderas and craters, and areas of undifferentiated volcanic bedrock. Erosive-depositional landforms mainly result from channel erosion, gravity-driven instability and wave erosion.

In the Bassas da India/Europa complex, we describe several types of morphologies including large volcanic edifices topped by an atoll or a carbonate platform, volcanic seamounts, and volcanic ridges.

Large volcanic edifices with emerged or drowned carbonate platforms

The Bassas da India atoll and Europa island are the tops of volcanic edifices characterized by well-developed erosion systems, mainly consisting of numerous gullies and large channels, both active and inactive, some of which terminate in a lobe of deposits (Fig. 8e, f, and Figs 3b and 9b in Count et al., 2018). Only a new outcrops of the volcanic basement form relief that emerges from the sedimentary cover. Some are relatively well-developed, such as south of Bassas da India and northwest of Europa (Fig. 8e and f). Few individual volcanic cones were mapped on these edifices (Figs 5 and 8). The predominance of erosive-depositional processes for Bassas da India and Europa edifices results in smooth slopes that tend to become gentler towards the base, giving a slightly concave shape (Fig. 3a). This is particularly noticeable for Europa, which has the most concave slopes (Fig. 3a), reflecting significant spreading of sediments on the lower slopes and the nearby seafloor, controlled by gravity-driven instability (Coents et al., 2018).

Landslide scars are frequently visible around the submarine volcanoes of the Bassas da India/Europa complex (Ioury et al., 2016; Counts et al., 2018). They frequently originate at the edge of the carbonate plat.orms that exhibit scalloped margins (see Courgeon et al., 2016) and extend down to the volcanic slope of the seamounts, resulting in steep upper slope gradients where little sedimentation occurs. These scars participate to the destabilization and the progressive erosion of the volcanic slopes (Fig. 5). At Bassas da India, the presence of a large scar has induced an important asymmetry of the top of the volcanic edifice, which explains why the modern reef ring exhibits a scalloped margin along the northeastern part of the atoll. This process that creates scalloped margins may result in erosional deep-water carbonate basins and, potentially, the demise and disintegration of carbonate platforms on the long term, according to Mullins and Hine (1989).

Hall and Jaguar Banks also have many well-developed narrow gullies, canyons and channels mostly originating from steep landslide scars. Even if they are partly covered by a fine-grained sedimentation, characterised by low backscatter, the submarine slopes of these two seamounts have slighly more uneven relief compared to those of Bassas da India and Europa, with more frequent volcanic bedrock outcrops and volcanic cones, especially along the well-developed volcanic ridges. This difference in morphology (Fig. 3a) can be related to a greater contribution of sediment supply from coastal hydrodynamic processes (wind- or tide-generated water movement, shallow currents, or density cascading) for the emergent Bassas da India atoll and Europa Island, due to wave erosion, whereas Hall and Jaguar Banks lie at a depth of several hundred meters.

A potential difference in age of volcanism should along to considered. In the Comoros archipelago, Mayotte and Moheli display smooth slope, chaped by erosion-depositional processes, many small slope failures and channels and well-developed insular shelf and terraces. On the contrary, Grande Comore and Anjonan are characterized by submarine flanks shaped mainly by volcanism, with very narrow shelpes and no submarine terraces. Based on these morphologies, Tzevahirtzian et al. (201) suggested that Mayotte and Moheli are older than Grande Comore and Anjouan. Accordingly, we suggest that the existence of better-preserved volcanic morphologies on the flanks of the Hall and Jaguar Banks could reflect more recent volcanic activity than to hassas da India and Europa. A structural component cannot, of course, be totally excluded as tectonics and rejuvenated volcanism are linked in the evolution of islands and drowned platforms (Courgeon et al, 2016).

Volcanic seam vi. to without carbonate platforms

The three volcanic seamounts not topped by a carbonate platform, namely Ptolemee, Pamela Seamount 1 (PS1) and Pamela Seamount 2 (PS2), exhibit remarkably well-preserved primary volcanic morphologies both at their tops and along the volcanic ridges (Figs 7 and 8). Unfortunately, the available data do not cover the summit of PS1. Despite this, we can clearly identify numerous volcanic cones and cone alignments on these three edifices. Ptolemee seamount is probably the most exceptional, with an impressive caldera and numerous volcanic cones, sometimes with a summit crater, within and around the caldera, and sharp volcanic ridges that develop radially from the caldera, extending south-southeastward toward Europa, north-northwestward, and eastward. The first two define a N155° alignment. Their morphologies allows us to compare them to rift zones like those described, for example, at

Lō'ihi seamount, Hawaii (Fornari et al., 1988; Clague et al., 2019). These very well-preserved morphologies, with few signs of gravitational instability, and their higher backscatter compared to the surrounding sediment-covered seabed, are indicative of a relatively recent age for this volcanism.

Volcanic ridges

As noted for Ptolemee, the distribution of the volcanic cones does not appear to be random. Volcanic cones are located on the flanks of the main volcanic edifices (Bassas da India, Europa, Hall and Jaguar banks, Ptolemee and Pamela Stamounts 1 and 2), but mostly along volcanic ridges. Volcanic ridges have been identified and Hall Bank, NE of Jaguar Bank, SSW and E of Bassas da India atoll, SSE, E and Wof Datamee seamount, and SSE and E Pamela Seamount 1 (Figs 2, 5, 7, and 8). Furthermore, Jaguar Bank has a clearly elongated shape along a SE-NW orientation, with its northwest and southeast flanks characterized by a high acoustic backscatter and numerous elongated volcanic cones (Figs 2 and 5). This elongated shape could also reflect the existence of a volcanic ridge with a N150° orientation.

The volcanic ridges constitute elemental topographic highs with numerous volcanic cones and areas of high backscatter signal hat can indicate extensive lava flows not covered by significant marine sedimentation. As noted above, the volcanic ridges have average along-axis slopes of between 11° (E of Ha.l 3ank, E of Bassas da India) and 4° (NE of Jaguar Bank, SSE of Ptolemee seamount, E c Painela Seamount 1). They often show a higher slope at shallower water depths, close to the atoll or carbonate bank or top of the seamount, except for the NE ridge of Jaguar Bank and has a slightly convex profile (Figs 3b and 7b). We also noted that the volcanic ridges of the Hall Bank, Jaguar Bank and Bassas da India often coincide with fault networks running along the ridge axis. They are also more evenly shaped and rise more prominently from the surrounding seafloor than those of Ptolemee seamount and Pamela Seamount 1 (Fig. 3b).

The elongation and width of the volcanic ridges, the regularly plunging along-strike slope from the top of the main volcanic center (Figs 3, 5, 7 and 8), and the high concentration of volcanic cones and faults, leads us to compare them to the rift zones described for shield volcanoes (MacDonald, 1972). Volcanic rift zones are preferential pathways for intrusive/extrusive activity, resulting in narrow elongated ridges. The morphology of the rift zones of shield volcanoes is a valuable indicator of the processes that can be responsible for their construction (e.g., Harpp et al., 2003). The length and width of a rift zone, as well as

along-axis slope, is directly controlled by the capability of magma to migrate laterally under magmatic driving pressure (Dieterich, 1988; Fialko and Rubin, 1999). The changes in slope along the rift axis and the regularity of the slope make it possible to assess the continuity of the intrusive dyke system and the constancy of magma supply (Angevine et al., 1984; Harpp et al., 2003). The slope values of the identified volcanic ridges (Table 3) are similar to those obtained for the offshore section of the rift-zones of Hawaiian volcanoes (Mark and Moore, 1987; Fornari et al., 1988; Lonsdale, 1989; Clague et al., 2019), Canary Islands (Gee et al., 2001; Mitchell et al., 2002; Acosta et al., 2003b), Galapagos Islands (Harpp et al., 2003; Geist et al., 2006, 2008), and Grande Comore Island (Tzevahirtzian et al., 2021).

However, there are significant differences to typical Harraian rift zones such as Puna Ridge (Smith et al., 2002) or Hilo Ridge (Lipman and Calvert 2011). Rift zones in the Bassas da India-Europa complex are less long (less than 30 km) than those of the Hawaiian volcanoes, and their morphology is more discontinuous. Such differences have already been reported for some rift zones in the Canary Islands (Accorta et al., 2003b) and the Galapagos Islands (Harpp et al., 2003). In the Bassas da India/Europa complex, most of the volcanic ridges have uneven relief with significant and reversals due to the presence of large volcanic cones. At or near the end of volcanic ridges, large volcanic cones frequently dominate the landforms, and can even occur in isolation on the seafloor within the axis of the ridge, as noted for example for the SSE ridge of Polemee seamount.

Such differences can be is lated to magmatic driving pressure and magma supply rate. For Acosta et al. (2003b), the magma supply rate on La Palma and El Hierro is too low to smooth out the topographic irregularities along the rift zone axis, explaining the morphological differences to Hawaiian rift zones. According to Harpp et al. (2003), short rift zones with uneven relief suggest that magma input into the rift is sporadic and reflects low magmatic driving pressure that decreases progressively with distance as magma migrates laterally from a shallow magma chamber.

A low magma supply rate from a shallow magma chamber fits well with the morphologies of the proximal rift zone sections of the volcanoes of the Bassas da India-Europa complex. However, this does not appear to be consistent with the presence of numerous large volcanic cones in the distal sector of these rift zones. The presence of large volcanic cones in these areas suggests that they were fed by a poorly degassed magma from a deep reservoir, similarly to the current eruption offshore Mayotte (Berthod et al., 2021a; Feuillet et al., 2021). It therefore seems necessary to consider the coexistence of two different

scenarios to explain the feeding of the eruptions that built the volcanic rifts (Fig. 10): (i) Lateral injection of magma from a shallow magma chamber located under the main volcanic center mainly feeding eruptions in the proximal section of the rift zones, and (ii) direct magma injections from a deeper storage zone feeding the large volcanic cones in the distal section of the rift zones, or, occasionally, at higher altitude. In both cases, magma injections follow the same weakness zones, at least near-surface, determining the rift zone's orientation.

Volcanic cones

Four hundred and thirty volcanic cones have been identified on the flanks of the seven major volcanic edifices and along the volcanic ridges (Fig. ? 5 and 8). Each individual volcanic cone, showing a relatively simple shape, is inferred to be the result of a unique eruption. They are interpreted as monogenetic volcanic edifices formed by pyroclastic rock fragments and/or low effusion rate lava flows (pillov 1a, a). Some of them have an elongated shape or form alignments of cones that represent the tacce of a dyke intrusion and a linear eruptive fissure. Physical and chemical properties si ch as effusive rate, cooling rate, magma composition, viscosity or volatiles contern, and the pre-eruptive topography and the water depth also control the shape of volcanic coves in the submarine realm (Bonatti and Harrison, 1988; Fink and Griffiths, 1990; Rappapert et al., 1997; Gregg and Fink, 2000). Our mapping does not allow us to establish the role of each of these parameters. Nevertheless, we note that volcanic cones of the Bassas da I dia Europa complex are characterized by high aspect ratios (0.21 in average, Fig. 9c) and high slope values, which can reach 40° (Fig. 9f). These morphological characteristic are steeper than those found for worldwide seamounts (Mukhopadhyay and That'se, 1990; Mukhopadhyay and Batiza, 1994; Rappaport et al., 1997; Clague and Dixon, 2000, Clague et al., 2000; Rowden et al., 2005; Stretch et al., 2006; Mitchell et al., 2012, 2002; Casalbore et al., 2015; Weiß et al., 2015; Romagnoli et al., 2020; Tzevahirtzian et al., 2021). This may be due to low effusion rates favoring in-situ accumulation of pillow lavas and pyroclasts, rather than large sheet flows (Rubin et al., 2012), or higher magma viscosity. It is generally accepted that increasing silica content leads to an increase in viscosity of melts (Liebske et al., 2003; Bouhifd et al., 2004; Stabile et al., 2016). Volcanic rocks of the Bassas da India/Europa complex are composed of alkali mafic lavas with low silica content (olivine basalts to nephelinites; Courgeon et al., 2017). Some authors suggest that alkali basalts are slightly more viscous than tholeiites (Acosta et al., 2003b; Chevrel et al., 2014), which could be consistent with the observed high slope values.

b. Chronology

Previously, little was known about magmatic activity in the southern Mozambique Channel and only a few indirect ages have been obtained for Bassas da India, Hall Bank and Jaguar Bank (Courgeon et al., 2016, 2017). These authors showed that the oldest shallowwater carbonate of Hall Bank is Burdigalian in age (i.e., 16.3 ± 0.1 Ma) suggesting that the underlying volcanic units are older than the Late Oligocene to Early Miocene. As we obtained 40 Ar/ 39 Ar plateau ages of 20.5 \pm 1.5 and 20.2 \pm 0.1 Ma (Early Miocene) on MOZ01-DW05-01 and MOZ01-DW05-13 volcanic samples, respectively (Fig. 6), our geochronological data suggest that the dated samples may indeed belong to the Hali Bank volcanic basement. However, these samples correspond to loose volcanic fragazints that were collected by dredging at the top of the youngest carbonate platform o 'hall Bank (Fig. 1c). Courgeon et al. (2017) showed that the carbonate platform was affected by several late explosive and effusive eruptions, as evidenced by the presence of volcanic craors and lava flows on the top of the platform. The volcaniclastic deposits dredged 1 cm the top of Hall Bank and the very wellpreserved crater morphology imply a p'a ato nagmatic eruption affecting the Hall Bank carbonate platform during the Pleistocene Courgeon et al., 2017). Therefore, we can deduce that our rocks, dated at about 20 Ma, rould correspond to fragments of the deep volcanic basement, brought up by this recent explosive eruption.

The lava sample collected from the northeast volcanic ridge of Jaguar provided an 40 Ar/ 39 Ar plateau age of 9.6 ± 0.2 Ma. This age is close to previous ages obtained for a packstone sample collected along the southern flank of the Jaguar Bank carbonate platform (11.45 ± 0.37 Ma, strender isotopic stratigraphy, after Courgeon et al., 2017). This indicates that the volcanism contributing to the building of this submarine ridge occurred synchronously with, or shortly after, the growth of the carbonate platform. Similarly, the volcanic rock dated for Bassas da India comes from the submarine ridge extending southwest of the atoll. The 40 Ar/ 39 Ar plateau and isochron ages of 8.0 ± 0.2 Ma obtained for this sample (Fig. 6) is also very close to that obtained for the drowned carbonate terraces south of Bassas da India (8.48 ± 0.49 Ma - strontium isotopic stratigraphy on a packstone) by Courgeon et al. (2016, 2017). These data all show that, while the major phase of building of the volcanic edifices occurred up to the Early Miocene, volcanism resumed and continued during and after carbonate platform growth, during Late Miocene to Pliocene times, and probably until the Pleistocene.

Though we do not have a direct age for the seamounts located between Bassas da India and Europa (Ptolemee seamount, Pamela Seamounts 1 and 2), their very well-preserved morphology, with perfectly identifiable volcanic structures, argues for a relatively recent activity, probably of Pliocene-Pleistocene age.

Thus, from our 40 Ar/ 39 Ar data, and following Courgeon et al. (2016, 2017), we can state that, while the main building phases of the seamounts of the Bassas da India/Europa complex are Oligocene to Early Miocene in age (> 20 Ma), volcanism resumed and continued during and after the growth of the carbonate platforms, until the Late Miocene (8 – 10 Ma) and probably more recently (until the Pleistocene - see Courgeon et al, 2017), along the volcanic ridges and on drowned carbonate platforms.

The volcanism on the Bassas da India/Europa complex is similar in age to the Miocene Rungwe Volcanic Province located in the southern part of the Western branch of the East African Rift, in Tanzania (Fig. 1a, Mesko et al., 2014), and the Neogene Comoros volcanism in the northern entrance of the Mozambique Chantel (Debeuf, 2009; Pelleter et al., 2014; Michon et al., 2016; Quidelleur et al. 2022). There esults, together with the ages (6 - 7 Ma) obtained by O'Connor et al. (2019) for the row of Mozambique Ridge volcanism, are in line with what would be expected for the south, and migration of the East African Rift System and related magmatism. Petrological and grochemical studies are still needed to support and confirm this relationship.

c. Relationship Latwaen tectonics and volcanism

Linear volcanic ridge., elongated volcanic cones and alignments of cones are often used as tectonic manners of the near-field stress, or can be seen as the result of magma emplacement into a pre-existing damaged lithosphere (Tibaldi, 1995; Michon et al., 2007; Navarro et al., 2009). Previous structural studies in the southern Mozambique Channel, by Courgeon et al. (2016; 2017) and Deville et al. (2018), described a dense network of faults with a dominant N45 – 80° orientation in the areas of Hall Bank, Jaguar Bank and Bassas da India atoll (Figs 2, 5 and 10) and further south-west, whereas faults with a N160 – 180° orientation are predominant north of Bassas da India and in the Davie Ridge area. Drowned carbonate platforms and the recent volcanic units of Hall and Jaguar Banks are clearly affected by N45 – 80° normal faults (Fig. 5b, d), indicating that some of them are probably active and contemporaneous with the most recent volcanic events (Courgeon et al., 2017). Based on the interpretation of seismic profiles, Deville et al. (2018) deduce that the period of

faulting lasted from late Miocene to the present-day, pointing out that the most recent faults affect the entire sedimentary cover and are clearly expressed in the topography of the seafloor. They deduce that faults were active during the Quaternary and were probably contemporaneous with the most recent volcanism.

Our own observations confirm that N45 – 80° faults are widespread in the area from Bassas da India to Hall Bank, whereas very few faults are observed between Pamela Seamount 1 and Europa Island (Figs 2 and 8). These faults vary in length and can reach up to several kilometers. In many places the faults crosscut the seamounts and volcanic deposits (Figs 4b-d and 8a, b). But locally they can be masked by volcanic deposits, in particular by some of the volcanic cones (Figs 4, 5, and 8a, b), thus supporting the contemporaneity of volcanism and tectonics. If we consider the overall pattern of the main volcanic edifices and ridges, there are two clear alignments (Fig. 11). Between NE-SW orientation (hereafter called the NE-SW trend), whereas the volcanic features between Bassas da India and Europa are mainly aligned according to a global NW-SE or state ion (the NW-SE trend).

The NE-SW trend is characterized by who have topped seamounts (Hall and Jaguar Banks) with a carbonate platform currently at a derth of several hundred meters, and a large volcanic edifice now topped by an atoll (Bassa, da India). Volcanic ridges that we interpret as rift zones dominate the submarine morphology of all these volcanic edifices. They develop mainly along the overall NE-SW orientation of the trend, but Jaguar bank also shows a ~N150° elongation, similar to the orientation of the NW-SE trend. Statistical analysis of the volcanic cones along this NE-SW trend show that they have small basal areas, and are low in elevation (Fig. 11a, b). News than 60% are < 150 m high and 95% have a surface ranging from 0.02 to 1 km² (Fig. 11c, d).

Along the NW-SE trend, between Bassas da India and Europa, three large seamounts have been discovered, including Ptolemee seamount, the two largest having well-developed rift zones with an orientation parallel to the NW-SE trend, and shorter rift zones following an ENE-WSW orientation. Numerous isolated volcanic cones, mainly located along the extension of the southern rift zones, characterize the area between the edifices. (Figs 2, 8 and 10). These volcanic cones are, on average, larger and higher than those located in the NE-SW trend (Fig. 11). Indeed, 81.8% of the > 2 km² volcanic cones are located on this trend (Fig. 11c) and 58.7 % of the volcanic cones are > 150 m in height (Fig. 11d).

In summary, several observations can be made:

- (1) The NE-SW trend is characterized by large volcanic edifices topped by carbonate platforms with well-developed polygenetic rift zones making up long, wide and high landforms associated with numerous small volcanic cones
- (2) The NW-SE trend includes seamounts with volcanic ridges that are lower in relief but have larger volcanic cones.
- (3) The orientation of the rift zones, or volcanic ridges, close to the dominant NE-SW and NW-SE orientations, indicates that their development was influenced by the general regional tectonic stress field or by inherited structures in the lithosphere.

This difference in morphology, controlled by the magnatic activity, suggests a higher magma supply rate along the NE-SW trend, through a better expressed network of faults, leading to the growth of well-developed volcanic ridges.

d. Magma supply, and magma feeding system.

The long-term magma supply rate for the Bassas da India/Europa volcanism can be approximated from the area occupied by volcanic formations on the seafloor. Assuming a uniform crustal thickness of 6 km (Leinwaher et al., 2013), the total volume of all volcanic edifices represents 4% of the total crestal volume over the 27,900 km² study area. The seamount and volcanic cone basal area; cover 5,905 km², which represents a minimum of 21% of the seafloor. Comparably values have been obtained from the Canary archipelago volcanism, at 7,273 km² (Accesta et al., 2003b), whereas it represents 56% of the area for the island of Hawaii (10,458 km², Acosta et al., 2003a). This difference in the area covered by volcanic products of the archipelagoes is interpreted as being due to a weaker magma supply for Canary and Bassas da India/Europa archipelagos than for Hawaii, leading to a low effusive rate and sporadic eruptions, in good agreement with the alkaline nature of the volcanism.

It is challenging to obtain information on the geometry of magma supply and storage systems from the morphology of the volcanic edifices and the spatial distribution of the magma vents alone (Tibaldi, 2015). The magma feeding system is often complex, including multiple levels of magma storage from which magma can be drained into rift zones. The depth and geometry of the magma reservoir(s) beneath a volcano is likely to be a result of the combined effects of the stress field, the magma supply rate which determines thermal conditions, and the density structure beneath and within the volcanic edifice. The Bassas da

India/Europa complex comprises both central, or shield, volcanoes and diverging elongated volcanic ridges. Hall Bank, Jaguar Bank, Bassas da India and Europa are large central volcanoes rising more than 2000 m from the surrounding seafloor (Fig. 3a). The two newly discovered seamounts (PS1 and PS2) and Ptolemee seamount, between Bassas da India and Europa, are smaller, but rise 900 m, 1500 m and 2000 m above the surrounding seabed, respectively. The volcanic ridges originating from these central volcanoes form reliefs several hundred meters high, regularly plunging along-strike from the main volcanic center (Fig. 3b). The volcanic cones around these seven volcanic edifices are most likely monogenetic cones, ranging in height from > 10 to 665 m (Fig. 9a, b). They have been mapped mainly along the ridges, but also off-ridge, on the flanks of the seamounts. Such geomorphological patterns are not unique to the Bassas da India/Europa complex. They are strongly reminiscent of the morphology of other oceanic volcanoes, such as Lō'ihi Harraii Islands (Fornari et al., 1988; Clague et al., 2019), Canary Islands (Acosta et al. 2003a; Llanes et al., 2009), Comoros Islands (Tzevahirtzian et al., 2021), Galapagos Islands (Tarpp et al., 2003; Geist et al., 2006; Glass et al., 2007) and the Azores (Romer e. 1., 2018). The similarities in volcanic morphology between these islands and scanciunts suggest similar modes of formation, involving long-term building of central volvanoes and magma injections into rift zones from shallow magma reservoir.

We show that volcanic products of the Bassas da India/Europa complex are associated with faults contemporaneous with volcanism, which probably favor magma ascent. The largest volcanic edifices appear to be located at the intersection of fault zones affecting the oceanic lithosphere (Figs 2 3.5, d and 8c, d). This fracturing in the lithosphere has probably played an important role in the construction and the dimension of volcanic edifices, facilitating the ascent and storage of magma, and thus the construction of polygenetic edifices that can last several million years. In the northern part of the Mozambique basin, investigation of seismic refraction data along profiles across the Mozambican margin (20140010 profile, Mueller and Jokat, 2017) located the crust-mantle boundary at a depth of about 15 km. Therefore, it seems reasonable to suggest that deep magma reservoirs might be located at this crust-mantle boundary (Fig. 10), as magmatic underplating beneath the oceanic crust is commonly associated with intraplate volcanism (e.g., Charvis et al., 1999; Fullea et al., 2015; Merz et al., 2019). After initial eruptions of basic magmas and increasing edifice load, magma would be stored in shallower reservoirs. Moderate to shallow depth magma chambers can have existed within the crust when the magma supply rate was high enough to provide

suitable thermal conditions. The morphology of the rift zones is an indicator of the existence of such high-level magma storage, at least during the main period of growth of Bassas da India and Jaguar Bank, allowing magma to be emplaced laterally from a shallow magma chamber into the rift zones. In contrast, the largest volcanic cones probably result from subvertical magma ascent from the mantle through the crust, bypassing the shallower storage zones.

We suggest that the well-developed NE-SW trends (Bassas da India - Jaguar Bank - Hall Bank, Figs 1c and 11) might result from long-lasting magmatic activity or high magma transfer rate, with volcanic shields being able to build rift zones fed by lateral transfer of magma from a storage system situated beneath the main shield. In contrast, the NW-SE trend (between Bassas da India and Europa Island, Figs 2 and 11), with seamounts and volcanic ridges whose morphology reveals the presence of many large monogenetic volcanic cones, might represent less mature stage of growth, with more frequent deep magma injections and rapid magma ascent.

e. Integration in the geodynanic colution of the Mozambique Channel

Our study demonstrates that magn. ascent is strongly controlled by large pre-existing crustal structures as shown, at different scales, by the NE-SW and NW-SE alignment of the main volcanic edifices (Figs 2, 10 and 11), the orientation of the volcanic ridges and faults, the alignment of the volcanic cores and the shape of the elongated cones. We suggest that these large pre-existing crust. structures controlling magma ascent correspond to the fault zones affecting the organic iithosphere of the Mozambique Basin, active since at least the Late Miocene, described by Deville et al. (2018). The NE-SW fault trend, parallel to the magnetic anomalies of the oceanic crust (Fig. 1a, König and Jokat, 2010; Leinweber and Jokat, 2012; Mueller and Jokat, 2017), corresponds to the still active Quathlamba seismic axis (Hartnady, 1990), related to southward movement of the Lwandle block relative to the Rovuma block (Saria et al., 2014). The NW-SE volcanic alignments in our study area show orientations close to the N160-180° fractures predominant to the north of Bassa da India (Deville et al., 2018), and probably controlled by the Davie Ridge system and the transform fracture zones affecting the Mozambique Basin (König and Jokat, 2010; Leinweber & Jokat, 2012).

Many authors consider the structures currently active in the Mozambique Channel as related to the progressive southward extension of the East African Rift System since the Oligocene (e.g. Mougenot et al., 1986; Kusky et al. 2010; Franke et al., 2015; MacGregor, 2015; Michon, 2016; Courgeon et al., 2018; Deville et al., 2018; O'Connor et al. 2019; Famin et al., 2020; Wiles et al., 2020; Vormann and Jokat, 2021b). The correlation between fault systems and earthquake epicenters is used by Deville et al. (2018) to suggest that the tectonically active zones in the Mozambique Channel, including the Davie Ridge, are directly connected to the eastern branch of the East African Rift System.

The Cenozoic volcanic systems within and around the Mozambique Channel (including Madagascar and the Mozambique Ridge) raise the question of their possible link with a southward extension of the East African Rift System (Breitance et al., 2017; Dorschel et al., 2018; Deville et al., 2018; Courgeon et al., 2018; Wiles of al., 2020). For the Bassas da India/Europa complex, the coexistence of active tacht systems and Oligo-Miocene to Pleistocene age volcanism argues for such a relationship. Such a context, where Neogene eruptive episodes are contemporaneous with teconic activity, is reminiscent of others EARS-related settings such as the Comoros archaphago (Feuillet et al., 2021; Tzevahirtzian et al., 2021) or the Miocene Rungwe Volcanic Frovince in the southern part of the Western Rift in Tanzania (Fig. 1a, Mesko et al., 2014). Geochemical and petrological data on the dredged rocks collected during the PAMELA-MOZ01 (Olu, 2014) and PAMELA-MOZ04 (Jouet and Deville, 2015) cruises will provide more information on the origin of the magma, and the potential connection of this color hism with the East African Rift System (Berthod et al. in preparation) and the superplant mantle tracked isotopically along Africa from from the Red Sea to the Indian Ocean (Connor et al., 2019).

6) Conclusion

New bathymetric mapping in the Bassas da India/Europa region in the Mozambique Channel, acquired during the 2014 PAMELA-MOZ1 and the 2015 PAMELA-MOZ04 cruises, provide new constraints on the Cenozoic volcanism emplaced on the surrounding seafloor. Our comprehensive geomorphological survey of the Bassas da India/Europa complex has enabled us to describe the underwater volcanic morphology of Bassas da India and Europa, and the Hall Bank, Jaguar Bank and Ptolemee seamounts. In addition, we discovered and described two new large edifices located immediately to the south of Bassas

da India and rising more than 900 m and 1500 m respectively, named here Pamela Seamount 1 and Pamela seamount 2. ⁴⁰Ar/³⁹Ar ages obtained for a number of dredged samples from lava flows together with data from the literature confirm that this volcanism covers a period from the Oligo-Miocene to the Pleistocene, and probably extends to the present day. The main building phases of the seamounts of the Bassas da India/Europa complex are Oligocene to Early Miocene in age (> 20 Ma). But volcanism continued during and after the growth of carbonate platforms on top of the main volcanic edifices, until the Late Miocene (8 – 10 Ma) and probably more recently, along the volcanic ridges and on drowned carbonate platforms as well.

Bathymetry and acoustic backscatter images clearly show that these volcanoes have volcanic ridges forming landforms whose orientations appear to be strongly controlled by regional tectonics. The morphology of these ridges and two presence of volcanic cones and faults indicate that they are volcanic rift zones, tyrical or many oceanic shield volcanoes. However, the presence of large volcanic cones along these volcanic ridges leads us to deduce the involvement of at least two levels of magine storage feeding these structures. The morphology of the rift zones is consistent with the existence of shallow magine storage zones, allowing magine to intrude laterally into the rift zones to feed fissure eruptions and building small volcanic cones and lava flows. In contrast, we suggest that the large volcanic cones are more likely to be the result of spotacic subvertical ascent of magine from a deep reservoir located in the mantle or at the back of the crust, bypassing more superficial storage areas.

The distribution and fortures of the main volcanoes, the orientation and differences in morphology of the volcanic riages, and the morphological properties of the 430 volcanic cones identified, allowed to characterize the two main trends, NE-SW and NW-SE, which are linked to structural fortures in the region. The NE-SW trend, with volcanic edifices topped by carbonate platforms and well-developed polygenetic rift zones, might result from long-term magmatic activity or a high magma transfer rate. The NW-SE trend that includes seamounts with less-developed volcanic ridges but larger volcanic cones, might represent a less mature stage of growth, with more frequent deep magma injections and rapid magma ascent. For both trends, the orientation of the rift zones, or volcanic ridges, close to the dominant NE-SW and NW-SE orientations, indicates that their development was influenced by the overall regional tectonic stress field or by inherited structures in the lithosphere.

Indeed, the Bassas da India/Europa complex is located on the Quathlamba seismic axis and on the Rovuma-Lwandle boundary characterized by the two main strikes of lithospheric

faults of N45 -80° and N160 -180° . Thus, all of these results converge toward a model in which magma ascent is strongly controlled by large pre-existing crustal structures associated with the opening of the Mozambique Basin and the movement of the Davie ridge, formed as a consequence of the breakup of Gondwana, and of the ongoing southward propagation of the East African Rift System. This potential link to the present-day kinematics of the East African Rift System and a possible superplume beneath southern Africa needs to be confirmed with geochemical and petrological data of the dredged rocks.

Acknowledgments

This work is part of the PAMELA (Passive Margin Fxpix ration Laboratory) research project. This research was co-funded by TOTAL and IFF. Ex ER as a part of the PAMELA (Passive Margin Exploration Laboratories) scientific project. The authors would like to thank Frances van Wyk de Vries for her review of the Inglish grammar. This is Laboratory of Excellence ClerVolc contribution number XXX.

References

- Acosta, J., Uchupi, E., Muñoz, A., Herranz, P., Palomo, C., Ballesteros, M., Group, Z.E.E.W., 2003a. Geologic evolution of the Conarian Islands of Lanzarote, Fuerteventura, Gran Canaria and La Gomera and comparison of landslides at these islands with those at Tenerife, La Palma and E. Hierro. Geophys. Canar. Islands 1–40. https://doi.org/10.1007/s11p01-004-1513-3
- Acosta, J., Uchupi, E. S. nith. D., Muñoz, A., Herranz, P., Palomo, C., Llanes, P., Ballesteros, M., Group, Z.E.E.W. 2003b. Comparison of volcanic rifts on La Palma and El Hierro, Canary Islands and the island of Hawaii. Geophys. Canar. Islands 59–90. https://doi.org/10.1007/s11001-004-1162-6.
- Angevine, C.L., Turcotte, D.L., Ockendon, J.R., 1984. Geometrical form of aseismic ridges, volcanoes, and seamounts. J. Geophys. Res. Solid Earth 89, 11287–11292. https://doi.org/10.1029/JB089iB13p11287
- Baby, G., Guillocheau, F., Braun, J., Robin, C., Dall'Asta, M., 2020. Solid sedimentation rates history of the Southern African continental margins: Implications for the uplift history of the South African Plateau. Terra Nova, 32(1), 53-65.
- Bachèlery, P., Morin, J., Villeneuve, N., Soulé, H., Nassor, H., Ali, A.R., 2016. Structure and eruptive history of Karthala volcano, in: Active Volcanoes of the Southwest Indian

- Ocean. Springer, pp. 345–366.
- Bassias, Y., 1992. Petrological and geochemical investigation of rocks from the Davie Fracture Zone (Mozambique Channel) and some tectonic implications. J. African Earth Sci. (and Middle East) 15, 321–339. https://doi.org/10.1016/0899-5362(92)90018-8
- Bassias, Y., & Bertagne, R., 2015. Study updates uplift-erosion correlation, Davie fracture zone. Oil & Gas Journal, 113(9), 64-75.
- Bassias, Y., & Leclaire, L., 1990. The Davie Ridge in the Mozambique Channel: Crystalline basement and intraplate magmatism. Neues Jahrbuch für Geologie und Paläontologie-Monatshefte, 67-90.
- Ben Avraham, Z., Hartnady, C.J.H., Le Roex, A.P., 1995. Neotratoric activity on continental fragments on the Southwest Indian Ocean: Agulhas Plota and Mozambique Ridge. J. Geophys. Res. 100, 6199–6211. https://doi.org/10.1020/04JB02881
- Bernard, A., Munschy, M., Rotstein, Y., & Sauter, D. 2075. Refined spreading history at the Southwest Indian Ridge for the last 96 Ma, with the aid of satellite gravity data. Geophysical Journal International, 162(3), 165-178.
- Berthod C, Médard E, Bachèlery P, Gurio'T, L' Muro A, Peltier A, Komorowski J, Benbakkar M, Devidal J, Langlade J, Tesson P, Boudon G, Rose-Koga E, Deplus C, Le Friant A, Bickert M, Nowak S, Thron I, Burckel P, Hidalgo S, Jorry S, Fouquet Y, Feuillet N (2021) The 2018-ongoing Mayotte submarine eruption: magma migration imaged by petrological mouroring. Earth Planet Sci Lett 571:117085. https://doi.org/10.1016/j.epsl. 2021. 117085
- Berthod, C., Zaragosi, S., Fanir, V., 2021b. SCRATCH cruise: Sampling in the Comoros Region: Anthrop. at. a., Tectonics, volcanism, and Climate Hypotheses, NV Marion Dufresne II. https://doi.org/10.17600/18002274
- Bonatti, E., Harrison, C.G.A., 1988. Eruption styles of basalt in oceanic spreading ridges and seamounts: Effect of magma temperature and viscosity. J. Geophys. Res. Solid Earth 93, 2967–2980. https://doi.org/10.1029/JB093iB04p02967
- Bouchard, C., Crumplin, W., 2011. Two faces of France: 'France of the Indian Ocean',' France in the Indian Ocean.' J. Indian Ocean Reg. 7, 161–182. https://doi.org/10.1080/19480881.2011.637423
- Bouhifd, M.A., Richet, P., Besson, P., Roskosz, M., Ingrin, J., 2004. Redox state, microstructure and viscosity of a partially crystallized basalt melt. Earth Planet. Sci. Lett. 218, 31–44. https://doi.org/10.1016/S0012-821X(03)00641-1

- Breitzke, M., Wiles, E., Krocker, R., Watkeys, M.K., Jokat, W., 2017. Seafloor morphology in the Mozambique Channel: evidence for long-term persistent bottom-current flow and deep-reaching eddy activity. Mar. Geophys. Res. 38, 241–269. https://doi.org/10.1007/s11001-017-9322-7
- Calais, E., Hartnady, C., Ebinger, C., Nocquet, J.M., 2006. Kinematics of the East African Rift from GPS and earthquake slip vector data. In: Yirgu, G., Ebinger, C.J., Maguire, P.K.H. (Eds.), Structure and Evolution of the Rift Systems Within the Afar Volcanic Province, Northeast Africa. In: Geol. Soc. (Lond.) Spec. Publ., vol. 259, pp. 9–22.
- Casalbore, D., 2018. Volcanic islands and seamounts, in: Submarine Geomorphology. Springer, pp. 333–347. https://doi.org/10.1007/978-3-319 57852-1_17
- Casalbore, D., Romagnoli, C., Pimentel, A., Quartau, R., Casas, D., Ercilla, G., Hipólito, A., Sposato, A., Chiocci, F.L., 2015. Volcanic, tectonic and mass-wasting processes offshore Terceira Island (Azores) revealed by high-resolution seafloor mapping. Bull. Volcanol. 77, 24. https://doi.org/10.1007/s00445-015-090f-3
- Castelino, J. A., Eagles, G., Jokat, W., 2016. An via ous bathymetry and palaeobathymetric models of the Mozambique Basin and Risca Larsen Sea. Earth and Planetary Science Letters, 455, 25-37. https://doi.org/10.016/j.epsl.2016.09.018
- Cesca, S., Letort, J., Razafindrakoto, H. T., Heimann, S., Rivalta, E., Isken, M.P., Nikkhoo, M., Passarelli, L., Petersen, G.M. Cotton, F., Dahm, T., 2020. Drainage of a deep magma reservoir near Mayo te interred from seismicity and deformation. Nat. Geosci. 13, 87–93. https://doi.org/10.1038/s41561-019-0505-5
- Charvis, P., Laesanpura, A. Callart, J., A., H., Lépine, J.-C., de Voogd, B., Minshull, T., Hello, Y., Pontona, P., 1999. Spatial distribution of hotspot material added to the lithosphere under La Reunion, from wide-angle seismic data. J. Geophys. Res. 104, 2875–2893. https://doi.org/10.1029/98JB02841
- Chevrel, M.O., Baratoux, D., Hess, K.-U., Dingwell, D.B., 2014. Viscous flow behavior of tholeitic and alkaline Fe-rich martian basalts. Geochim. Cosmochim. Acta 124, 348–365. https://doi.org/10.1016/j.gca.2013.08.026
- Chorowicz, J., 2005. The east African rift system. J. African Earth Sci. 43, 379–410. https://doi.org/10.1016/j.jafrearsci.2005.07.019
- Clague, D.A., Paduan, J.B., Caress, D.W., Moyer, C.L., Glazer, B.T., Yoerger, D.R., 2019. Structure of Lō 'ihi Seamount, Hawai 'i and Lava Flow Morphology From High-Resolution Mapping. Front. Earth Sci. 7, 58. https://doi.org/10.3389/feart.2019.00058

- Clague, D.A., Dixon, J.E., 2000. Extrinsic controls on the evolution of Hawaiian ocean island volcanoes. Geochemistry, Geophys. Geosystems 1. https://doi.org/10.1029/1999GC000023
- Class, C., Goldstein, S.L., Altherr, R., Bachèlery, P., 1998. The process of plume–lithosphere interactions in the ocean basins—the case of Grande Comore. J. Petrol. 39, 881–903. https://doi.org/doi.org/10.1093/petroj/39.5.881
- Coffin, M.F., Rabinowitz, P.D., 1987. Reconstruction of Madagascar and Africa: evidence from the Davie fracture zone and western Somali basin. J. Geophys. Res. Solid Earth 92, 9385–9406. https://doi.org/10.1029/JB092iB09p09385
- Counts, J.W., Jorry, S.J., Leroux, E., Miramontes, E., Jouet, G., 2018. Sedimentation adjacent to atolls and volcano-cored carbonate platforms in the Mozambique Channel (SW Indian Ocean). Mar. Geol. 404, 41–59. https://doi.org/10.1016/j.margeo.2018.07.003
- Courgeon, S., 2017. Cenozoic evolution of isolated carbonate platforms from the Mozambique Channel (SW Indian Ocean): development and controls in active geodynamic settings. Aix-Marseille.
- Courgeon, S., Bachèlery, P., Jouet, G., Jor, y, S.J. Bou, E., BouDagher-Fadel, M.K., Révillon, S., Camoin, G., Poli, E., 2018. The on hore east African rift system: new insights from the Sakalaves seamounts (Davie R. 19e, SW Indian Ocean). Terra Nov. 30, 380–388. https://doi.org/10.1111/ter.12353
- Courgeon, S., Jorry, S.J., Jouet, C. Camoin, G., BouDagher-Fadel, M.K., Bachèlery, P., Caline, B., Boichard, R., Revillon, S., Thomas, Y., 2017. Impact of tectonic and volcanism on the Neogens evolution of isolated carbonate platforms (SW Indian Ocean). Sediment. Geol. 255, 114–131. https://doi.org/10.1016/j.sedgeo.2017.04.008
- Courgeon, S., Jorry, S.J. Camoin, G.F., BouDagher-Fadel, M.K., Jouet, G., Révillon, S., Bachèlery, P., Pelleter, E., Borgomano, J., Poli, E., 2016. Growth and demise of Cenozoic isolated carbonate platforms: New insights from the Mozambique Channel seamounts (SW Indian Ocean). Mar. Geol. 380, 90–105. https://doi.org/10.1016/j.margeo.2016.07.006
- Cox, K.G., 1992. Karoo igneous activity, and the early stages of the break-up of Gondwanaland. Geol. Soc. London, Spec. Publ. 68, 137–148. https://doi.org/10.1144/GSL.SP.1992.068.01.09
- Crisp JA 1984 Rates of magma emplacement and volcanic output. J Volcanol Geotherm Res 20:177–211. https://doi.org/10.1016/0377-0273(84)90039-8

- Davis, J.K., Lawver, L.A., Norton, I.O., Gahagan, L.M., 2016. New Somali Basin magnetic anomalies and a plate model for the early Indian Ocean. Gondwana Res. 34, 16–28. https://doi.org/10.1016/j.gr.2016.02.010.
- Debeuf, D., 2009. Étude de l'évolution volcano-structurale et magmatique de Mayotte, Archipel des Comores, océan Indien: approches structurale, pétrographique, géochimique et géochronologique.
- Debeuf, D., Bachèlery, P., Sigmarsson, O., 2003. Two contemporaneous magma series on Mayotte Island, Comores Archipelago, Indian Ocean, in: EGS-AGU-EUG Joint Assembly, p. 9625.
- Déprez, A., Doubre, C., Masson, F., Ulrich, P., 2013. Seismic and areismic deformation along the East African Rift System from a reanalysis of the GDS mocity field of Africa. Geophys. J. Int. 193, 1353–1369.
- Deville, E., Marsset, T., Courgeon, S., Jatiault, R., Ponte, J.-P., Thereau, E., Jouet, G., Jorry, S.J., Droz, L., 2018. Active fault system across the Creanic lithosphere of the Mozambique Channel: Implications for the Natia–Somalia southern plate boundary. Earth Planet. Sci. Lett. 502, 210–220 natps.//doi.org/10.1093/gji/ggt085
- Dieterich, J., 1988. Growth and Persistence of Hawaiian Volcanic Rift Zones. J. Geophys. Res. 93, 4258–4270. https://doi.org/10.1029/JB093iB05p04258
- Dorschel, B., Jensen, L., Arndt, J.E., Frummer, G., De Haas, H., Fielies, A., Franke, D., Jokat, W., Krocker, R., Kroch, D., 2018. The Southwest Indian Ocean Bathymetric Compilation (swIOBC). Geochemistry, Geophys. Geosystems 19, 968–976. https://doi.org/10.1002/2017GC007274
- Eagles, G., König, M., 2029 A model of plate kinematics in Gondwana breakup. Geophys. J. Int. 173, 703–717. https://doi.org/10.1111/j.1365-246X.2008.03753.x
- Ebinger, C., 2012. Evolution of the Cenozoic East African Rift System: cratons, plumes and continental breakup, in: Regional Geology and Tectonics: Phanerozoic Rift Systems and Sedimentary Basins. Elsevier Boston, pp. 132–162.
- Emerick, C.M., 1985. Geochronology and geochemistry of lavas from the Comores Islands and northern Madagascar [Ph. D. dissert.]. Oregon State Univ., Corvallis.
- Emerick, C.M., Duncan, R.A., 1982. Age progressive volcanism in the Comores Archipelago, western Indian Ocean and implications for Somali plate tectonics. Earth Planet. Sci. Lett. 60, 415–428. https://doi.org/10.1016/0012-821X(82)90077-2
- Famin, V., Michon, L., Bourhane, A., 2020. The Comoros archipelago: a right-lateral

- transform boundary between the Somalia and Lwandle plates. Tectonophysics 789, 228539. https://doi.org/10.1016/j.tecto.2020.228539
- Feuillet, N., Jorry, S., Crawford, W.C. et al. 2021. Birth of a large volcanic edifice offshore Mayotte via lithosphere-scale dyke intrusion. Nat. Geosci. 14, 787–795. https://doi.org/10.1038/s41561-021-00809-x
- Fialko, Y.A., Rubin, A.M., 1999. What controls the along-strike slopes of volcanic rift zones?

 J. Geophys. Res. Solid Earth 104, 20007–20020. https://doi.org/10.1029/1999JB900143
- Fink, J.H., Griffiths, R.W., 1990. Radial spreading of viscous-gravity currents with solidifying crust. J. Fluid Mech. 221, 485–509.
- Fornari, D.J., Perfit, M.R., Allan, J.F., Batiza, R., Haymon, R. Parche, A., Ryan, W.B.F., Smith, T., Simkin, T., Luckman, M.A., 1988. Geochemical and structural studies of the Lamont seamounts: seamounts as indicators of man le processes. Earth Planet. Sci. Lett. 89, 63–83. https://doi.org/10.1016/0012-821X(85)90033-7
- Franke, D., Jokat, W., Ladage, S., Stollhofen, H., Klinke, J., Lutz, R., Mahanjane, E.S., Ehrhardt, A., Schreckenberger, B., 2015. The original fishere East African Rift System: Structural framework at the toe of a provential rift. Tectonics 34, 2086–2104. https://doi.org/10.1002/2015TC00392.
- Fullea, J., Camacho, A.G., Negredo, A.M., Fernández, J., 2015. The Canary Islands hot spot: New insights from 3D coupled *ge* or nysical–petrological modelling of the lithosphere and uppermost mantle. Eart. Planet. Sci. Lett. 409, 71–88. https://doi.org/10.1016/j.psi.2014.10.038
- Gee, M.J.R., Masson, D.G. Wats, A.B., Mitchell, N.C., 2001. Offshore continuation of volcanic rift zone. E¹ Fierro, Canary Islands. J. Volcanol. Geotherm. Res. 105, 107–119. https://doi.org/1J.1016/S0377-0273(00)00241-9
- Geist, D., Diefenbach, B.A., Fornari, D.J., Kurz, M.D., Harpp, K., Blusztajn, J., 2008. Construction of the Galápagos platform by large submarine volcanic terraces. Geochemistry, Geophys. Geosystems 9. https://doi.org/10.1029/2007GC001795
- Geist, D.J., Fornari, D.J., Kurz, M.D., Harpp, K.S., Adam Soule, S., Perfit, M.R., Koleszar, A.M., 2006. Submarine Fernandina: Magmatism at the leading edge of the Galápagos hot spot. Geochemistry, Geophys. Geosystems 7. https://doi.org/10.1029/2006GC001290
- Gregg, T.K.P., Fink, J.H., 2000. A laboratory investigation into the effects of slope on lava flow morphology. J. Volcanol. Geotherm. Res. 96, 145–159. https://doi.org/10.1016/S0377-0273(99)00148-1

- Grimison, N.L., Chen, W.P., 1988. Earthquakes in Davie Ridge–Madagascar region and the southern Nubian–Somalian plate boundary. J. Geophys. Res. 93, 10,439–10,450.
- Hansen, S.E., Nyblade, A.A., Benoit, M.H., 2012. Mantle structure beneath Africa and Arabia from adaptively parameterized P-wave tomography: Implications for the origin of Cenozoic Afro-Arabian tectonism. Earth Planet. Sci. Lett. 319, 23–34. https://doi.org/10.1016/j.epsl.2011.12.023
- Harpp, K.S., Fornari, D.J., Geist, D.J., Kurz, M.D., 2003. Genovesa Submarine Ridge: A manifestation of plume-ridge interaction in the northern Galápagos Islands.
 Geochemistry, Geophys. Geosystems 4. https://doi.org/10/1029/2003GC000531
- Hartnady, C. J. H., 1985. Uplift, faulting, seismicity, thermal spring and possible incipient volcanic activity in the Lesotho-Natal Region, SE Africa: The Quathlamba Hotspot Hypothesis. Tectonics, 4(4), 371-377.
- Hartnady, C.J.H., 1990. Seismicity and plate boundar / evolution in southeastern Africa. South African J. Geol. 93, 473–484.
- Hartnady, CJH, Ben-Avraham, Z., Rogers, J., 1992. Deep-ocean basins and submarine rises off the continental margin of south-er.st rn Africa: new geological research. S. Afr. J. Sci. 88 (11-12), 534–539.
- Heirtzler, J. R., & Burroughs, R. H., 1971. Madagascar's paleoposition: new data from the Mozambique Channel. Science, 174 (4008), 488-490.
- Jokat, W., 2014. The expedition of the research vessel 'Sonne' to the Mozambique Basin in 2014 (SO-230). Alfred-Wegoner-Institut, Helmholtz-Zentrum für Polar- und Meeresforschung, 125 http://epic.awi.de.
- Jokat, W., 2009. The Croc line of the research vessel Pelagia to the natal basin and the Mozambique ridge in 2009 (Project AISTEK III). Alfred-Wegener-Institut für Polar- und Meeresforschung, 67, http://epic.awi.de.
- Jokat, W, 2006. Southeastern Atlantic and southwestern Indian Ocean: reconstruction of the sedimentary and tectonic development since the Cretaceous AISTEK-II: Mozambique Ridge and Mozambique Basin. Berichte zur Polarforsch. 521.
- Jokat, W., Boebel, T., König, M., Meyer, U., 2003. Timing and geometry of early Gondwana breakup. J. Geophys. Res. Solid Earth 108. https://doi.org/10.1029/2002JB001802
- Jorry, S., 2014. PTOLEMEE cruise, RV L'Atalante.
- Jorry, S.J., Camoin, G.F., Jouet, G., Le Roy, P., Vella, C., Courgeon, S., Prat, S., Fontanier, C., Paumard, V., Boulle, J., 2016. Modern sediments and Pleistocene reefs from isolated

- carbonate platforms (Iles Eparses, SW Indian Ocean): a preliminary study. Acta Oecologica 72, 129–143. https://doi.org/10.1016/j.actao.2015.10.014
- Jouet, G., Deville, E., 2015. PAMELA-MOZ04 cruise. Pourquoi pas? https://doi.org/https://doi.org/10.17600/15000700
- Klimke, J., Franke, D., Mahanjane, E.S. & Leitchenkov, G., 2018. Tie points for Gondwana reconstructions from a structural interpretation of the Mozambique Basin, East Africa and the Riiser-Larsen Sea, Antarctica, Solid Earth, 9, 25–37. https://doi.org/10.5194/se-9-25-2018
- Klimke, J., Franke, D., Gaedicke, C., Schreckenberger, B., Schnabel, M., Stollhofen, H., Rose, J., Chaheire, M., 2016. How to identify oceanic crust —Evidence for a complex break-up in the Mozambique Channel, off East Africa Tectnophysics, 693, 436-452. https://doi.org/10.1016/j.tecto.2015.10.012
- König, M., Jokat, W., 2006. The mesozoic breakup of the weddell sea. Journal of Geophysical Research: Solid Earth, 111(B12). https://doi.org/10.1929/2005JB004035
- König, M., Jokat, W., 2010. Advanced insights i wo nagmatism and volcanism of the Mozambique Ridge and Mozambique Lash, in the view of new potential field data. Geophys. J. Int. 180, 158–180. https://oi.org/10.1111/j.1365-246X.2009.04433.x
- Kusky, T.M., Toraman, E., Raharimahe, T., Rasoazanamparany, C., 2010. Active tectonics of the Alaotra–Ankay Graben System, Madagascar: possible extension of Somalian–African diffusive plate boundary. Gondwana Res 18:274–294
- Leclaire, L., Bassias, Y., Clocchiatti, M., Segoufin, J., 1989. La Ride de Davie dans le Canal de Mozambique: approcae stratigraphique et géodynamique. CR Acad. Sci.(Paris, série 2) 308, 1077–1062.
- Leinweber, V.T., Jokat, V., 2012. The Jurassic history of the Africa–Antarctica corridor—new constraints from magnetic data on the conjugate continental margins.

 Tectonophysics 530, 87–101. https://doi.org/10.1016/j.tecto.2011.11.008
- Leinweber, V.T., Klingelhoefer, F., Neben, S., Reichert, C., Aslanian, D., Matias, L., Heyde, I., Schreckenberger, B., Jokat, W., 2013. The crustal structure of the Central Mozambique continental margin—Wide-angle seismic, gravity and magnetic study in the Mozambique Channel, Eastern Africa. Tectonophysics 599, 170–196. https://doi.org/10.1016/j.tecto.2013.04.015
- Lemoine, A., Briole, P., Bertil, D., Roullé, A., Foumel, M., THINON, I., Raucoules, D., Michele, M. de, Valty, P., 2020. The 2018-2019 seismo-volcanic crisis east of Mayotte,

- Comoros islands: seismicity and ground deformation markers of an exceptional submarine eruption. https://doi.org/10.31223/osf.io/d46xj
- Leroux, E., Counts, J., Jorry, S., Jouet, G., Révillon, S., Boudagher-Fadel, M.K., Courgeon, S., Berthod, C., Ruffet, G., Bachèlery, P., 2020. Evolution of the glorieuses seamount in the sw indian ocean and surrounding deep somali basin since the cretaceous. Mar. Geol. https://doi.org/10.1016/j.margeo.2020.106202
- Levin, N., Beger, M., Maina, J., McClanahan, T., Kark, S., 2018. Evaluating the potential for transboundary management of marine biodiversity in the Western Indian Ocean.

 Australas. J. Environ. Manag. 25, 62–85.

 https://doi.org/10.1080/14486563.2017.1417167
- Liebske, C., Behrens, H., Holtz, F., Lange, R.A., 2003. The implicance of pressure and composition on the viscosity of andesitic melts. Geochim. Cosmochim. Acta 67, 473–485. https://doi.org/10.1016/S0016-7037(02)01139-0
- Lipman, P.W., Calvert, A.T., 2011. Early growth of Vonc a volcano and formation of long Hawaiian rift zones. Geology 39, 659–662. b/sp://doi.org/10.1130/G31929.1
- Llanes, P., Herrera, R., Gómez, M., Muño J., A., Acosta, J., Uchupi, E., Smith, D., 2009.

 Geological evolution of the volcanic L. and La Gomera, Canary Islands, from analysis of its geomorphology. Mar. Geol. 264, 123–139.

 https://doi.org/10.1016/j.margeo./2019.05.001
- Lonsdale, P., 1989. A geomorphe ogical reconnaissance of the submarine part of the East Rift Zone of Kilauea Volcane. H. waii. Bull. Volcanol. 51, 123–144. https://doi.org/10.1007/p5/J1081981
- MacDonald, G.A., 1972. Volcanoes, Prentice H. ed. New Jersey.
- Macgregor, D., 2015. History of the development of the East African Rift System: a series of interpreted maps through time. J. African Earth Sci. 101, 232–252. https://doi.org/10.1016/j.jafrearsci.2014.09.016
- Mahanjane, E. S., 2014. The Davie Fracture Zone and adjacent basins in the offshore Mozambique Margin A new insights for the hydrocarbon potential. Marine and Petroleum Geology, 57, 561-571. https://doi.org/10.1016/j.marpetgeo.2014.06.015
- Mahanjane, E.S., 2012. A geotectonic history of the northern Mozambique Basin including the Beira High A contribution for the understanding of its development. Mar. Pet. Geol. 36, 1–12. https://doi.org/10.1016/j.marpetgeo.2012.05.007
- Mark, R.K., Moore, J.G., 1987. Slopes of the Hawaiian ridge. US Geol. Surv. Prof. Pap 1350,

- 101–107.
- Martin, A.K., Hartnady, C.J.H., 1986. Plate tectonic development of the South West Indian Ocean: a revised reconstruction of East Antarctica and Africa. J. Geophys. Res. 91, 4767–4786. https://doi.org/10.1029/JB091iB05p04767.
- McClanahan, T.R., Friedlander, A.M., Graham, N.A.J., Chabanet, P., Bruggemann, J.H., 2021. Variability in coral reef fish baseline and benchmark biomass in the central and western Indian Ocean provinces. Aquat. Conserv. Mar. Freshw. Ecosyst. 31, 28–42. https://doi.org/10.1002/aqc.3448
- Merz, D.K., Caplan-Auerbach, J., Thurber, C.H., 2019. Seismicity and Velocity Structure of Lō'ihi Submarine Volcano and Southeastern Hawai'i. J. Cappinys. Res. Solid Earth 124, 11380–11393. https://doi.org/10.1029/2019JB018168
- Mesko, G.T., Class, C., Maqway, M.D., Boniface, N., Manyo, S., Hemming, S.R., 2014. The timing of early magmatism and extension in the Southern East African rift: tracking geochemical source variability with 40 Ar/39 Ar geochemology at the Rungwe Volcanic Province, SW Tanzania, in: AGU Fall Mee ir.g Abstracts. pp. V51A-4730.
- Michon, L., 2016. The volcanism of the C in proparation archipelago integrated at a regional scale, in: Active Volcanoes of the Southwes. (ndian Ocean. Springer, pp. 333–344. https://doi.org/10.1007/978-3-642-21395-0_21
- Michon, L., Saint-Ange, F., Bachele, y. F., Villeneuve, N., Staudacher, T., 2007. Role of the structural inheritance of the sceanic lithosphere in the magmato-tectonic evolution of Piton de la Fournaise volvano (La Réunion Island). J. Geophys. Res. Solid Earth 112, 1–21. https://doi.org/10/1029/2006JB004598
- Miramontes, E., Penver, P. Zierens, R., Droz, L., Toucanne, S., Jorry, S.J., Jouet, G., Pastor, L., Jacinto, R.S., Gaillot, A., 2019. The influence of bottom currents on the Zambezi Valley morphology (Mozambique Channel, SW Indian Ocean): In situ current observations and hydrodynamic modelling. Mar. Geol. 410, 42–55. https://doi.org/10.1016/j.margeo.2019.01.002
- Mitchell, N.C., Masson, D.G., Watts, A.B., Gee, M.J.R., Urgeles, R., 2002. The morphology of the submarine flanks of volcanic ocean islands: a comparative study of the Canary and Hawaiian hotspot islands. J. Volcanol. Geotherm. Res. 115, 83–107. https://doi.org/10.1016/S0377-0273(01)00310-9
- Mitchell, N.C., Stretch, R., Oppenheimer, C., Kay, D., Beier, C., 2012. Cone morphologies associated with shallow marine eruptions: east Pico Island, Azores. Bull. Volcanol. 74,

- 2289–2301. https://doi.org/10.1007/s00445-012-0662-5
- Mougenot, D., Recq, M., Virlogeux, P., Lepvrier, C., 1986. Seaward extension of the East African rift. Nature 321, 599. https://doi.org/10.1038/321599a0
- Mueller, C.O., Jokat, W., 2019. The initial Gondwana break-up: a synthesis based on new potential field data of the Africa-Antarctica Corridor. Tectonophysics 750, 301–328. https://doi.org/10.1016/j.tecto.2018.11.008
- Mueller, C.O., Jokat, W., 2017. Geophysical evidence for the crustal variation and distribution of magmatism along the central coast of Mozambique. Tectonophysics 712, 684–703. https://doi.org/10.1016/j.tecto.2017.06.007
- Mueller, C.O., Jokat, W., Schreckenberger, B., 2016. The crustal structure of Beira High, central Mozambique—combined investigation of wide angle seismic and potential field data. Tectonophysics 683, 233–254. https://doi.org/10.1016/j.tecto.2016.06.028.
- Mukhopadhyay, R., Batiza, R., 1994. Basinal seamounts and seamount chains of the central Indian Ocean: Probable near-axis origin from a fast spreading ridge. Mar. Geophys. Res. 16, 303–314. https://doi.org/10.1007/BF01.74747
- Mukhopadhyay, R., Khadge, N.H., 1990. See mounts in the Central Indian Ocean Basin: indicators of the Indian plate moveme. Proc. Indian Acad. Sci. Planet. Sci. 99, 357–365.
- Mullins HT and Hine AC (1989) Scall aped bank margins: Beginning of the end for carbonate platforms? Geology 17 (1) 19-35
- Navarro, a., Lourenço, N., Charovicz, J., Miranda, J.M., Catalão, J., 2009. Analysis of geometry of volcanoes and faults in Terceira Island (Azores): Evidence for reactivation tectonics at the EVIK/AFR plate boundary in the Azores triple junction. Tectonophysics 465, 98–113. https://doi.org/10.1016/j.tecto.2008.10.020
- Nguyen, L.C., Hall, S.A., Bird, D.E., Ball, P.J., 2016. Reconstruction of the East Africa and Antarctica continental margins. J. Geophys. Res. Solid Earth 121, 4156–4179. https://doi.org/10.1002/2015JB012776.
- Norton, I.O., Sclater, J.G., 1979. A model for the evolution of the Indian Ocean and the breakup of Gondwanaland. J. Geophys. Res. 84, 6803–6830. https://doi.org/10. 1029/JB084iB12p06803.
- Nougier, J., Cantagrel, J.M., Karche, J.P., 1986. The Comores archipelago in the western Indian Ocean: volcanology, geochronology and geodynamic setting. J. African Earth Sci. 5, 135–144. https://doi.org/10.1016/0899-5362(86)90003-5

- O'Connor, J.M., Jokat, W., Regelous, M., Kuiper, K.F., Miggins, D.P., Koppers, A.A.P., 2019. Superplume mantle tracked isotopically the length of Africa from the Indian Ocean to the Red Sea. Nat. Commun. 10, 1–13. https://doi.org/10.1038/s41467-019-13181-7
- Olu, K., 2014. PAMELA-MOZ01 cruise, RV L'Atalante. https://doi.org/10.17600/14001000
- Pelleter, A.-A., Caroff, M., Cordier, C., Bachèlery, P., Nehlig, P., Debeuf, D., Arnaud, N., 2014. Melilite-bearing lavas in Mayotte (France): An insight into the mantle source below the Comores. Lithos 208, 281–297. https://doi.org/10.1016/j.lithos.2014.09.012
- Phethean, J.J.J., Kalnins, L.M., van Hunen, J., Biffi, P.G., Davies, R.J., McCaffrey, K.J.W., 2016. Madagascar's escape from Africa: a high-resolution plate reconstruction for the Western Somali Basin and implications for supercontiners dispersal. Geochem. Geophys. Geosyst. 17, 2825–2834. https://doi.org/10.1002/2J16GC006624.
- Ponte, J. P., Robin, C., Guillocheau, F., Popescu, S., Suc J. P., Dall'Asta, M., Melinte-Dobrinescu, M.C., Bubik, M, Dupont, G., Gaillo., J., 2019. The Zambezi delta (Mozambique Channel, East Africa): High resolution dating combining bio-orbital and seismic stratigraphies to determine climate (rall eoprecipitation) and tectonic controls on a passive margin. Marine and Petrolean Geology, 105, 293-312. https://doi.org/10.1016/j.marpetgeo.2018.07.017
- Quidelleur, X., Michon, L., Famin, V., Ceffray, M. C., Danišík, M., Gardiner, N., Rusquet, A., Zakaria, M. G., 2022. Holoce ie volcanic activity in Anjouan Island (Comoros archipelago) revealed by ne. Cassignol-Gillot groundmass K–Ar and 14C ages.

 Quaternary Geochronology, 57, 101236. https://doi.org/10.1016/j.quageo.2021.101236
- Rabinowitz, P.D., Coffin, M.T., Falvey, D., 1983. The separation of Madagascar and Africa. Science (80-.). 220, 57-69.
- Raillard, S., 1990. Les Marges de l'Afrique de l'Est et les Zones de Fracture Associées:

 Chaine Davie et Ride du Mozambique (PhD Thesis). Université Pierre et Marie Curie
 Paris VI.
- Rappaport, Y., Naar, D.F., Barton, C.C., Liu, Z.J., Hey, R.N., 1997. Morphology and distribution of seamounts surrounding Easter Island. J. Geophys. Res. Solid Earth 102, 24713–24728. https://doi.org/10.1029/97JB01634
- Reeves, C.V., 2018. The development of the East African margin during Jurassic and Lower Cretaceous times: a perspective from global tectonics. Pet. Geosci. 24, 41–56. https://doi.org/10.1144/petgeo2017-021.
- Reeves, C.V., Teasdale, J.P., Mahanjane, E.S., 2016. Insight into the Eastern Margin of Africa

- from a new tectonic model of the Indian Ocean. Geol. Soc. Lond. Spec. Publ. 431, 1–24. https://doi.org/10.1144/SP431.12.
- Reeves, C., 2014. The position of Madagascar within Gondwana and its movements during Gondwana dispersal. J. African Earth Sci. 94, 45–57. https://doi.org/10.1016/j.jafrearsci.2013.07.011
- Reeves, C., De Wit, M., 2000. Making ends meet in Gondwana: retracing the transforms of the Indian Ocean and reconnecting continental shear zones. Terra Nov. 12, 272–280. https://doi.org/10.1046/j.1365-3121.2000.00309.x
- Renne, P.R., Balco, G., Ludwig, K.R., Mundil, R., Min, K., 20¹1. Response to the comment by WH Schwarz et al. on "Joint determination of 40K decay constants and 40Ar*/40K for the Fish Canyon sanidine standard, and improved accuracy for 40Ar/39Ar geochronology" by PR Renne et al.(2010). Geochin. Commochim. Acta 75, 5097–5100.
- Renne, P.R., Mundil, R., Balco, G., Min, K., Ludwig, K.P., 2010. Joint determination of 40K decay constants and 40Ar*/40K for the Fish Car.yon, sanidine standard, and improved accuracy for 40Ar/39Ar geochronology. Geochem. Cosmochim. Acta 74, 5349–5367. https://doi.org/10.1016/j.gca.2010.06.017
- Renne, P.R., Swisher, C.C., Deino, A.L., K. rner, D.B., Owens, T.L., DePaolo, D.J., 1998.

 Intercalibration of standards, absolute ages and uncertainties in 40Ar/39Ar dating. Chem.

 Geol. 145, 117–152. https://doi.org/10.1016/S0009-2541(97)00159-9
- Romagnoli, C., Belvisi, V., Innangi, S., Di Martino, G., Tonielli, R. 2020. New insights on the evolution of the Linosa volcano (Sicily Channel) from the study of its submarine portions, Marine Geology, 2020, 419, pp. 1 12. 10.1016/j.margeo.2019.106060
- Romer, R.H.W., Beier, C., Lase, K.M., Hübscher, C., 2018. Correlated changes between volcanic structures and magma composition in the Faial volcanic system, Azores. Front. Earth Sci. 6, 78. https://doi.org/10.3389/feart.2018.00078
- Rowden, A.A., Clark, M.R., Wright, I.C., 2005. Physical characterisation and a biologically focused classification of "seamounts" in the New Zealand region. New Zeal. J. Mar. Freshw. Res. 39, 1039–1059. https://doi.org/10.1080/00288330.2005.9517374
- Rubin, K.H., Soule, S.A., Chadwick, W.W., Fornari, D.J., Clague, D.A., Embley, R.W., Baker, E.T., Perfit, M.R., Caress, D.W., Dziak, R.P., 2012. Volcanic eruptions in the deep sea. Oceanography 25, 142–157.
- Ruffet, G., Gruau, G., Ballèvre, M., Féraud, G., Philippot, P., 1997. Rb/Sr and 40Ar/39Ar laser probe dating of high-pressure phengites from the Sesia zone (Western Alps):

- underscoring of excess argon and new age constraints on the high-pressure metamorphism. Chem. Geol. 141, 1–18. https://doi.org/10.1016/S0009-2541(97)00052-1
- Ruffet, G., Féraud, G., Balèvre, M., Kiénast, J.-R., 1995. Plateau ages and excess argon in phengites: an 40Ar/ 39Ar laser probe study of Alpine micas (Sesia Zone, Western Alps, northern Italy). Chem. Geol. 121, 327–343. https://doi.org/10.1016/0009-2541(94)00132-R
- Ruffet, G., Féraud, G., Amouric, M., 1991. Comparison of 40Ar/39Ar conventional and laser dating of biotites from the North Trégor Batholith. Geochim. Cosmochim. Acta 55, 1675–1688. https://doi.org/10.1016/0016-7037(91)90138-U
- Saria, E., Calais, E., Stamps, D.S., Delvaux, D., Hartnady, C.J II 2014. Present-day kinematics of the East African Rift. J. Geophys. Res. Solid Earth 119, 3584–3600. https://doi.org/10.1002/2013JB010901
- Scrutton, R.a., 1978. Davie fracture zone and the movement of Madagascar, Earth planet. Sci. Lett., 39, 84–88.
- Segoufin, J., Patriat, P., 1980. Existences d'anor refie s m'esozoïques dans le bassin de Somalie: implications pour les relations Anique-Antarctique-Madagascar. C.R. Acad. Sci. 291 (1980), 85–88.
- Sinha, S.T., Saha, S., Longacre, M., Basa S., Jha, R. & Mondal, T., 2019. Crustal Architecture and nature of cont.non all breakup along a transform margin: new insights from Tanzania–Mozambique Margin, Tectonics, 2018TC005221. https://doi.org/10.1029/2018TC005221
- Smith, D.K., Kong, L.S.L. Johnson, K.T.M., Reynolds, J.R., 2002. Volcanic morphology of the submarine Puna Pidge, Kilauea volcano. Geophys. Monogr. Geophys. UNION 128, 125–142.
- Späth, A., Roex, A.P. Le, Duncan, R.A., 1996. The geochemistry of lavas from the Comores Archipelago, Western Indian Ocean: petrogenesis and mantle source region characteristics. J. Petrol. 37, 961–991. https://doi.org/10.1093/petrology/37.4.961
- Stabile, P., Webb, S., Knipping, J.L., Behrens, H., Paris, E., Giuli, G., 2016. Viscosity of pantelleritic and alkali-silicate melts: Effect of Fe redox state and Na/(Na+ K) ratio. Chem. Geol. 442, 73–82. https://doi.org/10.1016/j.chemgeo.2016.09.003
- Stamps, D.S., Calais, E., Saria, E., Hartnady, C., Nocquet, J., Ebinger, C.J., Fernandes, R.M., 2008. A kinematic model for the East African Rift. Geophys. Res. Lett. 35. https://doi.org/10.1029/2007GL032781

- Stamps, D.S., Saria, E., Kreemer, C., 2018. A Geodetic Strain Rate Model for the East African Rift System. Sci. Rep. 8, 732. https://doi.org/10.1038/s41598-017-19097-w
- Stamps, D.S., Kreemer, C., Fernandes, R., Rajaonarison, T.A., Rambolamanana, G., 2021.

 Redefining East African Rift System kinematics. Geology.

 https://doi.org/10.1130/G47985.1
- Stretch, R.C., Mitchell, N.C., Portaro, R.A., 2006. A morphometric analysis of the submarine volcanic ridge south-east of Pico Island, Azores. J. Volcanol. Geotherm. Res. 156, 35–54. https://doi.org/10.1016/j.jvolgeores.2006.03.009
- Thompson, G., Bryan, W. B., Frey, F. A., Dickey, J. S., & Davies, H., 1982. Petrology, geochemistry and original tectonic setting of basalts from the Mozambique Basin and Ridge (DSDP sites 248, 249 and 250), and from the South St. Indian Ridge (DSDP site 251). Marine Geology, 48(3-4), 175-195.
- Thompson, J.O., Moulin, M., Aslanian, D., De Clarers, r., Guillocheau, F., 2019. New starting point for the Indian Ocean: Second phase of breakup for Gondwana. Earth-Science Rev. 191, 26–56. https://doi.org/10.1015/j.earscirev.2019.01.018
- Tibaldi, A., 1995. Morphology of pyroclastic coxes and tectonics. J. Geophys. Res. 100, 24,521-24,535. https://doi.org/10.1022/95JB02250
- Tuck-Martin, A., Adam, J. & Eagles, G., 2018. New plate kinematic model and tectonostratigraphic history of the East *A* fr can and West Madagas- can Margins, Basin Res., 30, 1118–1140.
- Tibaldi, A., 2015. Structure of volcano plumbing systems: A review of multi-parametric effects. J. Volcanol. Geocherm. Res. 298, 85–135. https://doi.org/10.1016/j.jvolgeores.2015.03.023
- Tzevahirtzian, A., Zarago i, S., Bachèlery, P., Biscara, L., Marchès, E., 2021. Submarine morphology of the Comoros volcanic archipelago. Mar. Geol. 432. https://doi.org/10.1016/j.margeo.2020.106383
- Upton, B.G.J., 1982. Oceanic Islands. In: Nairn, P., Stehli, F. (Eds.), Ocean Basins and their Margins, Indian Ocean, 6(13). Plenum Press, New York, pp. 585–648.
- Vormann, M., Franke, D. & Jokat, W., 2020. The crustal structure of the southern Davie Ridge offshore northern Mozambique—a wide- angle seismic and potential field study, Tectonophysics, 778, 228370. https://doi.org/10.1016/j.tecto.2020.228370.
- Vormann, M., Jokat, W., 2021a. Crustal variability along the rifted/sheared East African margin: a review. Geo-Marine Letters, 41(2), 1-9. https://doi.org/10.1007/s00367-021-

- 00690-y
- Vormann, M., Jokat, W., 2021b. The crustal structure of the Kerimbas Basin across the offshore branch of the East African Rift System. Geophys. J. Int. 226, 2073–2102. https://doi.org/10.1093/gji/ggab194
- Weiß, B.J., Hübscher, C., Lüdmann, T., 2015. The tectonic evolution of the southeastern Terceira Rift/São Miguel region (Azores). Tectonophysics 654, 75–95. https://doi.org/10.1016/j.tecto.2015.04.018
- Wessel P (2007) Seamount characteristics. Seamounts Ecol Fish Conserv 3–25
- Wessel P, Sandwell DT, Kim S-S (2010) The global seamount pensus. Oceanography 23:24–33
- Wiles, E., Green, A., Watkeys, M., Jokat, W., & Krocker, P. 2214. Anomalous seafloor mounds in the northern Natal Valley, southwest Indian Ocean: implications for the East African Rift System. Tectonophysics, 630, 300-312. https://doi.org/10.1016/j.tecto.2014.05.030
- Wiles, E., Watkeys, M., Jokat, W., 2020. Surfac (x) ression of microplate boundary kinematics: An isolated abyssal hill in the Mozambique Channel. J. African Earth Sci. 168, 103830. https://doi.org/10.1016/j.gfrearsci.2020.103830
- Yang, Z., Chen, W.-P., 2010. Earthquak's along the East African Rift System: a multi- scale, system-wide perspective. J. Geognys. Res. 115, B12309. https://doi.org/10. 1029/2009JB006779.
- Yesson C, Clark MR, Taylor ML, Rogers AD (2011) The global distribution of seamounts based on 30 arc seconds in hymetry data. Deep Sea Res Part I Oceanogr Res Pap 58:442–453
- York, D., 1968. Least squares fitting of a straight line with correlated errors. Earth Planet. Sci. Lett. 5, 320–324.
- York, D., Evensen, N.M., Martinez, M.L., De Basabe Delgado, J., 2004. Unified equations for the slope, intercept, and standard errors of the best straight line. Am. J. Phys. 72, 367–375. https://doi.org/10.1119/1.1632486
- Zinke, J., Reijmer, J.J.G., Thomassin, B.A., Dullo, W.-C., Grootes, P.M., Erlenkeuser, H., 2003. Postglacial flooding history of Mayotte lagoon (Comoro archipelago, southwest Indian Ocean). Mar. Geol. 194, 181–196. https://doi.org/10.1016/S0025-3227(02)00705-3

Figure captions

Figure 1: a) Geological context showing the study area (red box) located on the Quathlamba seismic axis (after Courgeon, 2017 and Deville et al., 2018), GEBCO 30 arc-second global grid of elevation 2014, about 930 m-resolution. White hatched lines: proposed plate boundaries, b) Bathymetric map of the seamounts located in the southern part of the Mozambique Channel, c) Morphological map of the region showing profiles across edifice summit (A-B) and volcanic ridge (X-Y), and dredge locations (in red) for samples used in 40 Ar 39 Ar dating. G: Glorieuses, ABFZ: Andrew Bain Fracture Zone, EPFZ: Prince Edward Fracture Zone, ESFZ: Eric Simpson Fracture Zone, MOZ: Mozambique Ridge

<u>Figure 2:</u> Interpretative map of the Bassas da Incia/Europa complex showing main geomorphologic features. Boxes indicate areas show in more detail in Figures 5 and 8.

Figure 3: Bathymetric elevation of a) major versualic edifices in the southern part of the Mozambique channel and b) identified versualic ridges. All sections are marked on Fig. 1c.

Figure 4: Submarine pictures from the Hall Bank to the volcanic ridge located in the southwest part of Bassas da India (a) Volcanic rocks on carbonate substrate on the top of Hall Bank. b) Breccia in a faulted cone on the top of Hall Bank. c) Lava outcrops on a drowned terrace on the southern edge of Bassas da India. d) Recent fracture affecting sediments and volcanic rocks in the southeast of Bassas da India. Picture locations are marked on Fig. 2.

<u>Figure 5</u>: Details of delineated geomorphologic features interpreted from multibeam backscatter and bathymetry. a-b) Hall Bank and the west part of Jaguar Bank and c-d) Jaguar Bank. Dark shades indicate regions of greater acoustic backscatter and are interpreted as volcanic or carbonated units not covered by significant marine sedimentation. Volcanic features located on the carbonate platform have been identified by Courgeon et al., 2016.

<u>Figure 6</u>: 39 Ar// 40 Ar age spectra and 37 ArCa/ 39 ArK spectra of samples MOZ01-DW05-01 and MOZ01-DW05-13 samples collected on Hall Bank, and samples MOZ01-DR19-04 and MOZ04-DR08-01 collected near Jaguar Bank and Bassas da India, respectively. Apparent age error bars are at the 2σ level; errors in the J-parameter are not included. Plateau age is given

with 2σ uncertainties including errors in the J-parameter. Inverse isochron (correlation) diagram with $^{36}\text{Ar}/^{40}\text{Ar}$ vs. $^{39}\text{Ar}/^{40}\text{Ar}$. White ellipses are excluded from isochron regression (York, 1968; York et al., 2004), MSWD stands for Mean Squares of Weighted Deviates. Dredge locations are marked on Fig. 1c.

Figure 7: 3D images, with x5 vertical exaggeration, showing the main structures recognized in the Bassas da India-Europa complex. a) General view of the three seamounts discovered between Bassas da India and Europa. b) Volcanic ridges between Jaguar Bank and Bassas da India. c) Northeast side of Pamela Seamount 1 (PS1) seamoun* and Bassas da India atoll . d) View of PS1, Pamela Seamount 2 (PS2) and Ptolemee north of Fucpa.

Figure 8: Details of delineated geomorphologic features dedined from multibeam backscatter and bathymetry. a-b) PS1 located on the south flank of Bassas da India, c-d) Ptolemee seamount, and e-f) Northern flank of Europa. Dark shaden indicate regions of greater acoustic backscatter.

Figure 9: Morphological characteristics of valcanic cones identified. a) Basal area of volcanic cones versus height, b) Frequency of valcanic cones height, c) Average base length versus height of volcanic cones, dashed lines indicate values of aspect ratio (height/average base length). Linoas, Hawaii, Canary, Azores and Comoros data are from Romagnoli et al. 2021; Clague et al. 2000, Mitchell et al., 2002; Stretch et al., 2006; Mitchell et al., 2012; Casalbore et al., 2015; Weiß et al. 2015 and Tzevahirtzian et al., 2021, respectively, d) Mean slope versus basal area of Acadic cones, e) Frequency of mean slope of volcanic cones, f) Frequency of maximum slope of volcanic cones, g) Maximum slope versus height of volcanic cones, h) Frequency of direction of elongation of volcanic cones.

<u>Figure 10:</u> 3D diagram illustrating the magma emplacement in Bassas da India/Europa complex. The eruptions of the proximal section of the rift zones are fed by lateral injections of magma from a shallow magma chamber located under the main volcanic center, whereas direct magma injections from a deeper storage zone feed the large volcanic cones in the distal section of the rift zones, or, occasionally, at higher altitude. Large edifices are supplied by deep and shallow depth magma chambers. The lithosphere structuration has been inferred by Mueller and Jokat (2017) from synthetic amplitude modelling along the two seismic

refraction profiles (including the 20140010 seismic profile which is located to the north-west of the Bassas da India/Europa complex) coupled with two magnetic models.

<u>Figure 11:</u> Map of seamounts' basal area (a) and height (b). Statistical analysis of seamounts' basal area (c) and height (d) for NE-SW and SE-NW trends, in pink and in green, respectively. e) stereographic projections of fault strikes (Deville et al., 2018) and elongated seamount orientations.

Table captions

<u>Table 1</u>: Location of dredges performed during PAMFI A-NIOZ01 (DW5 and DR19) and PAMELA-MOZ04 (DR08) oceanographic cruises.

Dredge	Oceano graphic campaig n	Locatio n	DOI	Latita de	Longit ude	De pt h	Latitud e	Longit ude	De pt h
MOZ01 -DW05	PAMELA -MOZ01	Hall Bank	10.176 <u>00/</u> 140010じつ	S 21° 51,340 9'	E 39° 6,1521 7'	51 2	S 21° 51,8027 4'	E 39° 6,3816 8'	50 7
MOZ01 -DR19	PAMELA -MOZ01	Jaguar Bank	10.17639/ 1-1901000	S 21°44, 190'	E 39°32, 295'	94 1	S 21°44,1 01'	E 39°32,3 02'	99 1
MOZ04 -DR08	PAMELA -MOZ04	Bassas da India	<u>1</u> 9. <u>17600/</u> <u>5000700</u>	21°34′ 14.9″ S	39°40' 34.7" E	52 1	21°34' 4.4" S	39°40' 35.3" E	51 0

<u>Table 2</u>: Physical variable: or all identified volcanic structures that form the Bassas da India/Europa complex.

Site	Na me	Lat itu de (D D)	gitu de (DD	Dia met er (m)	Ar ea (K m 2)	Elev evati on (m)	Prof _ME AN (m)	Pent e_M IN (°)	Pent e_M AX (°)	Pente _ME AN (°)	ORIE NTAT ION	As pe ct ra tio
	S	39.	-		0.							
Hall	M-	044	21.8		04		-	15.0	24.0			0.
Bank	1	6	019	241	04	47	1718	0	7	20.30	162	20
	S	39.	-		0.							
Hall	M-	045	21.7	145	91		-		32.0			0.
Bank	2	7	931	6	80	353	1715	4.78	5	21.15	123	24
	S	39.	-		0.							
Hall	M-	051	21.8		07		-		20.6			0.
Bank	3	5	028	335	91	63	1629	2.55	5	11.95	172	19
Hall	S	39.	-	519	0.	140	-	2.18	29.7	20.14	167	0.

Bank	M- 4	108	21.9 190		19 07		1374		3			27
	S	39.	_		0.							
Hall	M-	121	21.9		17		_	15.4	32.1			0.
Bank	5	0	222	524	91	243	1565	8	2	25.09	117	46
	S	39.	_		0.							
Hall	M-	133	21.8		04		_	20.2	29.0			0.
Bank	6	9	542	253	56	54	1009	2	6	24.99	90	21
	S	39.	_		0.							
Hall	M-	135	21.9		22		_		33.3			0.
Bank	7	2	265	553	69	179	1851	6.88	5	23.06	135	32
	S	39.	_		0.							
Hall	M-	150	21.8		14		_	10.2	31.0			0.
Bank	8	1	496	477	71	151	1378	8	1	21.97	97	32
	S	39.	-		0.							
Hall	M-	150	21.8		24		-		31.1			0.
Bank	9	9	318	605	82	183	1819	61	6	23.43	124	30
	S	39.	-		0.							
Hall	M-	151	21.8		06			14.0	25.6			0.
Bank	10	6	727	289	12	63	1404	8	1	19.33	90	22
	S	39.	_		0.							
Hall	M-	155	21.8		22				24.5			0.
Bank	11	7	825	654	87	126	1648	4.33	5	15.42	99	19
	S	39.	_		0.							
Hall	M-	156	21.8		31		_		34.3			0.
Bank	12	9	709	660	2.5	217	1499	5.25	2	21.85	144	33
	S	39.	_		Ç							
Hall	M-	158	21.9		33		_		32.1			0.
Bank	13	6	191	717	13	157	2130	1.14	6	19.71	139	22
	S	39.	_		0.							
Hall	M-	163	21.8		29		_		32.7			0.
Bank	14	0	761	703	90	233	1682	8.98	3	23.58	172	33
	S	39.			0.							
Hall	M-	172	21.8		36		_		28.2			0.
Bank	15	4	915	745	76	193	2117	3.05	1	16.63	163	26
	S	39.	_		0.							
Hall	M-	204	21.8		13		_		26.7			0.
Bank	16	0	451	428	14	104	2228	7.74	3	18.71	45	24
	S	39.	-		0.							
Jaguar	M-	230	21.8	111	78		_		34.6			0.
Bank	17	9	888	6	06	237	2347	9.36	2	22.03	10	21
	S	39.	_		0.							
Jaguar	M-	232	21.7		20		_		23.6			0.
Bank	18	8	858	536	99	104	2638	1.78	0	12.96	0	19
	S	39.	-		0.				-		ū	
Jaguar	M-	251	21.8	103	47		_		31.6			0.
Bank	19	1	648	2	85	202	2217	5.64	9	20.18	15	20
	S	39.	-	_	0.	_~ _	,		-	_ 3.10		
Jaguar	M-	254	21.8		56		_	10.3	28.2			0.
Bank	20	0	262	932	09	273	2269	1	0	20.81	21	29
•	-	-	-		-					-		-

	S	39.	_		0.							
Jaguar	M-	258	21.9		30		_		29.8			0.
Bank	21	8	034	777	61	171	2224	5.39	3	19.82	169	22
2 41111	S	39.	-		0.	-,-		0.05		19.02	10)	
Jaguar	M-	262	21.9		10		_		18.3			0.
Bank	22	5	080	409	29	65	2259	1.38	0	11.65	31	16
	S	39.	_		0.							
Jaguar	M-	263	21.8		71		_		32.6			0.
Bank	23	6	611	985	09	309	2083	4.22	3	26.10	172	31
	S	39.	-		0.							
Jaguar	M-	270	21.8		39		-		31.3			0.
Bank	24	3	402	737	42	195	2027	7.74	0	19.41	131	26
	S	39.	-		0.							
Jaguar	M-	279	21.7		32		-		28.0			0.
Bank	25	2	861	683	35	234	1660	3.78	6	20.59	177	34
	S	39.	-		0.							
Jaguar	M-	285	21.7		14		-		27.8			0.
Bank	26	8	800	482	14	136	1483	8.07	6	19.92	25	28
	S	39.	-		0.							
Jaguar	M-	291	21.7		30		-		29.0			0.
Bank	27	9	385	637	73	139	1902	3.65	7	17.99	33	22
	S	39.	-		0.							
Jaguar	M-	296	21.7		10		-		25.8			0.
Bank	28	6	665	417	54	5	1452	6.08	1	16.72	15	12
	S	39.	-		0.							
Jaguar	M-	296	21.8		31		-		34.4			0.
Bank	29	8	663	728	50	250	1638	4.77	2	25.02	168	34
	S	39.	-		(.)							
Jaguar	M-	297	21.7	22	10	120	0.70		25.9	40.05	0	0.
Bank	30	5	955	396	48	128	-970	6.76	8	18.85	0	32
	S	39.	-		0.			1.4.0	20.0			0
Jaguar	M-	298	21.7	,,,,,	07	100	-	14.9	30.0	24.01	20	0.
Bank	31	6	9'19	332	95	123	1022	5	8	24.81	20	37
т	S	39.	0.7		0.				20.7			0
Jaguar	M-	299	217	250	09	105	1000	1.20	30.7	22.24	0	0.
Bank	32	0	825	359	41	125	1220	1.39	7	23.34	0	35
I	S	39.	21.0		0.				20.6			0
Jaguar	M-	299	21.9	601	25 65	172	- 1071	2 60	29.6	22.52	157	0.
Bank	33 S	3 39.	145	684	65	173	1871	3.68	9	22.52	157	25
Loguer	M-	302	21.7		0. 63				32.9			0.
Jaguar Bank	34	302 7	559	969	39	332	1813	5.26	32.9 6	23.03	136	0. 34
Dank	S	39.	339	202	0.	332	1013	3.20	U	23.03	130	J 4
Jaguar	M-	303	21.7		08			12.3	19.5			0.
Bank	35	9	649	372	39	96	1491	3	9	15.45	130	26
Dank	S	39.	U T)	312	0.	70	17/1	3		13.73	130	20
Jaguar	M-	305	21.7		0.				22.7			0.
Bank	36	1	909	314	28	89	-884	6.55	8	17.72	160	28
Jaguar	S	39.	-	511	0.	0)	-	0.55	27.9	11.12	100	0.
Bank	M-	305	21.7	779	44	240	1296	4.33	2	20.02	174	31
Zum	414	202	-1.,		• •		12/0		_	20.02	1/1	<i>J</i> 1

	37	8	746		42							
	S	39.	-		1.							
Jaguar	M-	307	21.9	179	70		-		35.5			0.
Bank	38	4	244	7	00	390	1837	4.17	5	20.85	21	22
	S	39.	-		0.							
Jaguar	M-	308	21.7		13		-		26.7			0.
Bank	39	1	700	517	62	74	1339	4.31	7	14.06	141	14
	S	39.	-		0.							
Jaguar	M-	312	21.7		01		-	13.1	13.2			0.
Bank	40	5	753	153	58	28	1294	8	1	13.19	90	19
	S	39.	-		0.							
Jaguar	M-	316	21.7		05		-	19.8	28.1			0.
Bank	41	7	809	276	49	77	1115	0	0	24.47	135	28
	S	39.	-		0.							
Jaguar	M-	317	21.7		01		-	19.7	.`0.1			0.
Bank	42	8	771	164	80	43	1274	ô	0	19.69	0	26
	S	39.	-		1.							
Jaguar	M-	319	21.7	177	56		-		34.1			0.
Bank	43	0	562	5	76	523	181o	2.68	2	22.29	123	29
	S	39.	-		0.							
Jaguar	M-	339	21.8		03			16.5	28.5			0.
Bank	44	1	930	214	24	59	-9: 9	3	5	22.79	90	28
	S	39.	-		0.							
Jaguar	M-	340	21.7	105	78		-		31.4			0.
Bank	45	6	390	4	25	209	1979	1.10	5	17.84	146	20
	S	39.	-		U.							
Jaguar	M-	348	21.7		17		-		27.4			0.
Bank	46	0	427	479	01	114	2103	0.85	8	14.95	90	24
	S	39.	-		3							
Jaguar	M-	348	21.7		35		-	12.4	31.7			0.
Bank	47	3	497	703	55	225	1949	2	9	26.53	173	32
	S	39.	-		0.							
Jaguar	M-	349	21.9		02			13.6	19.3			0.
Bank	48	0	054	205	84	34	-944	5	9	16.88	90	17
	S	39.	-		0.							
Jaguar	M-	365	21.9		05			13.0	27.1			0.
Bank	49	2	045	280	60	34	-721	1	7	19.88	0	12
	S	39.	-		0.							
Jaguar	M-	367	21.9		04			21.4	30.3			0.
Bank	50	8	013	271	83	90	-587	5	9	25.55	143	33
	S	39.	-		0.							
Jaguar	M-	402	21.9		05				24.0			0.
Bank	51	7	910	285	80	58	-957	9.85	3	17.27	0	20
	S	39.	_		0.							
Jaguar	M-	440	21.7		45		_		21.8			0.
Bank	52	7	020	880	70	120	2422	2.39	9	12.97	122	14
	S	39.	_		0.	-			-	·	_	-
Jaguar	M-	452	21.7	107	88		_		28.1			0.
Bank	53	8	106	8	05	333	2175	6.87	9	21.65	2	31

	S	39.	-		0.							
Jaguar	M-	468	21.8		18				27.4			0.
Bank	54	6	135	496	20	156	-628	6.89	9	22.01	17	31
	S	39.	_		1.							
Jaguar	M-	471	21.7	151	50		_		36.3			0.
Bank	55	1	241	9	59	464	1828	2.97	8	25.75	178	31
	S	39.	_		0.							
Jaguar	M-	472	21.8		06				22.1			0.
Bank	56	0	051	308	91	54	-774	4.77	1	13.74	90	17
	S	39.	_		0.							
Jaguar	M-	474	21.8		09				24.9			0.
Bank	57	6	017	359	32	50	-754	6.85	6	14.61	12	14
2 41111	S	39.	-		0.			0.00		11		
Jaguar	M-	474	21.8		03			14.2	18.6			0.
Bank	58	8	062	230	79	42	-841	7	5	17.36	90	18
Dum	S	39.	-	200	0.		0.11			17.00	, ,	10
Jaguar	M-	476	21.8		02			9.8	22.2			0.
Bank	59	9	172	183	42	44	-678	9	8	21.08	90	24
Dank	S	39.	-	103	0.	7-7	070		O	21.00	70	27
Jaguar	M-	478	21.8		27				25.3			0.
Bank	60	6	408	673	87	186	-741	2.47	1	19.57	8	28
Dank	S	39.	-	073	0.	100		2.77	1	17.51	O	20
Jaguar	M-	478	21.7		0.				24.7			0.
Bank	61	7	999	364	50	5',	-810	1.25	9	12.05	165	0. 14
Dank	S	39.	777	30 4	0.	3,	-010	1.23	9	12.03	103	14
Loguer	М-	480	21.8		67							0.
Jaguar	62	480	312	105	70	10	-576	5.24	6.17	5.71	90	0. 09
Bank	S			103	(c.	10	-370	3.24	0.17	3.71	90	09
I		39.	21.0		75				17.6			0
Jaguar	M-	481	21.8	224		20	570	1 40	17.6	0.55	00	0.
Bank	63	5	295	285	90	30	-572	1.48	4	9.55	90	10
T	S	39.	21.6		0.			10.6	21.1			0
Jaguar	M-	483	21.8	107	02	22	C1 C	10.6	21.1	15.01	0	0.
Bank	64	1	319	187	56	32	-616	9	3	15.91	0	17
	S	39.	0.7		0.				22.7			0
Jaguar	M-	483	217	<i>c</i> 07	29	100	0.60	0.62	33.7	22.12	4.5	0.
Bank	65	2	930	637	85	190	-862	9.63	5	22.13	45	30
	S	39.	-		0.				20.4			0
Jaguar	M-	483	21.8	4.40	12	4 = 0	- 4 -		29.4	40		0.
Bank	66	3	350	448	22	150	-641	1.85	5	19.55	163	33
	S	39.	-		0.							
Jaguar	M-	485	21.8		41				30.4			0.
Bank	67	4	120	771	55	183	-881	4.39	6	19.97	76	24
	S	39.	-		0.							
Jaguar	M-	485	21.7		43		-	12.2	48.8			0.
Bank	68	5	406	769	62	347	1400	2	6	28.62	12	45
	S	39.	-		0.							
Jaguar	M-	485	21.7		08				15.5			0.
Bank	69	8	824	342	34	27	-825	3.30	1	10.81	27	08
Jaguar	S	39.	-		0.				25.4			0.
Bank	M-	487	21.8	299	06	73	-699	6.74	2	19.22	0	25

	70 S	6	285		51							
Loguer	S M-	39. 487	21.7		0.			115	26.6			0
Jaguar	71	487 9	21.7 866	474	16 62	145	-938	11.5 2	20.0 5	20.68	15	0. 31
Bank	S	39.	800	4/4		143	-936	2	3	20.08	13	31
I			21.0		0.				22.0			0
Jaguar	M-	489	21.8	261	09	C 0	777	4.05	23.9	15 10	<i>(</i> 2	0.
Bank	72	8	316	361	28	68	-777	4.05	7	15.10	63	19
T	S	39.	21.0		0.			10.4	22.0			0
Jaguar	M-	491	21.8	246	04	21	705	12.4	23.0	10.01	0	0.
Bank	73	0	282	246	47	31	-795	0	7	18.01	0	12
T	S	39.	21.7		0.				12.0			0
Jaguar	M-	491	21.7	201	06	10	701	2.21	12.9	7.00	0	0.
Bank	74	8	756	321	92	19	-781	3.31	5	7.23	0	06
т	S	39.	- 01.7		0.				17.4			0
Jaguar	M-	494	21.7	20.4	06	5 0	074	1.06	7.4	10.76	0	0.
Bank	75	2	810	294	08	58	-874	1 94	9	10.76	0	20
т	S	39.	- 01.7		0.				111			0
Jaguar	M-	494	21.7	22.4	03	0	7.4	4.21	11.1	7.20	0	0.
Bank	76	4	708	224	47	8	-74 ı	4.31	4	7.28	0	03
т.	S	39.	- 01.7		0.				24.2			0
Jaguar	M-	497	21.7	255	08	50		0.70	24.2	10.00	10	0.
Bank	77	2	606	357	48	53	-7:2	0.70	4	13.82	13	15
_	S	39.	-		0.				•			
Jaguar	M-	497	21.7	40.4	16				24.0	4= 04		0.
Bank	78	7	764	484	90	. ′5	-792	9.99	9	17.91	42	18
-	S	39.	-		U.				100			0
Jaguar	M-	498	21.7	201	55		5 - 4	2.44	18.8	11.05	4	0.
Bank	79 ~	2	692	301	51	54	-761	2.44	3	11.27	45	18
_	S	39.	-		3				100			
Jaguar	M-	502	21.7		06	~~			13.8	o 4 -		0.
Bank	80	2	658	296	36	25	-738	2.66	0	9.47	173	08
_	S	39.	-		0.			44.0	1 - 0			
Jaguar	M-	505	21.7		03		0.1 =	11.0	15.8			0.
Bank	81	4	561	226	54	13	-817	1	5	13.21	0	06
_	S	39.			0.							
Jaguar	M-	506	21.7	111	45	2-1	004		26.5			0.
Bank	82	0	812	3	28	371	-984	7.70	2	17.26	78	33
_	S	39.	-		0.				• • •			
Jaguar	M-	511	21.7	•••	06		0.1.0	- 10	20.3	10 10		0.
Bank	83	5	749	303	54	53	-810	7.18	7	13.60	0	17
_	S	39.	-		0.							
Jaguar	M-	511	21.8	114	83		-		32.3			0.
Bank	84	8	014	3	77	271	1242	6.21	3	22.89	81	24
	S	39.	-		0.							
Jaguar	M-	515	21.7		10				19.9			0.
Bank	85	5	709	382	47	44	-847	1.47	8	12.01	165	12
_	S	39.	-		0.				. — ·			_
Jaguar	M-	517	21.7		04		_	11.5	17.2			0.
Bank	86	8	577	238	04	30	-840	7	5	14.95	162	13

	S	39.	-		0.							
Jaguar	M-	518	21.7		04				14.6			0.
Bank	87	7	632	246	29	26	-847	6.04	8	10.65	18	10
	S	39.	-		0.							
Jaguar	M-	519	21.7		04				13.2			0.
Bank	88	5	537	240	02	37	-910	5.03	1	7.73	90	15
	S	39.	-		0.							
Jaguar	M-	521	21.7		06				14.6			0.
Bank	89	6	568	318	73	47	-908	1.53	2	9.62	0	15
	S	39.	-		0.							
Jaguar	M-	521	21.7		13				21.3			0.
Bank	90	7	448	430	43	81	-965	0.58	9	14.97	180	19
	S	39.	-		0.							
Jaguar	M-	522	21.6		57		-		29.5			0.
Bank	91	3	697	895	32	163	2354	2.86	6	19.02	46	18
	S	39.	-		0.							
Jaguar	M-	522	21.7		02			1.0	15.0			0.
Bank	92	7	525	199	80	40	-946	6	6	13.06	90	20
	S	39.	-		0.							
Jaguar	M-	523	21.7		03				13.4			0.
Bank	93	2	602	230	55	21	-9.1	4.83	7	10.37	0	09
	S	39.	-		0.							
Jaguar	M-	524	21.8		29		-		27.0			0.
Bank	94	3	153	705	32	142	1579	3.18	9	18.36	44	20
	S	39.	-		0.							
Jaguar	M-	525	21.7		1.2		-		22.7			0.
Bank	95	9	851	431	79	32	1201	1.39	5	11.00	99	07
	S	39.	-		C.							
Jaguar	M-	526	21.7		74				10.8			0.
Bank	96	2	581	248	30	44	-943	2.98	6	7.89	72	18
	S	39.	-		0.							
Jaguar	M-	526	21.7		06				11.5			0.
Bank	97	9	558	336	84	37	-964	1.84	8	5.14	8	11
	S	39.			0.							
Jaguar	M-	529	217		14				21.6			0.
Bank	98	7	482	450	98	96	-902	4.15	8	14.84	28	21
	S	39.	-		0.							
Jaguar	M-	530	21.7		03				13.5			0.
Bank	99	8	566	219	29	21	-954	6.63	7	9.99	0	10
	S											
	M-	39.	-		0.							
Jaguar	10	533	21.7		25				26.0			0.
Bank	0	4	535	598	99	143	-915	9.39	6	21.07	177	24
	S											
	M-	39.	-		0.							
Jaguar	10	534	21.7		17				22.9			0.
Bank	1	7	461	491	92	79	-962	3.91	6	14.13	6	16
	S	39.	-		1.							
Jaguar	M-	534	21.7	133	33		-		27.8			0.
Bank	10	7	983	9	38	280	1453	1.64	1	18.49	19	21

S
Bank 3 1 967 425 48 149 2041 7 7 21.92 159 35 M- 39. - 1. - - 33.5 - 0. Bank 4 5 256 1 49 399 1750 3.31 9 22.78 15 26 Bank 4 5 256 1 49 399 1750 3.31 9 22.78 15 26 Bank 4 5 256 1 49 399 1750 3.31 9 22.78 15 26 Jaguar 10 540 21.7 20 - 24.1 0 0 Bank 5 6 007 586 62 81 1891 5.65 5 14.97 165 14 Jaguar 10 541 21.7 04 - 19.0 0 0
S
Jaguar M-10 537 21.8 154 78 - 33.5 0. Bank 4 5 256 1 49 399 1750 3.31 9 22.78 15 26 S M- 39. - 0. - 0. - 24.1 0. 0. Jaguar 10 540 21.7 20 - 24.1 0. 0. Bank 5 6 007 586 62 81 1891 5.65 5 14.97 165 14 S W- 39. - 0. - 24.1 0. 0. Jaguar 10 541 21.7 04 - 19.0 12.47 135 22 Bank 6 3 501 255 49 56 1024 24 9 12.47 135 22 Jaguar 10 542 21.7
Jaguar 10 537 21.8 154 78 - 33.5 0. 26 Bank 4 5 256 1 49 399 1750 3.31 9 22.78 15 26 Bank 39. - 0. - 0. - 24.1 0. 0. Jaguar 10 540 21.7 20 - 24.1 0. 0. Bank 5 6 007 586 62 81 1891 5.65 5 14.97 165 14 S - 0. - 0. - 14.97 165 14 Jaguar 10 541 21.7 0. - 19.0 0. 0. Jaguar 10 542 21.7 15 - 30.3 23.20 70 36 Bank 7 8 327 478 43 171 1918
Bank 4 5 256 1 49 399 1750 3.31 9 22.78 15 26 M- 39. - 0. - 0. - 0. - 0. - 0. 0. - 0. 0. - 0. 0. 14.97 165 14 165 14 14 14 0. 14 14 165 14 <
S
Jaguar 10 540 21.7 20 - 24.1 0 Bank 5 6 007 586 62 81 1891 5.65 5 14.97 165 14 S M- 39. - 0. - 19.0 0. 0. Bank 6 3 501 255 49 56 1024 .24 9 12.47 135 22 S W- 39. - 0. - 30.3 0. 0. Jaguar 10 542 21.7 15 - 30.3 0. 0. Bank 7 8 327 478 43 171 1918 6.09 3 23.20 70 36 S W- 39. - 0. - 19.0 0. 0. Bank 8 9 444 880 02 124 1016 4.68<
Bank 5 6 007 586 62 81 1891 5.65 5 14.97 165 14 M- 39. - 0. - 0. - 19.0 0. Jaguar 10 541 21.7 04 - 19.0 0. Bank 6 3 501 255 49 56 1024 24 9 12.47 135 22 Jaguar 10 542 21.7 15 - 30.3 0. 0. Bank 7 8 327 478 43 171 1918 6.09 3 23.20 70 36 S - 0. - - 19.0 0. 0. Jaguar 10 542 21.7 29 - 19.0 0. 0. Bank 8 9 444 880 02 124 1016 4.68 <
S
Jaguar M- 10 541 21.7 04 04 04 04 05 06 19.0 0.0 0.0 Bank 6 3 501 255 49 56 1024 2.4 9 12.47 135 22 M- 39 0. 0. Jaguar 10 542 21.7 15 - 30.3 0. Bank 7 8 327 478 43 171 1618 6.09 3 23.20 70 36 S M- 39 0. Jaguar 10 542 21.7 29 - 19.0 Bank 8 9 444 880 02 14 1016 4.68 0 12.94 120 14 S M- 39 5. M- 39 5. Jaguar 10 543 21.6 20 1- 10. Jaguar 10 543 21.6 20 1- 10. Jaguar 10 543 21.6 20 20 1- 10. Jaguar 10 543 21.6 21.6 20 20 1- 20. Jaguar 20 543 21.6 21.6 21.7 21.7 22. Jaguar 30 543 21.6 21.6 22. Jaguar 30 543 21.6 21.6 21.7 22. Jaguar 30 543 21.6 21.6 21.7 22. Jaguar 30 543 21.6 21.6 21.7 22. Jaguar 30 543 21.6 21.7 22. Jaguar 30 544 21.7 25 21.7 25 25 27. Jaguar 30 544 21.7 25 21.7 25 25 27. Jaguar 30 544 21.7 25 21.7 25 21.7 25 25 27. Jaguar 30 54 21.7 25 21.7 25 21.7 25 21.7 25 21.7
Jaguar 10 541 21.7 04 - 19.0 0. Bank 6 3 501 255 49 56 1024 24 9 12.47 135 22 S M- 39. - 0. 30.3 0. 0. Bank 7 8 327 478 43 171 1918 6.09 3 23.20 70 36 S M- 39. - 0. - 19.0 0. 0. Bank 8 9 444 880 02 174 1016 4.68 0 12.94 120 14 S M- 39. - 3. 3.52 8 11.27 25 13 Jaguar 10 543 21.6 2.0 - 18.0 0 12.94 120 14 Bank 9 3 610 59 22
Bank 6 3 501 255 49 56 1024 . 24 9 12.47 135 22 M- 39. - 0. 30.3 0. 0. Bank 7 8 327 478 43 171 1018 6.09 3 23.20 70 36 S M- 39. - 0. - 19.0 0. 0. Bank 8 9 444 880 02 1'4 1016 4.68 0 12.94 120 14 S M- 39. - 5. - 18.0 0. 0. Jaguar 10 543 21.6 2.0 - 18.0 0. 0. Jaguar 10 543 21.6 2.0 - 18.0 0. 0. Bank 9 3 610 59 22 79 2370 3.52 <t< td=""></t<>
S
Jaguar 10 542 21.7 15 - 30.3 0. Bank 7 8 327 478 43 171 1918 6.09 3 23.20 70 36 S M- 39. - 0. - 19.0 0. Jaguar 10 542 21.7 29 - 19.0 0. Bank 8 9 444 880 02 124 1016 4.68 0 12.94 120 14 S N- 39. - 3. 3. 3. 2. 2. 10. 0. 12.94 120 14 Jaguar 10 543 21.6 2.0 - 18.0 0. 0. Bank 9 3 610 59 22 79 2370 3.52 8 11.27 25 13
Bank 7 8 327 478 43 171 1018 6.09 3 23.20 70 36 M- 39. - 0. - 19.0 0. Bank 8 9 444 880 02 1'4 1016 4.68 0 12.94 120 14 S M- 39. - 5. - 18.0 0. Jaguar 10 543 21.6 2.0 - 18.0 0. Bank 9 3 610 59 22 79 2370 3.52 8 11.27 25 13
S
Jaguar M- 39. - 0. Jaguar 10 542 21.7 29 - 19.0 0. Bank 8 9 444 880 02 124 1016 4.68 0 12.94 120 14 S - 5. - 5. - 18.0 0. 0. Jaguar 10 543 21.6 20 - 18.0 0. 0. Bank 9 3 610 59 22 79 2370 3.52 8 11.27 25 13
Jaguar 10 542 21.7 29 - 19.0 0. Bank 8 9 444 880 02 1'4 1016 4.68 0 12.94 120 14 S M- 39. - 5. <t< td=""></t<>
Bank 8 9 444 880 02 1'4 1016 4.68 0 12.94 120 14 S M- 39. - 3. 39. - 3. 39. - 3.
S M- 39 3. Jaguar 10 543 21.6 2.0 - 18.0 0. Bank 9 3 610 59 22 79 2370 3.52 8 11.27 25 13
Jaguar 10 543 21.6 2) - 18.0 0. Bank 9 3 610 59 22 79 2370 3.52 8 11.27 25 13
Bank 9 3 610 59 22 79 2370 3.52 8 11.27 25 13
S
M- 39 0.
Jaguar 11 544 21.7 33 - 28.6 0.
Bank 0 6 C+8 725 26 155 1809 2.96 6 18.26 9 21
S
M- 39 0.
Jaguar 11 545 21.7 02 - 0.
Bank 1 2 384 200 83 22 1060 4.61 4.85 4.73 135 11
S M- 39 0.
Jaguar 11 545 21.7 07 - 17.0 0.
Bank 2 4 561 326 34 50 1128 2.88 3 9.34 20 15
S
M- 39 0.
Jaguar 11 545 21.7 03 - 10.4 0.
Bank 3 9 412 211 03 19 1024 2.65 4 6.88 0 09
S M- 39 0.
Jaguar 11 547 21.7 05 - 14.2 0.
Bank 4 9 368 279 39 37 1044 5.92 9 10.65 90 13

	S											
	M-	39.	_		0.							
Jaguar	11	548	21.7		05		_		17.5			0.
Bank	5	2	582	277	33	58	1161	2.97	7	11.82	45	21
	S							_,,				
	M-	39.	_		0.							
Jaguar	11	548	21.6		42		_		27.9			0.
Bank	6	6	867	751	34	218	2155	2.52	9	22.26	171	29
	S								-			
	M-	39.	_		0.							
Jaguar	11	549	21.7		04		_		11.5			0.
Bank	7	8	512	263	72	35	1134	5.04	0	8.29	90	13
	S				. –					5.22		
	M-	39.	_		0.							
Jaguar	11	550	21.7		17		_		31.0			0.
Bank	8	9	633	488	25	132	1303	3 20	4	22.65	0	27
	S											
	M-	39.	_		0.							
Jaguar	11	552	21.7		05		- (16.4			0.
Bank	9	4	394	270	01	31	د114	5.11	2	11.09	90	11
	S											
	M-	39.	_		0.							
Jaguar	12	553	21.8		35		_		24.5			0.
Bank	0	1	327	702	89	127	1968	7.53	5	16.41	6	18
	S											
	M-	39.	_		C							
Jaguar	12	558	21.7		10		-		25.0			0.
Bank	1	2	322	384	71	64	1102	3.28	1	16.66	0	17
	S											
	M-	39.	-		0.							
Jaguar	12	564	21.7		51		-		30.2			0.
Bank	2	0	352	82.5	51	216	1186	2.37	4	20.30	8	26
	S											
	M-	39.			0.							
Jaguar	12	564	217		18		-		26.0			0.
Bank	3	2	084	512	64	100	1727	5.09	7	16.51	164	20
	S											
	M-	39.	-		0.							
Jaguar	12	567	21.7		37		-		30.6			0.
Bank	4	0	048	774	65	232	1748	4.52	4	22.91	59	30
	S											
	M-	39.	-		0.							
Jaguar	12	567	21.7		05		-		24.4			0.
Bank	5	9	302	281	63	57	1313	5.63	5	14.91	30	20
	S											
	M-	39.	-		1.							
Jaguar	12	572	21.8	207	49		-		27.9			0.
Bank	6	5	070	3	61	275	2051	2.12	0	15.40	127	13
Jaguar	S	39.	-		0.		-	10.6	32.2			0.
Bank	M-	572	21.6	747	30	209	1880	5	2	22.72	169	28

	12 7	6	992		58							
	S											
	M-	39.	-		0.				20.2			0
Jaguar	12	573	21.7	470	16	71	- 100 2	2.27	28.3	15.00	0	0.
Bank	8	7	747	478	76	71	1982	3.27	7	15.20	0	15
	S	20			0							
T	M-	39.	- 21.7		0.				24.6			0
Jaguar	12	590	21.7	550	22	0.1	2001	1.67	24.6	16.40	1.62	0.
Bank	9 S	8	633	559	51	81	2091	4.67	7	16.40	163	14
	S М-	40.			0							
	13	40. 473	22.4		0. 37			12.2	33.0			0
Europa	0	1	855	722	36	158	2563	13.2	0	21.33	61	0. 22
Europa	S	1	633	122	30	136	2303	1	U	21.33	01	22
	M-	40.	_		0.							
	13	579	22.4		45		_		31.8			0.
Europa	1	8	634	778	15	196	3153	5.98	4	23.28	60	25
Luropu	S	O	051	770	13	170	3133	7.50	•	23.20	00	23
	M-	40.	_		1.							
	13	437	22.4	129	00				30.9			0.
Europa	2	5	616	8	31	365	20/19	7.14	5	22.65	99	28
r·-	S											
	M-	40.	_		0.							
	13	481	22.4		19		_		34.6			0.
Europa	3	5	445	523	53	141	2467	4.79	2	24.49	3	27
-	S											
	M-	40.	-		(.)							
	13	485	22.4		18		-	11.6	32.0			0.
Europa	4	1	334	508	48	143	2463	3	4	24.85	13	28
	S											
	M-	40.	-		0.							
	13	442	27.4		28		-		30.5			0.
Europa	5	8	25,6	639	94	169	1853	5.72	0	22.02	161	26
	S	40			0							
	M-	40.	-	101	0.				22.6			0
Г	13	502	22.4	101	60	100	- 2610	c 02	32.6	22.05	1.62	0.
Europa	6	5	203	2	64	192	2619	6.03	5	22.05	163	19
	S	40			0							
	M- 13	40. 561	22.4		0. 43				30.7			0.
Europa	13 7	9	180	779	55	146	3075	6.66	8	20.99	157	0. 19
Europa	S	7	100	117	33	140	3073	0.00	o	20.33	137	19
	M-	40.	_		0.							
	13	281	22.4		23		_		36.9			0.
Europa	8	3	174	594	47	218	1936	5.25	6	25.30	25	37
Luiopu	S	5	±/ 1	J / 1	.,	_10	1/30	2.23	J	25.50	20	5,
	M-	40.	_		0.							
	13	198	22.4	103	69		_		36.5			0.
Europa	9	1	142	8	25	275	2836	5.74	8	22.99	100	26

	S M-	40.			0.							
	14	579	22.4	106	0. 81		_		25.4			0.
Europa	0	0	078	5	93	164	3143	2.48	1	12.50	131	15
1	S											
	M-	40.	-		0.							
	14	203	22.4		30		-		26.5			0.
Europa	1	0	064	791	47	127	2812	2.86	9	16.54	178	16
	S	40			0							
	M- 14	40. 555	22.3	118	0. 86				30.0			0.
Europa	2	6	998	2	30	208	2995	2.65	9	18.02	177	18
Luropa	S	O	770	2	30	200	2773	2.03		10.02	1//	10
	M-	40.	-		0.							
	14	239	22.3	103	54		-		.77.7			0.
Europa	3	1	877	1	20	226	2410	7.02	9	20.11	27	22
	S	40			0							
	M-	40.	-		0.				12.0			0
Europa	14 4	175 5	22.3 767	334	07 96	47	304 i	1.07	12.0 1	8.89	160	0. 14
Luropa	S	3	707	33 4	70	47	3047	1.07	1	0.07	100	17
	M-	40.	_		1.							
	14	216	22.3	160	85		-		33.4			0.
Europa	5	6	683	6	82	44 5	2614	0.16	6	23.81	97	28
	S											
	M-	40.	-		C				27.0			0
Europo	14	197 8	22.3 475	797	11	199	2916	3.89	27.9	15.02	170	0. 25
Europa	6 S	0	4/3	191	1)	199	2910	3.89	6	15.92	179	25
	M-	40.	_		0.							
	14	202	22.3		12		_		16.9			0.
Europa	7	5	177	4. 9	51	69	2993	4.13	2	12.00	90	16
	S											
	M-	40.		100	1.							•
F	14	187	2∠3	138	23	255	- 2012	2.50	32.1	10.05	1.61	0.
Europa	8 S	0	บ91	5	86	255	3013	2.50	5	19.05	161	18
	М-	40.	_		0.							
	14	187	22.2		07		_		25.5			0.
Europa	9	4	971	318	05	84	3021	6.19	9	17.76	0	26
•	S											
	M-	40.	-		0.							
_	15	182	22.2	400	13	0.4	-		24.0	10.00	0	0.
Europa	0	6	946	430	31	91	3036	5.95	3	18.00	0	21
	S M-	40.			Ω							
	15	40. 292	22.2		0. 07		_	16.9	23.1			0.
Europa	13	8	922	325	13	102	2308	7	23.1	20.39	135	31
P	S	40.	-	114	0.	·	-	•	32.2	2.27		0.
Europa	M-	226	22.2	6	80	226	2956	1.87	4	21.42	166	20

	15 2	1	685		34							
Europa	S M- 15 3	40. 212 1	- 22.2 658	436	0. 10 61	40	3081	4.77	11.3	6.66	157	0. 09
Europa	S M- 15 4	40. 321 9	- 22.2 652	598	0. 24 92	141	2380	3.85	27.0 9	19.86	97	0. 24
Europa	S M- 15 5	40. 229 6	- 22.2 604	912	0. 50 09	166	- 2966	0.45	27.3 9	17.76	144	0. 18
Europa	S M- 15 6	40. 193 5	- 22.2 601	804	0. 48 36	143	3048	5.00	26.8 9	17.18	169	0. 18
Europa	S M- 15 7	40. 312 6	22.2 587	642	0. 30 05	184	(251)9	7.70	26.4	20.80	145	0. 29
Europa	S M- 15 8	40. 222 6	- 22.2 586	310	0. 06 ς1	66	3071	13.3	19.9 2	16.74	90	0. 21
Europa	S M- 15 9	40. 222 7	22.2 525	377	(°. 19 85	79	- 3069	6.42	16.9 4	11.31	90	0. 21
Europa	S M- 16 0	40. 430 2	- 222 521	654	0. 31 27	144	- 2696	3.02	27.7 9	17.33	136	0. 22
-	S M- 16	40. 397	22.2		0. 41		_		29.7			0.
Europa	1 S M- 16	4 40. 256	488 - 22.2	747	240.54	208	2538	9.20	32.2	20.50	163	28 0.
Europa	2 S M- 16	2 40. 208	472 - 22.2	869	0. 08	206	2907	1.91	3 13.5	20.72	165	240.
Europa	3 S M- 16	7 40. 209	467 - 22.2	338	15 0. 04	55	3086	7.44	9	11.33	165	16 0.
Europa	4	2	421	260	71	40	3058	2.33	3	11.81	18	16

	S											
	M-	40.	-		0.							
	16	205	22.2		52		_		26.7			0.
Europa	5	8	384	846	86	128	3048	1.25	2	13.01	37	15
•	S											
	M-	40.	_		1.							
	16	424	22.2	142	51		-		31.9			0.
Europa	6	9	381	9	59	334	2704	6.35	0	21.46	174	23
•	S											
	M-	40.	-		0.							
	16	245	22.2		07		-		15.2			0.
Europa	7	6	378	334	85	54	3026	7.59	1	10.50	20	16
	S											
	M-	40.	-		0.							
	16	340	22.2		16		-		25.5			0.
Europa	8	5	322	478	41	120	2634	8 61	4	18.74	165	25
	S											
	M-	40.	-		0.							
	16	376	22.2		37		-		29.3			0.
Europa	9	2	258	722	22	135	2690	4.92	6	18.33	107	19
	S											
	M-	40.	-		0.							
	17	277	22.2		21		-		22.9			0.
Europa	0	9	252	642	01	12)	2969	1.87	3	13.83	125	19
	S				-							
	M-	40.	-		C				12.0			0
	17	224	22.2	0.11	Ç	40	-	2.02	12.0	- 44	0.0	0.
Europa	1	3	228	341	51	49	3081	3.92	7	7.41	90	14
	S	40			1							
	M-	40.	-	14.5	1.				20.7			0
F	17	243		135	10	271	- 2007	c 01	29.7	10.00		0.
Europa	2	1	172		24	271	2997	6.01	8	19.90	55	20
	S	40			0							
	M-	40.	2' 2		0.							0
Europo	17 3	272 6	$2 \ge 2$	221	07 69	34	- 2017	1.70	7 0 1	5 50	62	0.
Europa	<u>S</u>	U	151	331	09	34	3017	1.79	7.81	5.58	63	10
	S M-	40.			2.							
Ptoleme	17	257	22.2	233	2. 06				32.8			0.
e	4	9	133	8	05	256	- 2979	1.95	32.8 6	18.29	140	0. 11
C	S	7	133	o	05	230	2313	1.93	U	10.29	140	11
	M-	40.			0.							
Ptoleme	17	414	22.2		30		_	10.5	30.9			0.
e	5	1	119	646	42	160	2876	2	8	22.32	23	25
C	S	1	11)	0+0	72	100	2070	2	O	22.32	23	23
	M-	40.	_		0.							
Ptoleme	17	237	22.2		07		_		18.1			0.
e	6	8	097	334	88	63	3054	8.46	7	13.84	45	0. 19
Ptoleme	S	40.	-	JJ7	0.	03	- -	0.70	24.9	13.07	73	0.
e	M-	240	22.1	683	34	130	3009	5.39	7	18.98	80	19
•	111	0	1	000	٠.	150	2007	0.07	,	10.70		• /

	17 7	9	999		53							
Ptoleme e	S M- 17 8 S	40. 259 6	- 22.1 992	749	0. 41 85	171	- 2978	8.58	30.2	23.42	26	0. 23
Ptoleme e	M- 17 9 S	40. 253 7	- 22.1 985	425	0. 12 48	90	3036	6.37	19.9 6	14.26	173	0. 21
Ptoleme e	M- 18 0 S	40. 226 6	22.1 984	180 4	2. 04 22	353	- 2911	5.36	33.6 4	23.90	132	0. 20
Ptoleme e	M- 18 1 S	40. 204 4	22.1 939	473	0. 16 59	85	3037	7.26	18.1	13.76	0	0. 18
Ptoleme e	M- 18 2 S	40. 255 1	22.1 934	141	0. 01 21	10	50 4	4.33	4.54	4.44	90	0. 07
Ptoleme e	M- 18 3 S	40. 250 4	22.1 922	745	0. 37 72	206	- 2990	7.13	29.2 9	21.84	71	0. 28
Ptoleme e	M- 18 4 S	40. 255 5	22.1 904	323	(°. 16 18	95	3060	6.95	24.9	17.20	18	0. 29
Ptoleme e	M- 18 5 S	40. 218 3	25.1 858	790	0. 43 98	211	- 2929	8.15	28.1	21.52	26	0. 27
Ptoleme e	M- 18 6 S	40. 323 3	22.1 895	534	0. 20 22	70	3036	6.18	22.4 4	13.77	51	0. 13
Ptoleme e	M- 18 7 S	40. 246 0	22.1 881	624	0. 27 56	186	- 2990	6.36	25.1 1	16.58	58	0. 30
Ptoleme e	M- 18 8 S	40. 256 5	- 22.1 869	425	0. 11 07	54	3013	7.22	16.4 9	11.87	81	0. 13
Ptoleme e	M- 18 9	40. 320 1	- 22.1 857	700	0. 22 27	87	3065	2.64	21.3	12.55	51	0. 12

	S											
	M-	40.	-		0.							
Ptoleme	19	281	22.1		09		-		16.0			0.
e	0	5	843	365	81	39	3038	3.93	2	9.68	15	11
	S	40			0							
Dtolomo	M-	40.	- 22.1	110	0.				21.0			0
Ptoleme e	19 1	214 0	22.1 836	110 2	83 83	285	2848	7.61	31.8	24.41	53	0. 26
C	S	U	630	2	63	203	2040	7.01	0	<i>2</i> 4.41	33	20
	M-	40.	_		0.							
Ptoleme	19	277	22.1		17		_		23.1			0.
e	2	5	798	496	72	81	3013	6.24	6	14.86	137	16
	S											
	M-	40.	-		0.							
Ptoleme	19	270	22.1		35		-		.79.3			0.
e	3	5	781	711	34	149	2947	6 19	2	22.01	112	21
	S	40			0							
Ptoleme	M- 19	40. 315	22.1		0. 12				18.3			0.
e	4	1	766	424	67	58	- 307∠	7.04	9	12.14	90	0. 14
C	S	1	700	727	07	30	3072	7.04		12.17	70	17
	M-	40.	_		0.							
Ptoleme	19	254	22.1		53		-		25.8			0.
e	5	9	751	856	86	163	2933	4.29	2	19.03	168	19
	S											
	M-	40.	_		C							
Ptoleme	M- 19	291	22.1	245	C_{0}	20	-	2.70	11.8	6.70	0	0.
Ptoleme e	M- 19 6		22.1 666	345		29	3056	2.78	11.8	6.79	0	0. 09
	M- 19 6 S	291		345	C? 75	29	- 3056	2.78		6.79	0	
e	M- 19 6 S M-	291 3 40.	666		9° 75 3.	29	3056	2.78	2	6.79	0	09
e Ptoleme	M- 19 6 S M- 19	291 3 40. 202	666 - 22.1	242	28 75 3. 28		-		2 31.4			09
e	M- 19 6 S M-	291 3 40.	666	2.4.	9° 75 3.	29 387	3056 - 2586	2.78	2	6.79 22.07	0	09
e Ptoleme	M- 19 6 S M- 19 7	291 3 40. 202	666 - 22.1	2.4.	28 75 3. 28		-		2 31.4			09
e Ptoleme	M- 19 6 S M- 19 7 S M- 19	291 3 40. 202 2 40. 252	22.1 662 22.1	242	75 3. 28 93 1. 66	387	2586	1.49	31.4 9	22.07	130	09 0. 16 0.
e Ptoleme e	M- 19 6 S M- 19 7 S M- 19 8	291 3 40. 202 2 40.	666 - 22.1 662	242	75 3. 28 93		2586	1.49	2 31.4 9	22.07	130	09 0. 16
e Ptoleme e	M- 19 6 S M- 19 7 S M- 19 8 S	291 3 40. 202 2 40. 252 5	22.1 662 22.1	242	28 93 1. 66 89	387	2586	1.49	31.4 9	22.07	130	09 0. 16 0.
e Ptoleme e Ptoleme e	M- 19 6 S M- 19 7 S M- 19 8 S M-	291 3 40. 202 2 40. 252 5	666 - 22.1 662 - 22.1 596	242 0 182 1	28 93 1. 66 89	387	2586	1.49	31.4 9 33.1 0	22.07	130	09 0. 16 0. 17
Ptoleme e Ptoleme e Ptoleme	M-19 6 S M-19 7 S M-19 8 S M-19	291 3 40. 202 2 40. 252 5 40. 276	22.1 662 22 1 596	242 t) 182 1	28 93 1. 66 89 1. 94	387	2586 - 2888	1.49 6.27	31.4 9 33.1 0	22.07 20.84	130 149	09 0. 16 0. 17
e Ptoleme e Ptoleme e	M-19 6 S M-19 7 S M-19 8 S M-19 9	291 3 40. 202 2 40. 252 5	666 - 22.1 662 - 22.1 596	242 0 182 1	28 93 1. 66 89	387	2586 - 2888	1.49	31.4 9 33.1 0	22.07 20.84	130	09 0. 16 0. 17
Ptoleme e Ptoleme e Ptoleme	M-19 6 S M-19 7 S M-19 8 S M-19 9 S	291 3 40. 202 2 40. 252 5 40. 276 9	22.1 662 22 1 596 - 22.1 577	242 t) 182 1	28 93 1. 66 89 1. 94 41	387	2586 - 2888	1.49 6.27	31.4 9 33.1 0	22.07 20.84	130 149	09 0. 16 0. 17
e Ptoleme e Ptoleme e Ptoleme e	M-19 6 S M-19 7 S M-19 8 S M-19 9 S M-19	291 3 40. 202 2 40. 252 5 40. 276 9 40.	22.1 662 22.1 596 - 22.1 577	242 t) 182 1	28 93 1. 66 89 1. 94 41	387	2586 - 2888	1.49 6.27	31.4 9 33.1 0 34.9 1	22.07 20.84	130 149	09 0. 16 0. 17
Ptoleme e Ptoleme e Ptoleme	M-19 6 S M-19 7 S M-19 8 S M-19 9 S	291 3 40. 202 2 40. 252 5 40. 276 9	22.1 662 22.1 596 - 22.1 577	242 0 182 1 160 4	28 93 1. 66 89 1. 94 41	387	2586 - 2888 - 2921	1.496.270.35	31.4 9 33.1 0	22.07 20.84 16.72	130 149	09 0. 16 0. 17
e Ptoleme e Ptoleme e Ptoleme e	M-19 6 S M-19 7 S M-19 8 S M-19 S M-20	291 3 40. 202 2 40. 252 5 40. 276 9 40. 224	22.1 662 22.1 596 - 22.1 577	242 0 182 1 160 4	28 93 1. 66 89 1. 94 41 1. 37	387 304 280	2586 - 2888 - 2921	1.496.270.35	31.4 9 33.1 0 34.9 1	22.07 20.84 16.72	130 149 6	09 0. 16 0. 17 0. 17
e Ptoleme e Ptoleme e Ptoleme e Ptoleme e	M-19 6 S M-19 7 S M-19 8 S M-19 9 S M-20 0 S M-	291 3 40. 202 2 40. 252 5 40. 276 9 40. 224 5	22.1 662 22.1 596 22.1 577 - 22.1 541	242 0 182 1 160 4	28 93 1. 66 89 1. 94 41 1. 37 51	387 304 280	2586 - 2888 - 2921	1.496.270.35	31.4 9 33.1 0 34.9 1 31.6 1	22.07 20.84 16.72	130 149 6	09 0. 16 0. 17 0. 17
e Ptoleme e Ptoleme e Ptoleme e Ptoleme e	M-19 6 S M-19 7 S M-19 8 S M-20 0 S M-20	291 3 40. 202 2 40. 252 5 40. 276 9 40. 224 5 40. 341	22.1 662 22.1 596 22.1 577 22.1 541	242 1 182 1 160 4 157 5	28 93 1. 66 89 1. 94 41 1. 37 51 0. 48	387 304 280 289	2586 2888 2921 - 2671	1.496.270.354.47	2 31.4 9 33.1 0 34.9 1 31.6 1	22.07 20.84 16.72 21.60	130 149 6	09 0. 16 0. 17 0. 17
e Ptoleme e Ptoleme e Ptoleme e Ptoleme e	M-19 6 S M-19 7 S M-19 8 S M-19 9 S M-20 0 S M-20 1	291 3 40. 202 2 40. 252 5 40. 276 9 40. 224 5 40. 341 6	22.1 662 22.1 596 22.1 577 22.1 541	242 0 182 1 160 4	28 93 1. 66 89 1. 94 41 1. 37 51 0. 48 32	387 304 280	2586 - 2888 - 2921	1.496.270.354.47	2 31.4 9 33.1 0 34.9 1 31.6 1 29.2 3	22.07 20.84 16.72	130 149 6	0. 16 0. 17 0. 17 0. 18
e Ptoleme e Ptoleme e Ptoleme e Ptoleme e	M-19 6 S M-19 7 S M-19 8 S M-20 0 S M-20	291 3 40. 202 2 40. 252 5 40. 276 9 40. 224 5 40. 341	22.1 662 22.1 596 22.1 577 22.1 541	242 1 182 1 160 4 157 5	28 93 1. 66 89 1. 94 41 1. 37 51 0. 48	387 304 280 289	2586 2888 2921 - 2671	1.49 6.27 0.35 4.47	2 31.4 9 33.1 0 34.9 1 31.6 1	22.07 20.84 16.72 21.60	130 149 6	09 0. 16 0. 17 0. 17

	20 2	6	418		70							
Ptoleme e	S M- 20 3 S	40. 278 9	- 22.1 411	344	0. 08 54	17	3050	2.98	8.58	5.56	6	0. 05
Ptoleme e	M- 20 4 S	40. 178 4	22.1 408	232	4. 10 64	627	2337	5.94	37.8 5	22.94	83	0. 27
Ptoleme e	M- 20 5 S	40. 200 3	22.1 408	200	1. 92 76	281	2398	0.99	22.9	15.13	86	0. 14
Ptoleme e	M- 20 6 S	40. 239 0	22.1 387	140 3	1. 39 23	335	- 2727	2.69	31.2	22.33	162	0. 24
Ptoleme e	M- 20 7 S	40. 336 8	22.1 379	408	0. 10 89	34	50 ⁽)8	2.26	11.7 8	7.67	37	0. 08
Ptoleme e	M- 20 8 S	40. 204 0	22.1 169	191 9	2. 67 41	435	2349	6.29	27.8 8	19.93	21	0. 23
Ptoleme e	M- 20 9 S	40. 234 3	22.1 156	9.22	(°. 13 40	195	- 2660	7.00	26.9 1	18.62	10	0. 21
Ptoleme e	M- 21 0 S	40. 150 3	25.1 125	292 4	4. 05 54	574	- 2261	5.06	35.0 8	24.92	112	0. 20
Ptoleme e	M- 21 1 S	40. 449 1	22.1 125	296	0. 06 17	48	3143	2.46	7.55	4.84	0	0. 16
Ptoleme e	M- 21 2 S	40. 025 1	22.1 121	428	0. 12 22	58	- 2742	11.2 7	19.8 4	15.00	70	0. 13
Ptoleme e	M- 21 3 S	40. 461 7	22.1 062	615	0. 22 32	86	- 3099	3.80	21.9 6	13.14	10	0. 14
Ptoleme e	M- 21 4	40. 454 0	- 22.1 061	197	0. 02 36	18	3132	4.45	4.94	4.69	90	0. 09

	S											
	M-	40.	-		0.							
Ptoleme	21	195	22.0	109	89		-		32.3			0.
e	5	4	956	8	92	301	2366	4.53	9	23.90	21	27
	S											
D. 1	M-	40.	-	120	1.				27.0			0
Ptoleme	21	011	22.0	130	01	101	- 2690	2.16	27.9	17.75	02	0.
e	6 S	8	955	1	20	181	2689	3.16	9	17.75	92	14
	M-	40.	_		2.							
Ptoleme	21	182	22.0	169	2. 17		_		39.2			0.
e	7	5	944	5	14	429	2207	2.26	1	23.27	168	25
	S											
	M-	40.	-		4.							
Ptoleme	21	133	22.0	315	43		-		.32.9			0.
e	8	2	843	3	34	643	2122	4 02	2	21.49	78	20
	S	40			0							
D(- 1	M-	40.	-		0.				26.4			0
Ptoleme e	21 9	186 6	22.0 820	934	61 83	252	2406	8.70	26.4 0	19.76	9	0. 27
C	S	U	020	73 4	0.5	232	2406	0.70	U	19.70	9	21
	M-	40.	_		0.							
Ptoleme	22	170	22.0		14		_		15.1			0.
e	0	5	793	449	58	4	2378	4.32	0	10.52	90	11
	S											
	М-	40.	-		5							
Ptoleme	22	158	22.0	330	25		-	1 = 0	34.1	-1 -0		0.
Ptoleme e	22 1		22.0 724	330 7		582	2152	1.70	34.1	21.30	97	0. 18
	22 1 S	158 3			25 01	582	2152	1.70		21.30	97	
e	22 1 S M-	158 3 40.	724	7	25 01 1.	582	2152	1.70	8	21.30	97	18
e Ptoleme	22 1 S M- 22	158 3 40. 028	724 - 22.0	7	1. 69		-		33.6			18 0.
e	22 1 S M- 22 2	158 3 40.	724	7	25 01 1.	582 271	2152 - 2476	1.70	8	21.30	97 81	18
e Ptoleme	22 1 S M- 22	158 3 40. 028	724 - 22.0	7	1. 69		-		33.6			18 0.
e Ptoleme	22 1 S M- 22 2 S	158 3 40. 028 7	724 - 22.0	7	1. 69 17		-		33.6			18 0.
e Ptoleme e	22 1 S M- 22 2 S M- 22 3	158 3 40. 028 7 40.	724 - 22.0 724	7 162 U	1. 69 17		- 2476 -	1.71	8 33.6 0	22.51		18 0. 17
e Ptoleme e	22 1 S M- 22 2 S M- 22 3 S	158 3 40. 028 7 40. 127 8	724 22.0 724 22.0	7 162 ()	1. 69 17 1. 42 94	271	- 2476 -	1.71	33.6 0	22.51	81	18 0. 17 0.
e Ptoleme e Ptoleme e	22 1 S M- 22 2 S M- 22 3 S M-	158 3 40. 028 7 40. 127 8	724 22.0 724 22.0 051	7 162 tr 144 7	1. 69 17 1. 42 94	271	- 2476 -	1.71	8 33.6 0 31.8 0	22.51	81	0. 17 0. 28
Ptoleme e Ptoleme e Ptoleme	22 1 S M- 22 2 S M- 22 3 S M- 22 2	158 3 40. 028 7 40. 127 8 40. 137	724 22.0 724 22.0 051	7 163 U 144 7	1. 69 17 1. 42 94 1. 20	271 409	- 2476 - 1859	1.71 4.37	33.6 0 31.8 0	22.51 24.88	81 171	18 0. 17 0. 28
e Ptoleme e Ptoleme e	22 1 S M- 22 2 S M- 22 3 S M- 22 4	158 3 40. 028 7 40. 127 8	724 22.0 724 22.0 051	7 162 tr 144 7	1. 69 17 1. 42 94	271	- 2476 -	1.71 4.37	8 33.6 0 31.8 0	22.51 24.88	81	0. 17 0. 28
Ptoleme e Ptoleme e Ptoleme	22 1 S M- 22 2 S M- 22 3 S M- 22 4 S	158 3 40. 028 7 40. 127 8 40. 137 7	724 22.0 724 22.0 051 - 22.0 425	7 163 U 144 7	1. 69 17 1. 42 94 1. 20 87	271 409	- 2476 - 1859	1.71 4.37	33.6 0 31.8 0	22.51 24.88	81 171	18 0. 17 0. 28
e Ptoleme e Ptoleme e Ptoleme e	22 1 S M- 22 2 S M- 22 3 S M- 22 4 S M-	158 3 40. 028 7 40. 127 8 40. 137 7 40.	724 22.0 724 22.0 051 - 22.0 425	7 162 U 144 7 136 1	1. 69 17 1. 42 94 1. 20 87 0.	271 409	- 2476 - 1859	1.71 4.37	33.6 0 31.8 0 31.4	22.51 24.88	81 171	0. 17 0. 28 0. 28
Ptoleme e Ptoleme e Ptoleme e	22 1 S M- 22 2 S M- 22 3 S M- 22 4 S M- 22	158 3 40. 028 7 40. 127 8 40. 137 7	724 22.0 724 22.0 651 - 22.0 425	7 162 () 144 7 136 1	1. 69 17 1. 42 94 1. 20 87 0. 94	271 409 381	2476 - 1859 - 1939	1.71 4.37 1.78	33.6 0 31.8 0 31.4 4	22.51 24.88 22.91	81 171 138	18 0. 17 0. 28 0. 28
e Ptoleme e Ptoleme e Ptoleme e	22 1 S M- 22 2 S M- 22 3 S M- 22 4 S M-	158 3 40. 028 7 40. 127 8 40. 137 7 40. 115	724 22.0 724 22.0 051 - 22.0 425	7 162 U 144 7 136 1	1. 69 17 1. 42 94 1. 20 87 0.	271 409	- 2476 - 1859	1.71 4.37 1.78	33.6 0 31.8 0 31.4	22.51 24.88 22.91	81 171	0. 17 0. 28 0. 28
Ptoleme e Ptoleme e Ptoleme e	22 1 S M- 22 2 S M- 22 3 S M- 22 4 S M- 22 5	158 3 40. 028 7 40. 127 8 40. 137 7 40. 115	724 22.0 724 22.0 651 - 22.0 425	7 162 () 144 7 136 1	1. 69 17 1. 42 94 1. 20 87 0. 94	271 409 381	2476 - 1859 - 1939	1.71 4.37 1.78	33.6 0 31.8 0 31.4 4	22.51 24.88 22.91	81 171 138	18 0. 17 0. 28 0. 28
e Ptoleme e Ptoleme e Ptoleme e Ptoleme e	22 1 S M- 22 2 S M- 22 3 S M- 22 4 S M- 22 5 S M- 22 5 S M- 22 2	158 3 40. 028 7 40. 127 8 40. 137 7 40. 115 2 40. 133	724 22.0 724 22 0 651 22.0 425 - 22.0 402	7 162 () 144 7 136 1 114 7	1. 69 17 1. 42 94 1. 20 87 0. 94 72 0. 40	271409381329	2476 - 1859 - 1939 - 1823	1.71 4.37 1.78 3.38	33.6 0 31.8 0 31.4 4 32.0 8	22.51 24.88 22.91 21.84	81 171 138 23	18 0. 17 0. 28 0. 28 0. 29
e Ptoleme e Ptoleme e Ptoleme e Ptoleme e	22 1 S M- 22 2 S M- 22 3 S M- 22 4 S M- 22 5 S M- 22 6	158 3 40. 028 7 40. 127 8 40. 137 7 40. 115 2 40. 133 5	724 22.0 724 22.0 651 22.0 425 22.0 402	7 162 144 7 136 1 114 7	1. 69 17 1. 42 94 1. 20 87 0. 94 72 0. 40 24	271 409 381	- 2476 - 1859 - 1939 - 1823	1.71 4.37 1.78 3.38	33.6 0 31.8 0 31.4 4 32.0 8	22.51 24.88 22.91	81 171 138	0. 17 0. 28 0. 28 0. 29 0. 30
e Ptoleme e Ptoleme e Ptoleme e Ptoleme e	22 1 S M- 22 2 S M- 22 3 S M- 22 4 S M- 22 5 S M- 22 5 S M- 22 2	158 3 40. 028 7 40. 127 8 40. 137 7 40. 115 2 40. 133	724 22.0 724 22 0 651 22.0 425 - 22.0 402	7 162 () 144 7 136 1 114 7	1. 69 17 1. 42 94 1. 20 87 0. 94 72 0. 40	271409381329	2476 - 1859 - 1939 - 1823	1.71 4.37 1.78 3.38	33.6 0 31.8 0 31.4 4 32.0 8	22.51 24.88 22.91 21.84	81 171 138 23	18 0. 17 0. 28 0. 28 0. 29

	22	8	289		30							
	7 S											
	M-	40.	-		0.							
Ptoleme	22	061	22.0		37		-	4.00	29.6	 .	1=0	0.
e	8 S	2	235	712	14	163	1722	4.88	0	21.76	170	23
	S M-	40.	_		0.							
Ptoleme	22	049	22.0	102	75		_		29.8			0.
e	9	7	115	4	90	210	1655	2.09	9	22.50	36	20
	S											
	M-	40.	-		3.							
Ptoleme	23	117	22.0	219	10	650	1025	5 44	31.6	22.20	12	0.
e	0 S	5	036	6	86	658	1235	5.44	3	22.28	43	30
	M-	40.	_		0.							
Ptoleme	23	079	22.0		70		_		34.9			0.
e	1	0	033	985	86	257	1245	4.57	1	21.02	4	26
	S											
D. 1	M-	40.	21.0		0.				20.0			0
Ptoleme	23 2	134 4	21.9	100	16	97	7601	4.96	29.0 8	16.82	0	0.
e	S	4	988	480	95	91	7001	4.90	0	10.82	U	20
	M-	40.	_		0.							
Ptoleme	23	142	21.9		48		-		31.5			0.
e	3	4	974	929	CS	279	1775	7.48	5	23.89	32	30
	S											
Dr. 1	M-	40.	- 21.0		(.				21.4			0
Ptoleme e	23 4	152 9	21.9 937	434	11 81	76	- 1999	2.52	21.4 5	11.89	12	0. 16
C	S	,	731	7.04	01	70	1777	2.32	5	11.07	12	10
	M-	40.	-		1.							
Ptoleme	23	108		163	78		-		28.0			0.
e	5	1	∂°,3	2	19	384	1043	4.43	8	20.61	11	24
	S	40			0							
Ptoleme	M- 23	40. 029	21.9		0. 16				25.7			0.
e	23 6	3	21.9 871	484	22	125	- 1957	3 50	23.1 9	16.72	9	0. 26
Č	S	3	0/1	101	22	123	1757	3.50		10.72		20
	M-	40.	-		2.							
Ptoleme	23	090	21.9	210	06				36.6			0.
e	7	3	858	2	07	286	-939	2.81	5	17.74	31	14
	S	40			0							
Ptoleme	M- 23	40. 012	21.9		0. 70				34.2			0.
e	8	0	852	977	85	301	1899	7 95	8	26.39	136	31
·	S	J	352	<i>></i> 1 1	55	501	10//	,,,,,	J	20.07	150	<i>5</i> 1
	M-	40.	-		0.							
Ptoleme	23	255	21.9		20		-		24.4			0.
e	9	2	842	535	69	101	2797	7.46	0	15.58	18	19

	S											
D. 1	M-	40.	-		0.				21.2			0
Ptoleme	24	187 5	21.9	525	19	151	2280	0.02	31.3	20.05	2	0.
e	0 S	3	826	535	19	154	2280	9.02	9	20.95	2	29
	M-	40.	_		0.							
Ptoleme	24	031	21.9		03		_		17.1			0.
e	1	6	812	207	04	40	1978	7.87	8	12.66	0	19
	S											
	M-	40.	-		0.							
Ptoleme	24	215	21.9	002	56	104	-	2.57	28.9	15.50	1.4	0.
e	2 S	7	796	882	04	194	2542	3.57	6	15.53	14	22
	M-	40.	_		0.							
Ptoleme	24	030	21.9		03		_		14.2			0.
e	3	0	793	228	59	59	2030	6 23	5	9.95	162	26
	S											
	M-	40.	-		1.							
Ptoleme	24	040	21.9	127	21		-		31.5			0.
e	4	9	790	9	92	404	1854	8.17	7	24.71	177	32
	S	40			0							
Ptoleme	M- 24	40. 197	21.9		0. 48				36.3			0.
e	5	8	784	898	30	30.7	2364	9.22	7	26.97	174	34
C	S	O	701	070	30	30,	2301). <u></u>	,	20.77	171	51
	M-	40.	-		C							
Ptoleme	24	032	21.9		65		-		10.4			0.
e	6	8	780	192	31	31	2038	4.45	5	6.98	0	16
	S	40			0							
Ptoleme	M- 24	40. 032	21.9		0. 04			11.3	16.5			0.
e	2 4 7	4	759	2: 2	66	60	2066	8	7	13.89	162	0. 24
C	S	7	13)	2, 2	00	00	2000	O	,	13.07	102	27
	M-	40.			0.							
Ptoleme	24	264	219		44		-		28.3			0.
e	8	1	157	829	60	130	2837	2.68	5	16.91	25	16
	S	4.0										
D. 1	M-	40.	-		0.			10.6	20.2			0
Ptoleme	24	080 2	21.9	404	11	1.4.1	- 1271	10.6	28.2	21.01	70	0.
e	9 S	2	746	404	78	141	1271	1	0	21.01	70	35
	M-	40.	_		3.							
Ptoleme	25	018	21.9	280	81		_		33.5			0.
e	0	1	736	5	61	511	1887	3.63	6	21.69	125	18
	S											
	M-	40.	-		0.							
_												
Ptoleme	25	174	21.9	7.40	40	222	-	7.22	34.2	00.60	2.4	0.
e	25 1	9	735	748	09	255	2218	7.23	7	22.68	24	34
	25	9 40.				255 83	-			22.68 15.97		

	25 2 S	5	723		94							
	M-	40.	_		1.							
Ptoleme	25	186	21.9	128	23		_		32.8			0.
e	3 S	6	723	4	63	398	2204	8.27	9	25.91	8	31
	M-	40.	-		0.							
Ptoleme	25	049	21.9	100	62		-		32.1			0.
e	4 S	0	716	4	14	410	1812	1.47	0	22.36	155	41
	M-	40.	-		0.							
Ptoleme	25	031	21.9		14		-		27.5			0.
e	5	2	704	482	04	114	2120	4.12	0	16.97	161	24
	S	40			2							
D. 1	M-	40.	21.0	270	3.				20.0			0
Ptoleme	25	242	21.9	278	03	201	2600	2.26	38.8	21.46	10	0.
e	6 S	3	697	1	43	391	2600	2.36	3	21.46	12	14
	M-	40.			0.							
Ptoleme	25	078	21.9		22				40.8			0.
e	7	0	691	557	18	177	(13)8	5.52	3	20.73	86	32
C	Ś	Ū	071	551	10	1,,	13.70	3 . 32	3	20.75	00	32
	M-	40.	_		2.							
Ptoleme	25	067	21.9	218	41		_		33.6			0.
e	8	3	687	5	45	631	1388	4.47	0	23.69	87	29
	S											
	M-	40.	-		C.							
Ptoleme	25	220	21.9	120	.25		-		29.6			0.
e	9	6	685	1	69	247	2439	1.11	5	18.73	23	21
	S	4.0			_							
D. 1	M-	40.	-	701	2.				21.7			0
Ptoleme	26	204	27.9		22	440	- 2175	2.40	31.7	24.21	_	0.
e	0 S	0	653	8	60	440	21/5	3.48	2	24.21	5	24
	S M-	40.			0.							
Ptoleme	26	097	21.9		21				29.3			0.
e	1	4	660	547	57	177	1179	9.01	27.3 9	23.89	135	32
C	S	•	000	317	31	1//	1177	7.01		23.07	133	32
	M-	40.	_		0.							
Ptoleme	26	091	21.9		25		_		35.9			0.
e	2	0	656	589	17	157	1256	2.91	2	21.75	90	27
	S											
	M-	40.	-		0.							
Ptoleme	26	106	21.9		04		-	14.9	20.7			0.
e	3	8	635	260	53	77	1415	8	8	18.81	90	30
	S											
.	M-	40.	-	4.5 -	1.				22.5			^
Ptoleme	26	212	21.9	126	17	400	-	2.42	32.0	06.41	171	0.
e	4	7	582	2	62	498	2286	3.43	1	26.41	171	39

	S											
D. 1	M-	40.	-	120	1.				22.2			0
Ptoleme	26 5	094 1	21.9 566	129 9	09 59	371	- 1449	2.41	33.2 4	23.14	46	0. 29
e	S	1	300	9	39	3/1	1443	2. 4 1	4	23.14	40	29
	M-	40.	-		0.							
Ptoleme	26	056	21.9		58		-		33.2			0.
e	6	0	548	906	49	334	1742	7.49	9	25.63	172	37
	S M-	39.	_		1.							
Ptoleme	26	914	21.9	135	22		_		37.3			0.
e	7	7	543	6	43	289	2758	7.18	6	21.42	70	21
	S											
Dialama	M-	40.	- 21.0		0.				21.0			0
Ptoleme e	26 8	116 1	21.9 503	517	18 99	164	- 1775	1 18	31.9 4	19.76	83	0. 32
C	S	1	303	317))	104	1773		7	17.70	03	32
	M-	40.	-		0.							
Ptoleme	26	188	21.9		32			11.9	31.8		_	0.
e	9 S	4	448	675	79	184	2445	3	9	23.15	3	27
	S M-	40.	_		0.							
Ptoleme	27	580	21.9		19		<u>_</u>		21.4			0.
e	0	1	394	510	13	10 5	3044	3.36	6	14.64	47	21
	S	4.0										
Ptoleme	M- 27	40. 167	- 21.9	159	03				37.0			0.
e	1	6	392	8	65	418	2371	8.46	37.0 4	24.79	41	0. 26
Č	S	O	372			110	2371	0.10		21.75	11	20
	M-	40.	-		0.							
Ptoleme	27	210	21.9	11-	70 52	1.67	-	5 00	31.3	20.16	<i></i>	0.
e	2 S	8	357	4)	52	167	2572	5.82	7	20.16	65	15
	M-	40.			2.							
Ptoleme	27		219	174	20		-		30.3			0.
e	3	8	545	0	83	448	1884	6.21	9	23.37	1	26
	S	40			0							
Ptoleme	M- 27	40. 171	21.9		0. 13				20.8			0.
e	4	8	297	441	06	92	2510	4.43	0	13.23	172	21
-	S		_, .									
	3.7	40.	_		2.							
	М-											^
Ptoleme	27	141	21.9	200	80	<i>57.</i> 4	-	7.40	34.9	24.07	22	0.
Ptoleme e	27 5			200		574	2140	7.49		24.97	23	0. 29
	27 5 S	141 0	21.9		80 48	574	2140	7.49		24.97	23	
	27 5	141	21.9 293		80	574	2140	7.49		24.97	23	
e Ptoleme e	27 5 S M- 27 6	141 0 40. 034 5	21.9 293 - 21.9 251	3 307 1	80 48 4. 42 73	574 515	2140 - 2308		2 33.1 0	24.9720.37	23 167	29 0. 17
e Ptoleme	27 5 S M- 27	141 0 40. 034	21.9 293 - 21.9	3 307	80 48 4. 42		-	1.32	33.1			29 0.

	27 7	7	159		33							
Ptoleme e	S M- 27 8 S	40. 068 2	21.9 133	131 8	1. 28 34	367	- 2290	5.60	30.7	22.57	147	0. 28
Ptoleme e	M- 27 9 S	40. 058 1	21.9 101	844	0. 51 21	156	2394	3.75	23.6	14.80	168	0. 19
Ptoleme e	M- 28 0 S	40. 021 1	21.9 011	801	0. 44 18	215	2452	5.40	31.8	22.92	176	0. 27
Ptoleme e	M- 28 1 S	40. 053 5	21.8 978	412	0. 12 43	127	2595	7.54	26.7 2	20.19	15	0. 31
Ptoleme e	M- 28 2 S	40. 041 9	21.8 952	812	0. 38 22	198	2502	14.9 6	30.3	22.87	167	0. 24
Ptoleme e	M- 28 3 S	40. 032 3	21.8 912	795	0. 46 17	170	2489	5.12	27.0 4	17.00	3	0. 21
Ptoleme e	M- 28 4 S	40. 122 7	21.8 867	436	C. 14 48	68	- 2610	0.77	22.6	14.53	97	0. 15
Ptoleme e	M- 28 5 S	40. 075 8	21.8 829		0. 48 01	235	- 2643	5.62	29.3	22.45	177	0. 29
Ptoleme e	M- 28 6 S	40. 115 9	21.8 829	657	0. 30 36	109	2600	7.97	25.0 1	17.31	39	0. 17
Ptoleme e	M- 28 7 S	40. 009 5	21.8 780	107 4	0. 82 07	274	2653	2.10	34.2	20.32	1	0. 25
Ptoleme e	M- 28 8 S	40. 075 0	21.8 749	667	0. 29 36	128	- 2698	3.22	24.5	16.47	30	0. 19
Ptoleme e	M- 28 9	40. 020 9	- 21.8 690	993	0. 53 88	269	- 2684	4.01	30.8	19.82	81	0. 27

	S											
	M-	40.	_		0.							
Ptoleme	29	132	21.8		22		_		22.4			0.
e	0	4	679	605	98	117	2687	3.39	8	15.42	113	19
	S											
	M-	40.	_		0.							
Ptoleme	29	009	21.8		07		_		19.2			0.
e	1	2	600	348	32	64	2824	2.90	1	13.44	135	18
Pammel	S			2.10		<u> </u>	202.	2.70		10111	100	
a	M-	40.	_		1.							
Seamou	29	121	21.8	196	35		_		33.6			0.
nt 2	2	4	506	7	73	383	2380	3.12	5	21.32	131	19
Pammel	S	4	300	,	13	363	2300	3.12	3	21.32	131	19
	M-	40.			2.							
a Saamay			21.0	100					27.0			0
Seamou	29	056	21.8	190	31	470	2600	F 20	.77.2	22.00	100	0.
nt 2	3	5	420	7	59	479	2609	5.28	0	23.08	180	25
Pammel	S	40			0							
a	M-	40.	21.0	110	0.				25.1			0
Seamou	29	168	21.8	118	98	100	250	1.20	25.1	1 6 5 6	1.60	0.
nt 2	4	7	226	2	44	175	2508	1.39	8	16.56	169	15
Pammel	S											
a	M-	40.	-		1.							
Seamou	29	096	21.8	158	89		-		30.3			0.
nt 2	5	1	183	8	65	401	2112	2.94	4	20.89	176	25
Pammel	S											
a	M-	40.	-		2							
Seamou	29	045	21.8	168	C2		-	10.1	35.1			0.
nt 2	6	1	087	3	05	557	2618	4	1	26.72	161	33
Pammel	S											
a	M-	40.	-		0.							
Seamou	29	177	21.8		40		-		29.8			0.
nt 2	7	0	028	7: i	56	151	2595	3.33	9	18.69	147	20
Pammel	S											
a	M-	40.			0.							
Seamou	29	032	217	105	55		-		28.1			0.
nt 2	8	2	917	9	34	228	2752	2.29	8	19.11	168	22
Pammel	S											
a	M-	40.	-		1.							
Seamou	29	050	21.7	127	14		_		31.2			0.
nt 2	9	2	934	8	12	374	2504	4.21	6	24.53	177	29
Pammel	S											
a	M-	40.	_		0.							
Seamou	30	149	21.7		46		_		27.0			0.
nt 2	0	3	929	815	17	123	2210	0.66	1	15.60	51	15
Pammel	Š	J) _)	010	± /	125	2210	0.00	•	10.00		10
a	M-	40.	_		0.							
Seamou	30	131	21.7		32		_		27.9			0.
nt 2	1	2	924	696	83	112	1970	1.43	0	13.88	179	0. 16
Pammel	S	40.	72 4 -	137	1.	114	1710	1.73	29.5	13.00	1/)	0.
a	M-	40. 079	21.7	0	1. 11	319	2413	4.19	29.3 0	16.72	174	23
а	141-	019	41./	U	11	319	4+13	4.17	U	10.72	1/4	43

Seamou nt 2	30 2	3	880		96							
Pammel	S											
a	M-	40.	_		0.							
Seamou	30	134	21.7		10		_		17.3			0.
nt 2	3	0	841	379	19	47	2053	7.02	9	12.78	165	12
Pammel	S	Ü	0.11	517	17	.,	2000	, .oz		12.70	100	12
a	M-	40.	_		2.							
Seamou	30	019	21.7	186	54		_		36.2			0.
nt 2	4	9	835	5	14	482	2619	0.53	6	25.25	108	26
Pammel	S											
a	M-	40.	_		2.							
Seamou	30	030	21.7	189	63		-		32.7			0.
nt 2	5	5	726	2	72	510	2591	6.77	2	23.53	160	27
Pammel	S											
a	M-	40.	-		0.							
Seamou	30	071	21.7	102	73		-		26.1			0.
nt 2	6	9	667	8	02	178	2586	2.74	9	17.20	94	17
Pammel	S											
a	M-	40.	-		0.							
Seamou	30	164	21.7	133	93		-		34.2			0.
nt 2	7	3	659	4	39	211	25/34	3.98	5	19.16	149	16
Pammel	S											
a	M-	40.	-		0.							
Seamou	30	099	21.7		10		-		22.2			0.
nt 2	8	4	556	382	25	89	2671	3.06	5	15.80	0	23
Pammel	S											
a	M-	40.	-		?.							
Seamou	30	018	21.7	25%	50		-		34.5			0.
nt 2	9	4	509	1	37	519	2711	2.51	7	22.06	29	21
Pammel	S											
a	M-	40.	-		0.							_
Seamou	31	109	27		12		-		15.5			0.
nt 2	0	7	27.0	417	71	79	2885	3.58	2	11.48	135	19
Pammel	S	4.0										
a	M-	40.			0.							
Seamou	31	003	21.7	115	93	260	-	5.20	33.2	24.25	100	0.
nt 2	1	5	221	2	67	369	2525	5.39	2	24.35	133	32
Pammel	S	40			0							
a	M-	40.	- 01.7	102	0.				00.1			0
Seamou	31	023	21.7	103	59 17	116	2021	2 22	23.1	12.00	150	0.
nt 2	2 S	3	293	2	17	116	2831	3.33	3	12.98	159	11
Pammel		40.			2.							
a Saamau	M- 31	40. 188	21.7	225					32.5			0
Seamou nt 1	3	0	21.7 820	225 6	46 75	375	2803	1.18	32.3 4	19.86	31	0.
Pammel	S	U	820	Ü	13	373	2603	1.10	4	19.80	31	17
a	S M-	39.	_		0.							
Seamou	31	981	21.7		0. 15		_		19.8			0.
nt 1	4	901	420	465	73	80	2828	6.13	19.8	14.00	146	0. 17
111 1	+	U	7∠0	703	13	60	2020	0.13)	17.00	140	1 /

Pammel	S											
a	M-	39.	_		1.							
Seamou	31	987	21.7	127	17		-		31.2			0.
nt 1	5	1	248	8	88	443	2433	3.46	4	25.15	60	35
Pammel	S											
a	М-	40.	-		0.							
Seamou	31	027	21.6		45		-		25.3			0.
nt 1	6	0	916	794	58	167	2608	2.32	7	18.53	125	21
Pammel	S											
a	М-	40.	-		0.							
Seamou	31	106	21.6		24		-		26.9			0.
nt 1	7	6	756	578	30	118	2891	3.62	7	15.68	125	20
Pammel	S											
a	M-	40.	-		3.							
Seamou	31	113	21.6	243	84		-		.39.1			0.
nt 1	8	6	952	6	88	335	2841	0.65	2	15.13	21	14
Pammel	S											
a	M-	40.	-		4.							
Seamou	31	067	21.6	302	09		-		30.8			0.
nt 1	9	9	638	7	61	318	268ს	0.43	3	16.74	178	10
Pammel	S											
a	M-	39.	-		0.							
Seamou	32	977	21.6		42		-		29.6			0.
nt 1	0	1	634	759	28	217	1744	2.64	6	20.00	4	29
Pammel	S											
a	M-	39.	_		C							
Seamou	32	971	21.6		53		_		29.9			0.
Seamou nt 1	32 1	971 8	21.6 549	870		191	- 1512	5.31	29.9 6	20.82	120	0. 22
				870	53	191	- 1512	5.31		20.82	120	
nt 1	1			870	53	191	1512	5.31		20.82	120	
nt 1 Pammel a	1 S	8	549	870	53 85	191	1512	5.31		20.82	120	22
nt 1 Pammel a Seamou	1 S M- 32	8 39. 963	549 - 21.6		53 85 0. 28		-		6 31.1			22 0.
nt 1 Pammel a Seamou nt 1	1 S M- 32 2	8 39.	549	870 6. θ	53 85 0.	191 140	1512 - 1395	5.31	6	20.82	120 31	22
nt 1 Pammel a Seamou nt 1 Pammel	1 S M- 32 2 S	8 39. 963 6	549 - 21.6		53 85 0. 28 52		-		6 31.1			22 0.
nt 1 Pammel a Seamou nt 1 Pammel a	1 S M- 32 2 S M-	8 39. 963 6 40.	549 - 21.6 524		0. 28 52 0.		-		6 31.1 1			0. 22
nt 1 Pammel a Seamou nt 1 Pammel a Seamou	1 S M- 32 2 S M- 32	8 39. 963 6	549 21.6 524 21.6	6. J	0. 28 52 0. 16	140	1395	4.44	6 31.1 1	17.81	31	0. 22 0.
nt 1 Pammel a Seamou nt 1 Pammel a Seamou nt 1	1 S M- 32 2 S M- 32 3	8 39. 963 6 40. 058	549 - 21.6 524		0. 28 52 0.		-	4.44	6 31.1 1			0. 22
nt 1 Pammel a Seamou nt 1 Pammel a Seamou nt 1 Pammel	1 S M- 32 2 S M- 32 3 S	8 39. 963 6 40. 058 7	549 21.6 524 21.6	6. J	0. 28 52 0. 16 72	140	1395	4.44	6 31.1 1	17.81	31	0. 22 0.
nt 1 Pammel a Seamou nt 1 Pammel a Seamou nt 1 Pammel a	1 S M- 32 2 S M- 32 3 S M-	8 39. 963 6 40. 058 7 40.	549 21.6 524 21.6 498	6. J 569	0. 28 52 0. 16 72 1.	140	1395	4.44	6 31.1 1 16.7 5	17.81	31	0. 22 0. 10
nt 1 Pammel a Seamou nt 1 Pammel a Seamou nt 1 Pammel a Seamou	1 S M- 32 2 S M- 32 3 S M- 32 3	8 39. 963 6 40. 058 7 40. 034	549 21.6 524 21.6 498	6. 0 569	0. 28 52 0. 16 72 1. 08	140 57	- 1395 - 2665	4.44 6.04	6 31.1 1 16.7 5	17.81 11.36	31 177	22 0. 22 0. 10
nt 1 Pammel a Seamou nt 1 Pammel a Seamou nt 1 Pammel a Seamou nt 1	1 S M- 32 2 S M- 32 3 S M- 32 4	8 39. 963 6 40. 058 7 40.	549 21.6 524 21.6 498	6. J 569	0. 28 52 0. 16 72 1.	140	1395	4.44 6.04	6 31.1 1 16.7 5	17.81	31	0. 22 0. 10
nt 1 Pammel a Seamou nt 1 Pammel a Seamou nt 1 Pammel a Seamou nt 1 Pammel	1 S M- 32 2 S M- 32 3 S M- 32 4 S	8 39. 963 6 40. 058 7 40. 034 9	549 21.6 524 21.6 498	6. 0 569	0. 28 52 0. 16 72 1. 08 53	140 57	- 1395 - 2665	4.44 6.04	6 31.1 1 16.7 5	17.81 11.36	31 177	22 0. 22 0. 10
nt 1 Pammel a Seamou nt 1 Pammel a Seamou nt 1 Pammel a Seamou nt 1 Pammel a	1 S M- 32 2 S M- 32 3 S M- 32 4 S M-	8 39. 963 6 40. 058 7 40. 034 9	549 21.6 524 21.6 498 - 21.6 470	6. 0 569 176 3	0. 28 52 0. 16 72 1. 08 53	140 57	- 1395 - 2665	4.44 6.04	6 31.1 1 16.7 5 28.1 2	17.81 11.36	31 177	22 0. 22 0. 10
nt 1 Pammel a Seamou	1 S M- 32 2 S M- 32 3 S M- 32 4 S M- 32	8 39. 963 6 40. 058 7 40. 034 9 40.	21.6 524 21.6 498 - 21.6 470	6. 0 569 176 3	0. 28 52 0. 16 72 1. 08 53 0. 72	14057177	- 1395 - 2665 - 2497	4.446.043.71	6 31.1 1 16.7 5 28.1 2	17.81 11.36 14.82	31 177 90	0. 22 0. 10 0. 10
nt 1 Pammel a Seamou nt 1	1 S M- 32 2 S M- 32 3 S M- 32 4 S M- 32 5	8 39. 963 6 40. 058 7 40. 034 9	549 21.6 524 21.6 498 - 21.6 470	6. 0 569 176 3	0. 28 52 0. 16 72 1. 08 53	140 57	- 1395 - 2665	4.446.043.71	6 31.1 1 16.7 5 28.1 2	17.81 11.36	31 177	22 0. 22 0. 10
nt 1 Pammel a Seamou nt 1 Pammel a Pammel	1 S M- 32 2 S M- 32 3 S M- 32 4 S M- 32 5 S	8 39. 963 6 40. 058 7 40. 034 9 40. 055 2	21.6 524 21.6 498 21.6 470 - 21.6 437	6. 0 569 176 3	0. 28 52 0. 16 72 1. 08 53 0. 72 11	14057177	- 1395 - 2665 - 2497	4.446.043.71	6 31.1 1 16.7 5 28.1 2	17.81 11.36 14.82	31 177 90	0. 22 0. 10 0. 10
nt 1 Pammel a Seamou nt 1	1 S M-32 2 S M-32 3 S M-32 4 S M-32 5 S M-32 5 S M-	8 39. 963 6 40. 058 7 40. 034 9 40. 055 2 40.	549 - 21.6 524 21.6 498 - 21.6 470 - 21.6 437	6. 0 569 176 3	0. 28 52 0. 16 72 1. 08 53 0. 72 11 0.	14057177	- 1395 - 2665 - 2497	4.446.043.71	6 31.1 1 16.7 5 28.1 2 26.5 9	17.81 11.36 14.82	31 177 90	0. 22 0. 10 0. 10
nt 1 Pammel a Seamou	1 S M-32 2 S M-32 3 S M-32 4 S M-32 5 S M-32	8 39. 963 6 40. 058 7 40. 034 9 40. 055 2 40. 063	549 21.6 524 21.6 498 - 21.6 470 - 21.6 437	6. 0 569 176 3	0. 28 52 0. 16 72 1. 08 53 0. 72 11 0. 55	14057177149	- 1395 - 2665 - 2497 - 2631	4.446.043.711.05	6 31.1 1 16.7 5 28.1 2 26.5 9	17.81 11.36 14.82 14.16	31 177 90 30	0. 22 0. 10 0. 10
nt 1 Pammel a Seamou nt 1	1 S M-32 2 S M-32 3 S M-32 4 S M-32 5 S M-32 6	8 39. 963 6 40. 058 7 40. 034 9 40. 055 2 40. 063 9	21.6 524 21.6 524 21.6 498 - 21.6 437 - 21.6 368	569 176 3 114 9	0. 28 52 0. 16 72 1. 08 53 0. 72 11 0. 55 64	14057177	- 1395 - 2665 - 2497	4.446.043.71	6 31.1 1 16.7 5 28.1 2 26.5 9	17.81 11.36 14.82	31 177 90	0. 22 0. 10 0. 10 0. 13
nt 1 Pammel a Seamou	1 S M-32 2 S M-32 3 S M-32 4 S M-32 5 S M-32	8 39. 963 6 40. 058 7 40. 034 9 40. 055 2 40. 063	549 21.6 524 21.6 498 - 21.6 470 - 21.6 437	6. 0 569 176 3	0. 28 52 0. 16 72 1. 08 53 0. 72 11 0. 55	14057177149	- 1395 - 2665 - 2497 - 2631	4.446.043.711.05	6 31.1 1 16.7 5 28.1 2 26.5 9	17.81 11.36 14.82 14.16	31 177 90 30	0. 22 0. 10 0. 10

Seamou nt 1	32 7	4	300		98							
Pammel	S											
a	M-	40.	_		2.							
Seamou	32	071	21.6	303	52		_		36.8			0.
nt 1	8	9	257	8	32	301	2567	2.89	5	18.30	161	10
Pammel	Š		20,	Ü	J _	501	2007	2.07	J	10.50	101	10
a	M-	40.	_		0.							
Seamou	32	094	21.6	139	49		_		27.2			0.
nt 1	9	0	229	8	11	87	2633	1.28	7	13.53	103	06
Pammel	S											
a	M-	40.	_		0.							
Seamou	33	107	21.6		24		_		23.1			0.
nt 1	0	9	212	599	36	84	2763	3.83	6	15.34	137	14
Pammel	S											
a	M-	40.	-		0.							
Seamou	33	173	21.6	115	97		-		34.7			0.
nt 1	1	4	196	5	16	221	3043	1.99	9	16.89	35	19
Pammel	S											
a	M-	40.	-		0.							
Seamou	33	119	21.6		12		-		19.5			0.
nt 1	2	7	063	427	57	59	(27/)4	7.87	4	14.03	171	14
Pammel	S											
a	М-	40.	-		0.							
Seamou	33	142	21.6		47		-		27.8			0.
nt 1	3	7	037	809	78	214	2981	5.04	0	19.37	173	26
Pammel	S											
a	M-	39.	-		1.							
Seamou	33	890	21.4	126	21		-		35.7			0.
nt 1	4	8	601	3	09	263	2700	1.46	0	17.34	179	20
Pammel	S											
a	М-	39.	-		0.							
Seamou	33	938	27.4		47		-		26.9			0.
nt 1	5	9	5,7	911	92	115	3013	3.54	4	15.84	51	13
Pammel	S	•										
a	M-	39.	-	110	0.				22.1			0
Seamou	33	945	21.4	110	92	261	-	2 (0	33.1	21.66	0	0.
nt 1	6	3	471	1	04	264	3007	2.68	7	21.66	0	24
Pammel	S	20			0							
a	M-	39.	-		0.				24.4			0
Seamou	33	942	21.4	000	34	126	-	7.07	24.4	1 6 0 1	12	0.
nt 1	7	1	391	889	73	136	3049	7.27	1	16.01	43	15
Pammel	S	40			0							
a	M-	40.	21.5		0.				21.5			0
Seamou	33	078	21.5	<i>5</i> 40	21	1.40	2746	1.02	31.5	22.02	2	0.
nt 1	8	4	942	548	50	148	2746	1.92	8	23.03	3	27
Pammel	S M	40.			Ω							
a Seamou	M- 33	40. 143	21.5		0. 39				22.7			0.
nt 1	<i>33</i>	143 5	21.3 896	750	39 79	103	3026	6.57	3	14.76	133	0. 14
111 1	フ	J	070	130	17	103	3020	0.57	J	14.70	133	14

Pammel	S											
a	M-	39.	-		0.							
Seamou	34	914	21.5		49		-		27.3			0.
nt 1	0	5	839	812	96	186	1794	1.83	7	18.36	1	23
Pammel	S											
a	M-	39.	-		0.							
Seamou	34	920	21.5		12		-		21.6			0.
nt 1	1	8	765	443	57	71	1969	4.55	4	15.51	7	16
Pammel	S											
a	M-	39.	-		0.							
Seamou	34	924	21.5	116	94		-		32.6			0.
nt 1	2	0	696	0	58	281	2046	0.59	8	21.99	178	24
Pammel	S											
a	M-	40.	-		0.							
Seamou	34	151	21.6		63		-		13.3			0.
nt 1	3	0	259	914	45	75	2985	2 18	7	9.08	21	08
Pammel	S											
a	M-	39.	-		4.							
Seamou	34	629	21.6	421	05		-		33.4			0.
nt 1	4	5	182	9	05	666	1535	1.44	5	21.92	64	16
Pammel	S											
a	M-	39.	-		1.							
Seamou	34	859	21.5	138	31		_		46.2			0.
nt 1	5	3	794	1	22	29 2	1799	2.87	7	21.99	9	21
Pammel	S											
a	M-	39.	-		ì							
Seamou	34	815	21.5	129	25		-		28.9			0.
nt 1	6	3	787	9	85	275	1882	5.98	1	19.32	176	21
Pammel	S											
a	M-	39.	-		0.							
Seamou	34	872	21.5	115	94		-		27.8			0.
nt 1	7	1	725	()	33	199	1908	0.42	3	12.61	176	17
Pammel	S											
a	M-	39.			0.							
Seamou	34	841	215	114	65		-		25.9			0.
nt 1	8	6	112	3	06	160	1974	2.23	8	17.44	120	14
Pammel	S											
a	M-	39.	-		1.							
Seamou	34	801	21.5	125	15		-		27.7			0.
nt 1	9	7	683	7	43	264	1737	0.66	0	17.97	173	21
Pammel	S											
a	M-	39.	-		0.							
Seamou	35	836	21.5		34		-		27.3			0.
nt 1	0	1	586	983	33	138	2034	1.71	1	17.66	153	14
Pammel	S											
a	M-	39.	-		0.							
Seamou	35	907	21.5		11		-		19.1			0.
nt 1	1	9	569	415	82	70	2195	5.97	2	12.80	148	17
Pammel	S	39.	-	231	2.		-		33.1			0.
a	M-	804	21.5	6	19	511	1612	3.44	9	22.36	140	22

Seamou nt 1	35 2	3	539		34							
Pammel	S											
a	M-	39.	_		0.							
Seamou	35	824	21.5		55		_		31.0			0.
nt 1	3	0	533	971	80	230	1892	6.90	5	22.36	156	24
Pammel	S	U	333	7/1	00	230	1072	0.70	3	22.30	130	27
a	M-	39.	_		0.							
Seamou	35	887	21.5	103	74		_		35.2			0.
nt 1	4	0	510	7	95	197	2184	4.88	8	22.09	32	19
Pammel	S	Ü	210	,	,,	1,,	210.		Ö	22.05	3 -	17
a	M-	39.	_		1.							
Seamou	35	850	21.5	143	37		_		34.5			0.
nt 1	5	7	437	2	76	291	2017	5.41	7	23.08	138	20
Pammel	S											
a	M-	39.	_		0.							
Seamou	35	818	21.5		51		_		31.8			0.
nt 1	6	6	437	980	21	196	1812	8.09	4	20.91	30	20
Pammel	S											
a	M-	39.	-		0.							
Seamou	35	876	21.5		07				19.5			0.
nt 1	7	6	408	346	99	45	(23.)5	6.54	0	13.44	135	13
Pammel	S											
a	M-	39.	-		0.							
Seamou	35	835	21.5	121	71		-		30.0			0.
nt 1	8	1	405	1	49	222	1959	3.42	4	18.41	90	18
Pammel	S											
a	M-	39.	-		C.							
Seamou	35	800	21.5		11		-		20.6			0.
nt 1	9	1	391	419	05	59	1628	5.85	8	14.81	58	14
Pammel	S											
a	M-	39.	-		1.							
Seamou	36	946	27.5		14		-		26.4			0.
nt 1	0	7	3,1	7	97	223	2657	0.92	7	15.34	33	15
Pammel	S											
a	M-	39.			2.							
Seamou	36	862	21.5	167	09	200	-	2.02	24.0	1.500	1.60	0.
nt 1	1	2	253	9	63	309	2067	3.83	2	16.92	169	18
	S	20			0							
D	M-	39.	-		0.				25.2			0
Bassas	36	609	21.7	714	37	100	2100	2.00	25.3	15.00	1.00	0.
da India	2	1	808	714	51	123	2199	2.89	8	15.09	166	17
	S	20			1							
Daggag	M-	39.	21.7	150	1.				20.8			0
Bassas	36	611	21.7	159	42	210	2150	0.22	29.8	20.00	2	0.
da India	3 S	4	542	9	47	319	2159	0.32	0	20.08	2	20
	S M-	39.			Ω							
Raccoo	M- 36	39. 577	- 21 7		0. 48				36.2			0.
Bassas da India	30 4	377	21.7 479	821	48 94	332	1518	6.44	30.2 0	28.56	159	0. 40
ua muid	4	3	4/7	041	74	332	1310	0.44	U	20.30	139	40

	S											
_	M-	39.	-		0.							
Bassas	36	585	21.7	766	42	212	- 1550	5 16	35.6	25 51	157	0.
da India	5 S	4	318	766	20	212	1559	5.46	0	25.51	157	28
	M-	39.	_		1.							
Bassas	36	626	21.7	140	26		-		33.5			0.
da India	6	9	275	3	88	353	1993	9.91	9	22.94	23	25
	S	20			0							
Daggag	M- 36	39. 586	- 21.7		0.				10 0			0
Bassas da India	30 7	380 4	21.7 274	402	11 08	35	- 1596	0.96	18.0 5	9.42	164	0. 09
ua muia	Ś	7	217	702	00	33	1370	0.50	,). \ 2	104	0)
	M-	39.	-		0.							
Bassas	36	613	21.7		09		-		.23.8			0.
da India	8	4	237	360	33	50	1899	5 08	8	14.53	135	14
	S	20			0							
Bassas	M- 36	39. 590	21.7		0. 26				24.5			0.
da India	9	8	231	627	56	106	1651	2.97	4	15.68	157	0. 17
	S	Ü		02.		100	1301		·	10.00	10,	
	M-	39.	-		0.							
Bassas	37	601	21.7		31		-		28.0			0.
da India	0	2	208	667	00	130	1563	6.78	1	21.41	53	20
	S M-	39.			C							
Bassas	37	59. 581	21.7		6		_		21.2			0.
da India	1	5	202	395	42	36	1564	4.70	0	13.47	52	09
	S					,					-	
	M-	39.	-		0.							
Bassas	37	596	21.7		34	221	-	5.0 0	28.3	21.40	2.1	0.
da India	2	7	156	7.3	08	231	1536	7.30	8	21.49	21	32
	S M-	39.			0.							
Bassas	37	647	217		37		_		26.4			0.
da India	3	2	150	713	33	148	2344	1.29	3	18.44	4	21
	S											
	M-	39.	-		0.				27.0			0
Bassas	37	604	21.7	5.6.1	23	00	2000	0.71	25.9	10.21	17	0.
da India	4 S	7	963	564	40	88	2099	9.71	0	18.31	17	16
	M-	39.	_		0.							
Bassas	37	667	21.7	106	84		-		26.5			0.
da India	5	9	132	3	32	206	2460	5.49	1	19.01	14	19
	S											
D	M-	39.	- 21.7		0.				20.2			0
Bassas da India	37 6	599 9	21.7 097	879	54 75	218	1512	0.97	30.2 4	21.47	116	0. 25
Bassas	S	39.	-	017	0.	210	-	0.71	7	∠1. 1 /	110	0.
da India	M-	992	21.7	373	09	26	2341	0.55	7.40	3.79	15	07

	37 7	4	085		54							
Bassas da India	S M- 37 8	39. 575 7	- 21.7 071	358	0. 08 86	42	- 1878	1.25	13.9 6	8.89	165	0. 12
Bassas da India	S M- 37 9 S	39. 614 6	21.7 039	121	1. 06 03	297	- 1798	4.52	31.0	21.46	154	0. 24
Bassas da India	M- 38 0 S	39. 651 0	21.7 012	618	0. 25 43	114	- 2364	6.14	27.4	17.14	74	0. 19
Bassas da India	M- 38 1 S	40. 094 6	21.6 963	459	0. 12 54	45	2903	2.38	13.0	8.25	115	0. 10
Bassas da India	M- 38 2 S	39. 584 7	21.6 905	563	0. 19 14	84	20.2	0.84	21.7	12.74	75	0. 15
Bassas da India	M- 38 3 S	39. 601 5	21.6 893	368	0. 09 58	46	- 1739	7.80	25.7 9	16.74	131	0. 13
Bassas da India	M- 38 4 S	39. 581 1	21.6 880	599	C. 15 20	48	- 2049	4.73	23.7	11.58	64	0. 08
Bassas da India	M- 38 5 S	39. 598 5	21.6 765	198 5	2. 99 29	469	- 1747	2.77	32.6	23.96	165	0. 24
Bassas da India	M- 38 6 S	39. 612 2	21.6 734	431	0. 13 47	51	- 1926	3.64	20.9	11.98	90	0. 12
Bassas da India	M- 38 7 S	39. 618 4	21.6 716	753	0. 38 99	107	2017	3.18	23.9	14.29	122	0. 14
Bassas da India	M- 38 8 S	39. 611 5	21.6 680	300	0. 06 38	38	- 1940	2.71	10.3	7.78	0	0. 13
Bassas da India	M- 38 9	39. 587 3	21.6 653	666	0. 31 55	152	- 1974	8.37	30.6	21.59	176	0. 23

	S											
	M-	39.	-		0.							
Bassas	39	613	21.6	202	05	2.4	-	7.06	22.0	1 4 41	70	0.
da India	0 S	6	634	293	87	24	1846	7.96	6	14.41	72	08
	S M-	39.			0.							
Bassas	39	609	21.6		44		_		26.1			0.
da India	1	6	585	771	41	171	1723	8.33	8	20.81	152	22
	S											
	M-	39.	-		1.							
Bassas	39	638	21.6	166	74		-		32.0			0.
da India	2	2	565	5	86	348	1959	2.13	4	22.21	37	21
	S	20			0							
D	M-	39.	-	120	0.				21.2			0
Bassas	39 3	584 2	21.6 557	138 4	91 38	321	2136	3 22	$\frac{31.3}{0}$	19.36	103	0. 23
da India	S	2	331	4	30	321	2130	3	U	19.30	103	23
	M-	39.	_		0.							
Bassas	39	594	21.6		09		- (11.8			0.
da India	4	2	552	358	38	49	213>	3.94	2	7.59	75	14
	S											
	M-	39.	-		0.							
Bassas	39	626	21.6		27		-		22.5			0.
da India	5	5	546	816	93	7'	2004	1.58	9	11.35	58	10
	S	20										
Daggag	M-	39.	21.6		25				25.5			0
Bassas	39	616	21.6	590	25	108	- 1808	3.03	25.5	14 21	157	0. 18
Bassas da India	39 6		21.6 529	590		108	- 1808	3.03	25.5 2	14.21	157	0. 18
	39 6 S	616 6		590	25	108	1808	3.03		14.21	157	
	39 6	616		590	25 62	108	- 1808	3.03		14.21	157	
da India	39 6 S M-	616 6 39.	529	590 6\ 3	25 62 0.	108 126	- 1808 - 2431	3.03 7.28	2	14.21 19.48	157 153	18
da India Bassas	39 6 S M- 39 7 S	616 6 39. 696 0	529 - 21.6		25 62 0. 26 25		-		2 26.5			18 0.
da India Bassas da India	39 6 S M- 39 7 S M-	616 6 39. 696 0	529 - 21.6 524		25 62 0. 26 25 0.		-		2 26.5 9			18 0. 18
da India Bassas da India Bassas	39 6 S M- 39 7 S M- 39	616 6 39. 696 0 39. 647	529 21.6 524 21.6	6) 3	25 62 0. 26 25 0. 37	126	- 2431	7.28	2 26.5 9 29.0	19.48	153	0. 18 0.
da India Bassas da India	39 6 S M- 39 7 S M- 39 8	616 6 39. 696 0	529 - 21.6 524		25 62 0. 26 25 0.		-	7.28	2 26.5 9			18 0. 18
da India Bassas da India Bassas	39 6 S M- 39 7 S M- 39 8 S	616 6 39. 696 0 39. 647 0	529 21.6 524 21.6	6) 3	25 62 0. 26 25 0. 37 21	126	- 2431	7.28	2 26.5 9 29.0	19.48	153	0. 18 0.
Bassas da India Bassas da India	39 6 S M- 39 7 S M- 39 8 S M-	616 6 39. 696 0 39. 647 0	529 21.6 524 21.6 483	6ì 3 824	25 62 0. 26 25 0. 37 21	126	- 2431	7.28	2 26.5 9 29.0 0	19.48	153	0. 18 0. 31
Bassas da India Bassas da India	39 6 S M- 39 7 S M- 39 8 S M- 39	616 6 39. 696 0 39. 647 0 39. 676	529 21.6 524 21.6 483	6\(\partial\) 824	25 62 0. 26 25 0. 37 21 3. 33	126 259	2431 2055	7.28 4.39	2 26.5 9 29.0 0	19.48 21.91	153 5	0. 18 0. 31
Bassas da India Bassas da India	39 6 S M- 39 7 S M- 39 8 S M-	616 6 39. 696 0 39. 647 0	529 21.6 524 21.6 483	6ì 3 824	25 62 0. 26 25 0. 37 21	126	- 2431	7.28 4.39	2 26.5 9 29.0 0	19.48	153	0. 18 0. 31
Bassas da India Bassas da India	39 6 S M- 39 7 S M- 39 8 S M- 39 9	616 6 39. 696 0 39. 647 0 39. 676	529 21.6 524 21.6 483	6\(\partial\) 824	25 62 0. 26 25 0. 37 21 3. 33	126 259	2431 2055	7.28 4.39	2 26.5 9 29.0 0	19.48 21.91	153 5	0. 18 0. 31
Bassas da India Bassas da India	39 6 S M- 39 7 S M- 39 8 S M- 39 9 S	616 6 39. 696 0 39. 647 0 39. 676	529 21.6 524 21.6 483 - 21.6 462	6\(\partial\) 824	25 62 0. 26 25 0. 37 21 3. 33 84	126 259	2431 2055	7.28 4.39	2 26.5 9 29.0 0	19.48 21.91	153 5	0. 18 0. 31
Bassas da India Bassas da India Bassas da India	39 6 S M- 39 7 S M- 39 8 S M- 39 9 S M- 40 0	616 6 39. 696 0 39. 647 0 39. 676 0	529 21.6 524 21.6 483 - 21.6 462	6\ 3 824 252 5	25 62 0. 26 25 0. 37 21 3. 33 84 2.	126 259	2431 2055	7.28 4.39 3.48	2 26.5 9 29.0 0 33.5 9	19.48 21.91 21.19	153 5	0. 18 0. 31 0. 18
Bassas da India Bassas da India Bassas da India	39 6 S M- 39 7 S M- 39 8 S M- 39 9 S M- 40 0 S	616 6 39. 696 0 39. 647 0 39. 676 0 39. 595	529 21.6 524 21.6 483 - 21.6 462	824 252 5	25 62 0. 26 25 0. 37 21 3. 33 84 2. 47 66	126 259 463	2431 - 2055 - 2236	7.28 4.39 3.48	2 26.5 9 29.0 0 33.5 9	19.48 21.91 21.19	153 5 98	0. 18 0. 31 0. 18
Bassas da India Bassas da India Bassas da India	39 6 S M- 39 7 S M- 39 8 S M- 39 9 S M- 40 0 S M-	616 6 39. 696 0 39. 647 0 39. 676 0 39. 595 1	529 21.6 524 21.6 483 - 21.6 462 - 21.6 437	6\ 8 824 252 5	25 62 0. 26 25 0. 37 21 3. 33 84 2. 47 66	126 259 463	2431 - 2055 - 2236	7.28 4.39 3.48	2 26.5 9 29.0 0 33.5 9	19.48 21.91 21.19	153 5 98	0. 18 0. 31 0. 18
Bassas da India Bassas da India Bassas da India Bassas da India Bassas da India	39 6 S M- 39 7 S M- 39 8 S M- 39 9 S M- 40 0 S M- 40	616 6 39. 696 0 39. 647 0 39. 676 0 39. 595 1 40. 027	529 21.6 524 21.6 483 - 21.6 462 - 21.6 437	6\ 3 824 252 5 181 1	25 62 0. 26 25 0. 37 21 3. 33 84 2. 47 66	126 259 463 407	2431 2055 2055 - 2236	7.28 4.39 3.48 2.75	2 26.5 9 29.0 0 33.5 9 32.1 0	19.48 21.91 21.19 20.62	15359832	0. 18 0. 31 0. 18 0. 22
Bassas da India Bassas da India Bassas da India Bassas da India Bassas da India	39 6 S M- 39 7 S M- 39 8 S M- 39 9 S M- 40 0 S M- 40 1	616 6 39. 696 0 39. 647 0 39. 676 0 39. 595 1 40. 027 9	529 21.6 524 21.6 483 - 21.6 462 - 21.6 437 - 21.6 147	6\(\partial 3\) 824 252 5 181 1 135 9	25 62 0. 26 25 0. 37 21 3. 33 84 2. 47 66 1. 12 02	126 259 463	2431 - 2055 - 2236	7.28 4.39 3.48	2 26.5 9 29.0 0 33.5 9 32.1 0	19.48 21.91 21.19	153 5 98	0. 18 0. 31 0. 18 0. 22
Bassas da India Bassas da India Bassas da India Bassas da India Bassas da India	39 6 S M- 39 7 S M- 39 8 S M- 39 9 S M- 40 0 S M- 40	616 6 39. 696 0 39. 647 0 39. 676 0 39. 595 1 40. 027	529 21.6 524 21.6 483 - 21.6 462 - 21.6 437	6\ 3 824 252 5 181 1	25 62 0. 26 25 0. 37 21 3. 33 84 2. 47 66	126 259 463 407	2431 2055 2055 - 2236	7.28 4.39 3.48 2.75	2 26.5 9 29.0 0 33.5 9 32.1 0	19.48 21.91 21.19 20.62	15359832	0. 18 0. 31 0. 18 0. 22

	40 2	6	081		42							
Bassas	S M- 40	39. 646	- 21.6		0. 18		_	10.0	26.5			0.
da India	3 S	9	014	516	01	83	1347	5	3	19.16	147	16
Bassas da India	M- 40 4	39. 703 4	21.6 007	567	0. 23 15	134	- 1699	5.37	29.9 9	21.59	110	0. 24
da maa	S M-	39.	-	207	1.	15.	10,7,7	0.07		21.09	110	2.
Bassas da India	40 5 S	614 8	21.6 006	128 6	04 30	325	- 1704	4.87	31.2	23.90	86	0. 25
Bassas	M- 40	39. 626	21.5	121	0. 70		-		31.5			0.
da India	6 S M-	0 39.	859	1	49 0.	269	1535	3.27	5	22.83	79	22
Bassas da India	40 7	855 2	21.5 721	253	04 05	22	20.8	1.92	11.9 6	6.68	0	0. 09
Bassas	S M- 40	39. 635	21.5		0. 17		_		30.0			0.
da India	8 S	0	716	492	7.2	150	1089	8.40	5	20.96	31	30
Bassas da India	M- 40 9	39. 851 7	21.5 707	293	(). ()6 11	44	2040	3.80	11.3	9.09	0	0. 15
	S M-	39.	-		0.		2010	3.00		7.07	Ü	
Bassas da India	41 0 S	886	27.5 620	116 6	95 07	182	2011	2.29	28.5 7	16.24	1	0. 16
Bassas	M- 41	39. 857	21.5		0. 08		-		14.1			0.
da India	1 S M-	5 39.	645	351	25 0.	44	2081	5.89	0	9.14	84	12
Bassas da India	41 2	801	21.5 612	303	06 64	55	- 1691	5.39	17.5 0	11.78	0	0. 18
Bassas	S M- 41	39. 860	21.5		0. 04		_		17.9			0.
da India	3 S	3	606	252	37	56	2124	2.97	2	11.23	90	22
Bassas da India	M- 41 4	39. 622 7	21.5 586	132	0. 01 24	31	- 1064	13.8 8	13.9 4	13.91	0	0. 24

	S											
	M-	39.	-		0.							
Bassas	41	625	21.5		07				21.5			0.
da India	5	9	581	357	36	82	-967	7.26	4	16.93	163	23
	S	20			0							
Daggag	M-	39.	- 21.5		0.				20 6			0
Bassas da India	41 6	917 6	21.5 550	432	13 60	134	2232	3.29	28.6 6	19.06	18	0. 31
da maia	S	U	330	734	00	134	2232	3.27	U	17.00	10	31
	M-	39.	_		0.							
Bassas	41	861	21.5		19		_	12.7	33.3			0.
da India	7	0	545	522	73	153	2067	3	1	23.20	165	29
	S											
	M-	39.	-		0.							
Bassas	41	609	21.5	224	04		-	12.8	?1.9	15.05	0	0.
da India	8 S	0	504	234	04	55	1233	1	8	17.87	0	23
	S M-	39.			0.							
Bassas	41	766	21.5		0.		- (15.2			0.
da India	9	5	499	261	89	30	1396	4.83	8	9.98	162	12
	S											
	M-	39.	-		0.							
Bassas	42	761	21.5		06		-		22.4			0.
da India	0	9	494	305	56	4	1305	5.13	0	13.40	150	16
	S	•										
	M-	39.	_		C							
ъ	40		01.5					10.6	21.6			0
Bassas	42	607	21.5	205	03	10	- 1225	13.6	21.6	17.20	00	0.
Bassas da India	1		21.5 482	205		48	1225	13.6 4	21.6	17.28	90	0. 24
	1 S	607 9		205	C3 03	48	1225			17.28	90	
da India	1 S M-	607 9 39.	482	205	03 03 0.	48	1225		2	17.28	90	24
	1 S	607 9		205	C3 03	48 52	1225 - 1422			17.28 10.83	90 160	
da India Bassas	1 S M- 42	607 9 39. 772	482 - 21.5		03 03 0. 07		-	4	2 18.5			240.
da India Bassas da India	1 S M- 42 2 S M-	607 9 39. 772 8 39.	482 21.5 456	3.2	0. 0. 07 22 0.		-	4	2 18.5 9			240.
da India Bassas da India Bassas	1 S M- 42 2 S M- 42	607 9 39. 772 8 39. 777	482 21.5 456 21.5	3.2	0. 0. 07 22 0. 55	52	- 1422 -	2.96	2 18.5 9	10.83	160	24 0. 17 0.
da India Bassas da India	1 S M- 42 2 S M- 42 3	607 9 39. 772 8 39.	482 21.5 456	3.2	0. 0. 07 22 0.		-	2.96	2 18.5 9			24 0. 17
da India Bassas da India Bassas	1 S M- 42 2 S M- 42 3 S	607 9 39. 772 8 39. 777 8	482 21.5 456 21.5	3.2	0. 0. 07 22 0. 55 35	52	- 1422 -	2.96	2 18.5 9	10.83	160	24 0. 17 0.
Bassas da India Bassas da India	1 S M- 42 2 S M- 42 3 S M-	607 9 39. 772 8 39. 777 8	482 21.5 456 21.5 420	3 2 120 0	0. 0. 07 22 0. 55 35	52	- 1422 -	2.96	2 18.5 9 30.9 9	10.83	160	24 0. 17 0. 20
Bassas da India Bassas da India	1 S M- 42 2 S M- 42 3 S M- 42	607 9 39. 772 8 39. 777 8 39. 803	482 21.5 456 21.5 420	3. 2 120 0	0. 0. 07 22 0. 55 35 0. 42	52 241	- 1422 - 1398	42.962.20	2 18.5 9 30.9 9	10.83 20.71	160 165	24 0. 17 0. 20
Bassas da India Bassas da India	1 S M- 42 2 S M- 42 3 S M- 42 4	607 9 39. 772 8 39. 777 8	482 21.5 456 21.5 420	3 2 120 0	0. 0. 07 22 0. 55 35	52	- 1422 -	2.96	2 18.5 9 30.9 9	10.83	160	24 0. 17 0. 20
Bassas da India Bassas da India	1 S M- 42 2 S M- 42 3 S M- 42	607 9 39. 772 8 39. 777 8 39. 803	482 21.5 456 21.5 420	3. 2 120 0	0. 0. 07 22 0. 55 35 0. 42	52 241	- 1422 - 1398	42.962.20	2 18.5 9 30.9 9	10.83 20.71	160 165	24 0. 17 0. 20
Bassas da India Bassas da India	1 S M- 42 2 S M- 42 3 S M- 42 4 S	607 9 39. 772 8 39. 777 8 39. 803 5	482 21.5 456 21.5 420	3. 2 120 0	0. 0. 07 22 0. 55 35 0. 42 78	52 241	- 1422 - 1398	42.962.20	2 18.5 9 30.9 9	10.83 20.71	160 165	24 0. 17 0. 20
Bassas da India Bassas da India Bassas da India	1 S M- 42 2 S M- 42 3 S M- 42 4 S M- 42 5	607 9 39. 772 8 39. 777 8 39. 803 5	482 21.5 456 21.5 420 - 21.5 300	3. 2 120 0	0. 0. 07 22 0. 55 35 0. 42 78	52 241	- 1422 - 1398	42.962.20	2 18.5 9 30.9 9	10.83 20.71	160 165	24 0. 17 0. 20
Bassas da India Bassas da India Bassas da India	1 S M- 42 2 S M- 42 3 S M- 42 4 S M- 42 5 S	607 9 39. 772 8 39. 777 8 803 5 39. 818 7	21.5 456 21.5 420 21.5 300	3 2 120 0 101 4	0. 0. 07 22 0. 55 35 0. 42 78 1. 16 85	52 241 174	- 1422 - 1398 - 1617	42.962.203.29	2 18.5 9 30.9 9 30.4 8	10.83 20.71 19.48	160 165 42	24 0. 17 0. 20 0. 17
Bassas da India Bassas da India Bassas da India	1 S M- 42 2 S M- 42 3 S M- 42 4 S M- 42 5 S M- 42 5 M- 42 5 M- 42 5 M- 42 5 M- 42 5 M- 42 5 M- 42 5 M- 42 5 5 M- 42 5 5 M- 42 5 5 M- 42 5 5 M- 42 5 5 M- 42 5 5 M- 42 5 5 M- 42 5 5 M- 42 5 5 M- 42 5 5 M- 42 5 5 M- 42 5 M- 42 5 M- 42 5 M- 42 5 M- 42 5 M- 42 5 M- 42 5 M- 42 5 M- 42 5 M- 42 5 M- 42 5 M- 42 5 M- 42 5 M- 42 5 M- 42 5 M- 42 5 M- 42 5 M- 42 5 5 5 M- 42 5 5 M- 42 5 5 M- 42 5 5 M- 42 5 5 M- 42 5 5 5 5 5 5 5 5 5 5 5 5 5 5 5 5 5 5	607 9 39. 772 8 39. 777 8 39. 803 5 39. 818 7	21.5 456 21.5 420 - 21.5 300 - 21.5 240	3 2 120 0 101 4	0. 0. 07 22 0. 55 35 0. 42 78 1. 16 85 0.	52 241 174	- 1422 - 1398 - 1617	42.962.203.29	2 18.5 9 30.9 9 30.4 8	10.83 20.71 19.48	160 165 42	24 0. 17 0. 20 0. 17
Bassas da India Bassas da India Bassas da India Bassas da India Bassas da India	1 S M- 42 2 S M- 42 3 S M- 42 4 S M- 42 5 S M- 42 4 S M- 42 42 4 S M- 42 4 S M- 42 5 5 S M- 42 5 S M- 42 5 S M- 42 5 S M- 42 5 S M- 42 5 S M- 42 5 S M- 42 5 S M- 42 5 S M- 42 5 S M- 42 5 S M- 42 S M- 42 S M- 42 S M- 42 S M- 42 S M- 42 S M- 42 S M- 42 S M- 42 S M- 42 S M- 42 S M- 42 S M- 42 S M- 42 S M- 42 S M- 42 S M- 42 S M- 42 S M- 42 S S M- 42 S M- 42 S M- 42 S M- 42 S M- 42 S M- 42 S M- 42 S M- 42 S M- 4 S M- 42 S M- 42 S M- 42 S M- 42 S M- 42 S M- 42 S M- 42 S M- 4 A 4 2 S M- 4 2 S M- 4 2 S M- 4 2 S M- 4 2 S M- 4 2 S M- 4 2 S M- 4 2 S M- 4 2 S M- 4 2 S M- 4 2 S M- 4 2 S M- 4 2 S M- 4 2 S M- 4 2 S M- 4 2 S M- 4 A 2 S M- 4 A 2 S M- 4 A 2 S M- 4 A 2 S M- 4 A 2 S M- 4 A 2 S M- 4 A 2 A 2 A 2 A 2 A 2 A 2 A 2 A 2 A 2 A	607 9 39. 772 8 39. 777 8 39. 803 5 39. 818 7	21.5 456 21.5 420 21.5 300 - 21.5 240	3 2 120 0 101 4 144 3	0. 0. 07 22 0. 55 35 0. 42 78 1. 16 85 0. 27	52 241 174 278	- 1422 - 1398 - 1617 - 1649	42.962.203.295.16	2 18.5 9 30.9 9 30.4 8 30.0 1	10.83 20.71 19.48 17.01	16016542159	24 0. 17 0. 20 0. 17 0. 19
Bassas da India Bassas da India Bassas da India Bassas da India Bassas da India	1 S M- 42 2 S M- 42 3 S M- 42 4 S M- 42 5 S M- 42 6	607 9 39. 772 8 39. 777 8 39. 803 5 39. 818 7	21.5 456 21.5 420 21.5 300 - 21.5 240 - 21.5 228	3 2 120 0 101 4	0. 0. 07 22 0. 55 35 0. 42 78 1. 16 85 0. 27 47	52 241 174	- 1422 - 1398 - 1617	42.962.203.29	2 18.5 9 30.9 9 30.4 8 30.0 1 27.0 0	10.83 20.71 19.48	160 165 42	24 0. 17 0. 20 0. 17 0. 19
Bassas da India Bassas da India Bassas da India Bassas da India Bassas da India	1 S M- 42 2 S M- 42 3 S M- 42 4 S M- 42 5 S M- 42 4 S M- 42 42 4 S M- 42 4 S M- 42 5 5 S M- 42 5 S M- 42 5 S M- 42 5 S M- 42 5 S M- 42 5 S M- 42 5 S M- 42 5 S M- 42 5 S M- 42 5 S M- 42 5 S M- 42 S M- 42 S M- 42 S M- 42 S M- 42 S M- 42 S M- 42 S M- 42 S M- 42 S M- 42 S M- 42 S M- 42 S M- 42 S M- 42 S M- 42 S M- 42 S M- 42 S M- 42 S M- 42 S S M- 42 S M- 42 S M- 42 S M- 42 S M- 42 S M- 42 S M- 42 S M- 42 S M- 4 S M- 42 S M- 42 S M- 42 S M- 42 S M- 42 S M- 42 S M- 42 S M- 4 A 4 2 S M- 4 2 S M- 4 2 S M- 4 2 S M- 4 2 S M- 4 2 S M- 4 2 S M- 4 2 S M- 4 2 S M- 4 2 S M- 4 2 S M- 4 2 S M- 4 2 S M- 4 2 S M- 4 2 S M- 4 2 S M- 4 A 2 S M- 4 A 2 S M- 4 A 2 S M- 4 A 2 S M- 4 A 2 S M- 4 A 2 S M- 4 A 2 A 2 A 2 A 2 A 2 A 2 A 2 A 2 A 2 A	607 9 39. 772 8 39. 777 8 39. 803 5 39. 818 7	21.5 456 21.5 420 21.5 300 - 21.5 240	3 2 120 0 101 4 144 3	0. 0. 07 22 0. 55 35 0. 42 78 1. 16 85 0. 27	52 241 174 278	- 1422 - 1398 - 1617 - 1649	42.962.203.295.16	2 18.5 9 30.9 9 30.4 8 30.0 1	10.83 20.71 19.48 17.01	16016542159	24 0. 17 0. 20 0. 17 0. 19

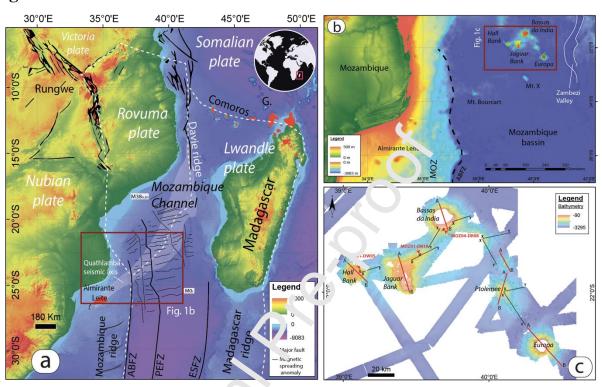
	42	5	169		26							
	7											
	S											
	M-	39.	-		0.							
Bassas	42	622	21.5		08				24.2			0.
da India	8	5	149	342	34	88	-555	6.83	0	19.52	17	26
	S											
	M-	39.	-		0.							
Bassas	42	825	21.2	114	70		-		15.4			0.
da India	9	1	995	0	52	77	3066	1.37	5	9.20	39	07

<u>Table 3:</u> Comparison of the offshore section of the volcanic ridges of Bassas da India/Europa complex, Hawaiian volcanoes (Mark and Moore, 1987; Fornari et al., 1988; Lonsdale, 1989; Clague et al., 2019), Canary Islands (Gee et al., 2001; Mitchen' et al., 2002; Acosta et al., 2003b), Grande Comore Island (Tzevahirtzian et al., 2021), and Galapagos and Fernandina Islands (Harpp et al., 2003; Geist et al., 2006, 2008).

	Average long axis slor e	Lenght	Width (max)					
Bassas da India/Europa complex								
Hall Bank (east)	8-11°	10 km	5 km					
Jaguar Bank (east)		20 km	10 km					
Bassas da India (east)	11	10 km	5 km					
Bassas da India (south)	6,	15 km	10 km					
Ptolemee (south)	4°	40 km	3-6 km					
Ptolemee (east)	6°	18 km	3 km					
PS1 (east)	4°	4° 30 km						
PS1 (south)	8°	15 km	3-5 km					
Canary) slands								
Cumbre Vieja Ridge	11-17°	38 km	27 km					
El Hierro Northeast Ridge	22°	15 km	26 km					
El Hierro Northwest Ridge	11-17°	16 km	26 km					
Hawaii Islands								
Puna ridge	2-4°	70 km	> 40 km					
Hilo Ridge	4 °	40 km	20 km					
Loihi	6-10°	11-19 km	20 km					
Comoros archipelago								
Southeast Karthala	4°	13 km	15 km					
Galap	pagos							
Genovesa	2-3°	50 km	20 km					

$\begin{tabular}{lll} Fernandina & & & & & & & & & \\ Fernandina & NW & Rift & & & 9^\circ & & & 13 & km & & 8 & km \\ \end{tabular}$

Figure 1



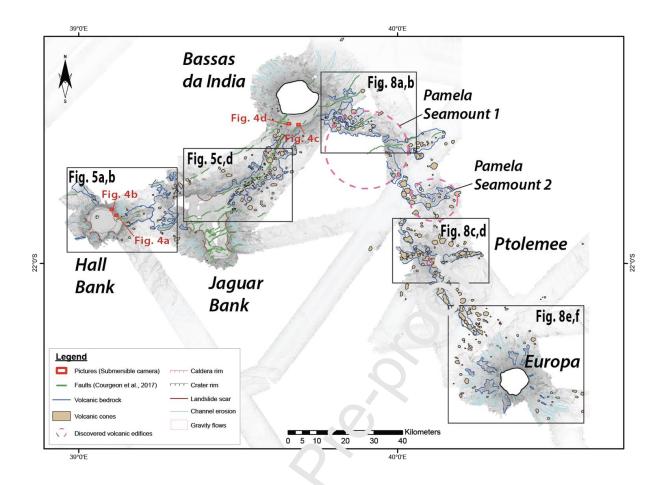


Figure 3

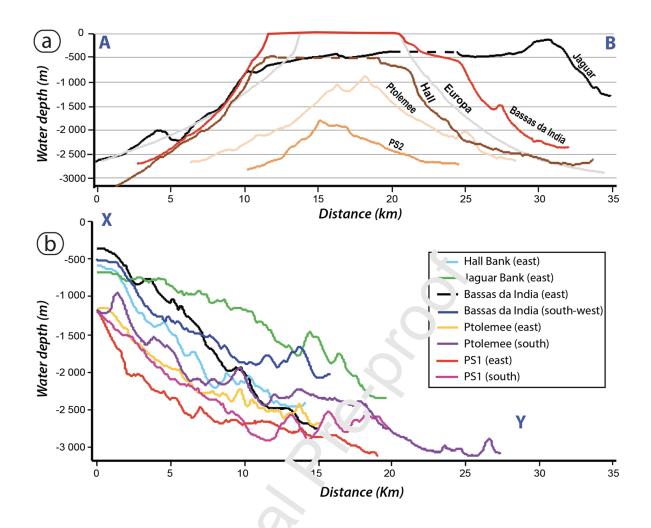


Figure 4


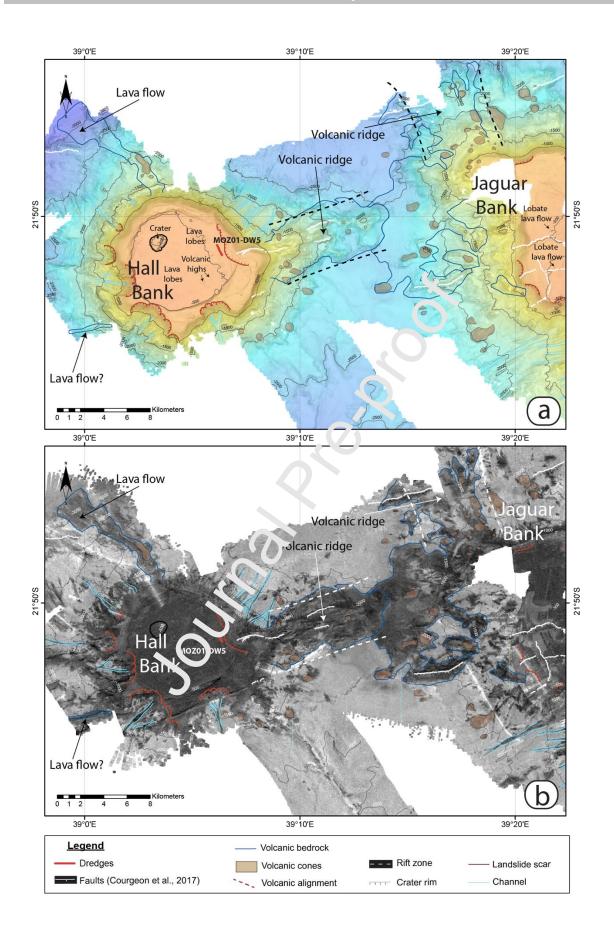


Figure 5



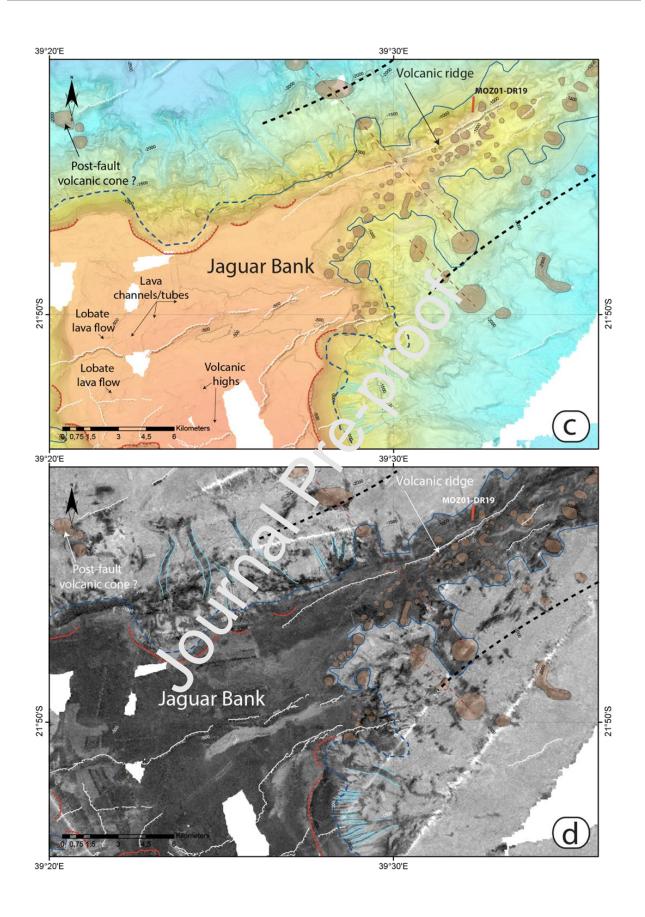


Figure 6

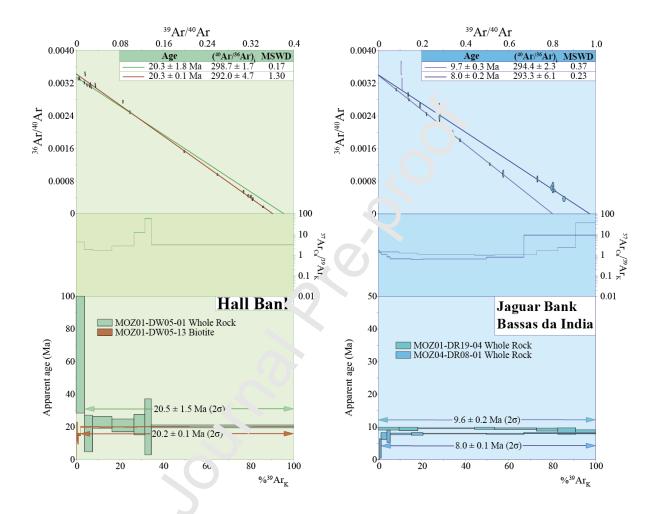


Figure 7

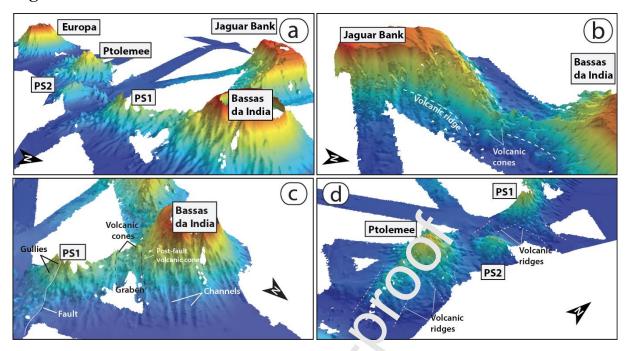
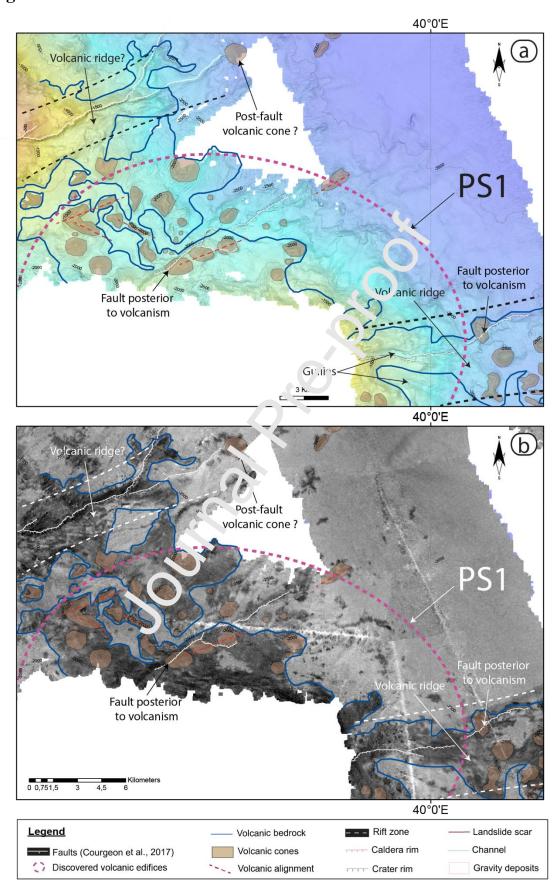
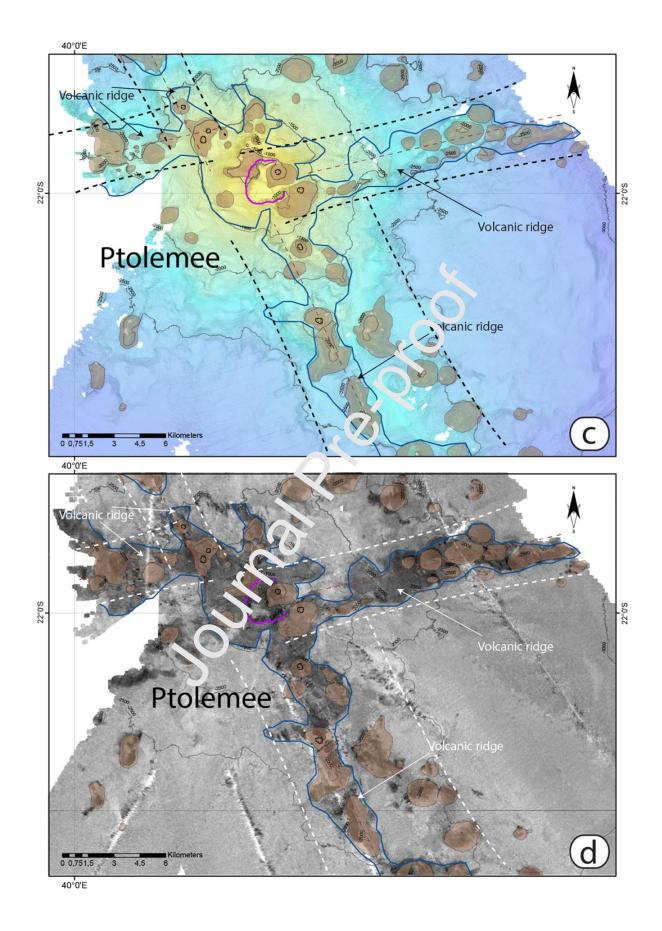


Figure 8





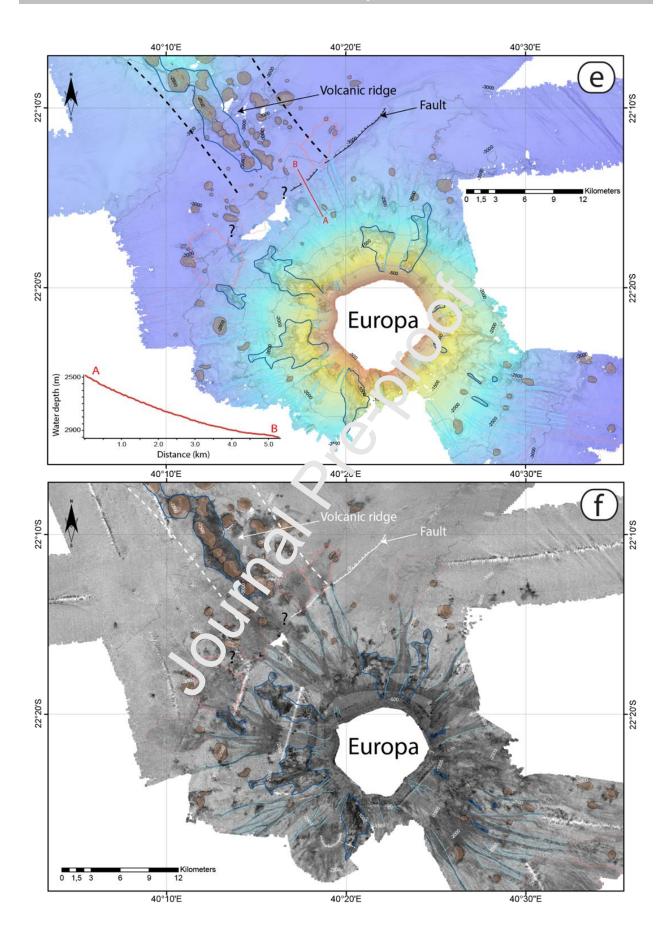


Figure 9

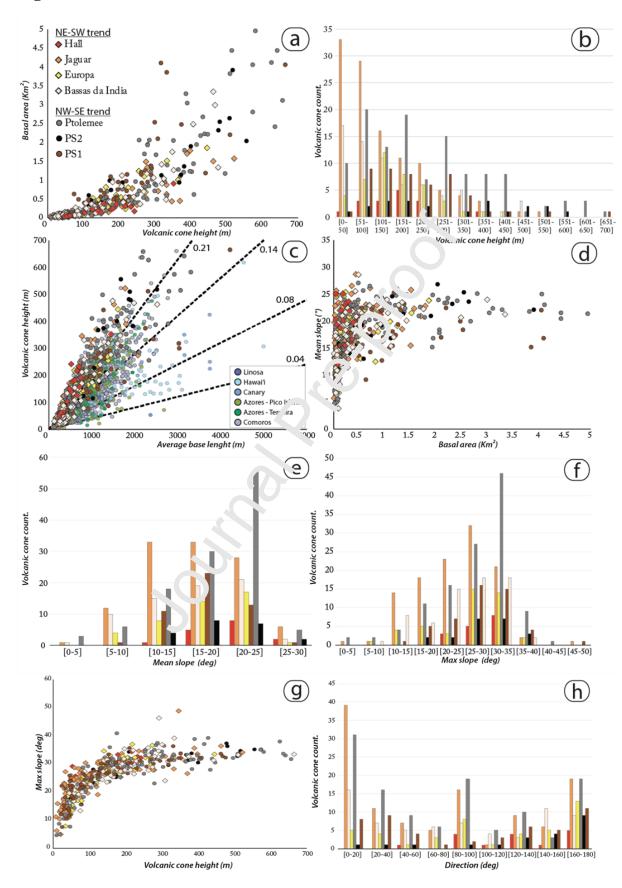


Figure 10

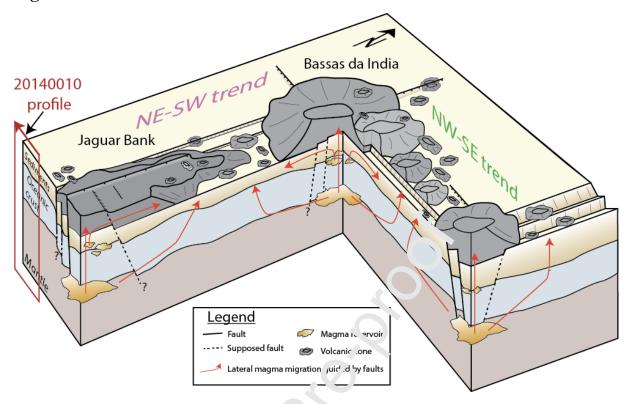
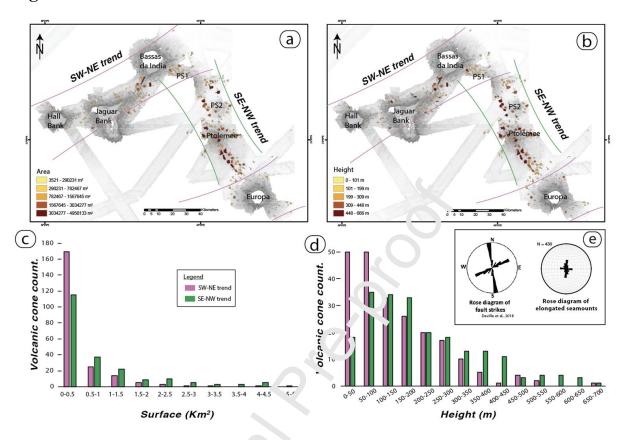


Figure 11



Supplementary material




Figure S1: Petrological characterist cs cf the dated samples. a) MOZ01-DW05-01 collected on the Hall Bank is characterized by a porphyritic texture made of olivine phenocrysts, mostly iddingsitized, set in a fine-gramed microcrystalline mesostasis. b) MOZ01-DW05-13 sample also collected on the Hall Bank has a moderately porphyritic texture, with phenocrysts set in a fine-grained microcrystalline mesostasis. The mineral assemblage includes alkali feldspar, nepheline, clinopyroxene biotite, titanite, amphibole and Fe-Ti oxides; Feldspar is the dominant phenocryst phase and occurs as large euhedral to sub-euhedral crystals (0.5 mm – 4 cm). Samples MOZ01-DR19-04 (c) and MOZ04-DR08-01 (d), collected on the east volcanic ridge of the Jaguar Bank and on Bassas da India, respectively, display similar textures and paragenesis. Porphyritic ultramafic rocks are composed of sub-euhedral to euhedral olivine and zoned clinopyroxene phenocrysts (< 1 cm) embedded in an oxidized matrix with clinopyroxene microcrysts (< 500 μm).

 $\underline{\text{Table S1}}$: $^{40}\text{Ar}/^{39}\text{Ar}$ incremental heating experiments on our dredged samples.

	MOZ01-DW5-1		J parameter 4.08E-03	error J 1.39E-05		-	Mass Discrimination (1+e) 1.009908	Err Discrimina 1.33E-03	tion						
step	40Ar	Error 40Ar	39Ar	Error 39Ar	38Ar	Error 38Ar	37Ar	Error 37Ar	36Ar	Error 36Ar	40Ar*/39Ar K	Error 40Ar*/39ArK	Apparent age (Mv)	Error Age (My)	Delay to
1	385.411568	0.428596	6.509944	0.029067	0.000001	0.010199	0.510051	0.010898	1.382542	0.019291	. 0	0.920563	age (iviy)	6.834839	196.9743
2	252.941334	0.428596	6.915365	0.029067	0.000001	0.010199	0.510051	0.010898	0.829109	0.019291	2.330799	0.920563	17.12405	5.896907	196.974
3	314.274656	0.396079	11.230689	0.020672	0.000001	0.008302	0.695231	0.026279	1.038852	0.015700	1.735863	0.434794	12.768531	3.187405	197.013
4	267.636822	0.192829	23.27455	0.065593	0.000001	0.009252	1.737723	0.027669	0.792768	0.008842	2.087948	0.123054	15.347407	0.902946	197.034
5	542.244428	0.262818	109.030433	0.108392	0.000001	0.009583	4.301922	0.032841	0.930493	0.016375	2.730719	0.04652	20.045978	0.349722	197.074
6	359.92882	0.28556	94.490864	0.179321	0.001153	0.009968	2.318811	0.03904	0.39568	0.006336	2.744075	0.022581	20.143474	0.184964	197.094
7	480.464993	0.433517	149.38211	0.227387	0.000001	0.00797	2.163108	0.028907	0.304297	0.015778	2.721693	0.0317	19.980079	0.245936	197.674
8	400.936632		131.589392	0.205723	0.000001	0.009027	0.065927	0.010832	0.154752	0.008569	2.732862	0.020319	20.061617	0.170245	197.694
9	393.060208		127.636468	0.139604	0.000001	0.009619	0.086873	0.010653	0.17396	0.009828	2.712551	0.023405	19.913339	0.189938	197.713
10	480.437759		153.474684	0.263251	0.000001	0.00787	0.08443	0.010797	0.220714	0.012953	2.741474	0.025797	20.124485	0.206128	197.734
11 12	1272.68246 1987.91084	1.253008	416.4303 688.467334	0.341594	0.000001	0.014453	0.236125 0.184131	0.015162	0.451383	0.018299 0.015797	2.769214 2.769914	0.01433	20.32698	0.134565	197.774 197.794
Fusion	1288.90899		447.999198	0.46926	0.000001	0.014311	0.106165	0.010143	0.336427	0.015757	2.750672	0.008437	20.332091	0.123435	197.794
			J parameter	error I			Mass Discrimination (1+e)	Err Discrimina	ion						
	MOZ01-DR19-0	4 Whole Rock	4.32E-03	1.47E-05			1.006618	1.31E-03							
step	40Ar	Error 40Ar	39Ar	Error 39Ar	38Ar	Error 38Ar	37Ar	Error 37Ar	36Ar	Error 36Ar	40Ar*/39Ar K	Error 40Ar*/39ArK	Apparent age (My)	Error Age (My)	Delay to irradiation (d
1	752.219412	0.558791	168.775152	0.247464	0.007708	0.026546	45.356493	0.138616	1.964096	0.028882	1.216715	0.053667	9.478394	0.418855	85.135
2	434.073944		149.564211	0.190932	0.000001	0.022149	35.32527	0.086195	0.935121	0.033183	1.211245	0.066061	9.435891	0.514796	85.154
3	885.841882		458.186266	0.321156	0.013175	0.018783	92.624707	0.207301	1.264601	0.023816	1.240643	0.016246	9.664298	0.132502	85.
4	277.496082		160.677318	0.235519	0.031058	0.035546	29.917103	0.075644	0.330806	0.024992	1.23001	0.04581	9.581694	0.35815	85.204
5	890.507637		337.104247	0.295343	0.012218	0.032726	66.131921	0.13799	1.76228	0.029541	1.228294	0.027351	9.568362	0.216221	85.
6 7	1195.85101 1732.53458		170.164897	0.553717	0.005016	0.017899	51.449434	0.194476 0.278817	3.517098	0.0° °798	1.180244	0.061275	9.195005 8.768684	0.47771 1.005975	85.815
/ Fusion	1/32.53458 827.38112		144.266204 164.636052	0.622706 0.584807	0.000001	0.027761	63.589164 1099.10002	4.162705	5.516084 4.191983	0.0 9.5	1.12539	0.129336 0.083524	8.768684	0.650279	85.835 85.854
rusion	027.30112				0.000001	0.034934	1099.10002	4.102703	4.131363	0.041	1.030233	0.003324	8.542055	0.030273	85.854
	MOZ01-DW5-0		J parameter 4.31E-03	error J 1.46E-05		1	Mass Discrimination (1+e) 1.006618	Err Discrimina 1.31E-03	ion						
step	40Ar	Error 40Ar	39Ar	Error 39Ar	38Ar	Error 38Ar	37Ar	Error 37Ar	36Ar	En 36Ar	JAr*/39Ar	Error	Apparent	Error Age	Delay to
											K	40Ar*/39ArK	age (My)		irradiation (d
1 2	3912.15731 1223.89152	12.641408 2.696425	8.862702 8.174462	0.029537 0.038631	0.04684	0.036467	59.764598 25.1137	0.104782 0.16177	13.321 /6 4.2 138	0.0 2198	8.586164 2.06305	4.942875 1.45087	65.685929 16.001938	37.136345 11.204139	92.045 92.065
3	981.836203	1.964471	19.811315	0.056051	0.003036	0.035836	54.81991	0.162053	2 789, 7	0.0 2198	2.944215	0.467239	22.79372	3.595847	92.085
4	898.178117	1.131746	22.53953	0.041194	0.010114	0.035830	101.092521	0.153263	08800ь	2.035005	2.696969	0.510734	20.890593	3.934313	92.104
5	724.032838	2.209216	11.951379	0.037835	0.000001	0.032872	222.932076	0.652743	. `3405	0.025988	2.770315	0.810394	21.45537	6.239835	92.145
6	1311.47625	2.002547	9.650924	0.056109	0.000001	0.031795	636.290765	1.82131	5.74、7	0.042583	2.585703	2.21952	20.03349	17.10166	92.165
Fusion	1440.58644	1.843377	146.687293	0.29507	0.000001	0.034705	733.712539	2.111 35	14158	0.04157	2.625534	0.098287	20.340363	0.761901	92.1854
			J parameter			1	Mass Discrimination (1+e)		ion						
step	MOZ04-DR08-0	1 Whole Rock Frror 40Ar	4.33E-03	1.47E-05 Error 39Ar	38Ar	Frror 38Ar	1.006618 37Ar	1.31° 03 Erro, /Ar	366/	Frror 36Ar	40Ar*/39Ar	Error	Apparent	Error Age	Delay to
•							• • • • • • • • • • • • • • • • • • • •				K	40Ar*/39ArK	age (My)		irradiation (d
250	155.054117	0.48814	16.574689	0.086119	0.008541	0.029195	4.397 17	0.13387	0.578154	0.026283	0	0.468309	0	3.67728	
2	175.08921	0.333479	19.429654	0.072289	0.000001	0.019195	4.224 13	0.0: 135 0 ° 4813	0.581273	0.024799	0.442332 0.933555	0.376942	3.460338 7.295409	2.946016	92.845
3 4	476.071677 129.112283	0.504718	66.005708 36.528654	0.201061	0.000001	0.030458	11 5235 '23482	0.05035	1.450318	0.028216	0.933555	0.130037	7.295409	1.014602	92.865
5	336,964462	0.40802	248.328634	0.330411	0.000001	0.030983	26.6. 745	0.072977	0.349696	0.025353	1.016045	0.029901	7.938628	0.235455	92.915
6	172.117981		139.003518	0.379131	0.000001	0.027684	3.96532	0.077275	0.142801	0.022079	1.004061	0.046887	7.845195	0.367021	92.9354
7	913.641183		744.708571	1.507084	0.000001	0.027294	/7.590259	0.429754	0.689724	0.027833	1.024483	0.011613	8.004407	0.096501	92.965
8	541.566323	0.898145	434.617078	0.563821	0.000001	0.027416	56.133091	0.238338	0.469281	0.031435	1.013925	0.02149	7.9221	0.17077	92.
Fusion	981.594324	1.969666	845.241982	2.424601	0.073196	0.042349	1261.731225	2.872931	2.939812	0.058694	1.047889	0.021177	8.186866	0.168578	92.995
Parameters	(36Ar/37Ar)Ca	0.000322	3												
arameters	(39Ar/37Ar)Ca	0.000788	4	%											
arameters	(39Ar/37Ar)Ca (38Ar/37Ar)Ca	0.000788 0.000026	4 100	% %											
arameters	(39Ar/37Ar)Ca (38Ar/37Ar)Ca (40Ar/37Ar)Ca	0.000788 0.000026 0.0006	4 100 100	% % %											
arameters	(39Ar/37Ar)Ca (38Ar/37Ar)Ca (40Ar/37Ar)Ca (40Ar/39Ar)K	0.000788 0.000026 0.0006 0.00085	4 100 100 4	% % %											
arameters	(39Ar/37Ar)Ca (38Ar/37Ar)Ca (40Ar/37Ar)Ca	0.000788 0.000026 0.0006	4 100 100	% % % %											
[3]	(39Ar/37Ar)Ca (38Ar/37Ar)Ca (40Ar/37Ar)Ca (40Ar/39Ar)K (38A/39Ar)K	0.000788 0.000026 0.0006 0.00085 0.011 316	4 100 100 4 91	% % % % %											
[3]]] and [1']	(39Ar/37Ar)Ca (38Ar/37Ar)Ca (40Ar/37Ar)Ca (40Ar/39Ar)K (38A/39Ar)K (36Cli/38Cl)	0.000788 0.000026 0.0006 0.00085 0.011	4 100 100 4 91	% % % % % %											
[3] 1] and [1']	(39Ar/37Ar)Ca (38Ar/37Ar)Ca (40Ar/37Ar)Ca (40Ar/39Ar)K (38A/39Ar)K (36Cli/38Cl) (40Ar/36Ar)At	0.000788 0.000026 0.0006 0.00085 0.011 316 298.56	4 100 100 4 91 5 0.104	% % % % % % %											
[3] !] and [1'] !] and [1']	(39Ar/37Ar)Ca (38Ar/37Ar)Ca (40Ar/37Ar)Ca (40Ar/39Ar)K (38A/39Ar)K (36Cli/38Cl) (40Ar/36Ar)At (38Ar/36Ar)At Lambda 40 Lambda 39	0.000788 0.000026 0.0006 0.00085 0.011 316 298.56 0.1885 5.53E-10 2.58E-03	4 100 100 4 91 5 0.104 0.159 1.35E-12	% % % % % % %											
[3] L] and [1'] L] and [1']	(39Ar/37Ar)Ca (38Ar/37Ar)Ca (40Ar/37Ar)Ca (40Ar/39Ar)K (38A/39Ar)K (36Cli/38Cl) (40Ar/36Ar)At (38Ar/36Ar)At Lambda 40 Lambda 39 Lambda 37	0.000788 0.000026 0.0006 0.00085 0.011 316 298.56 0.1885 5.538-10 2.58E-03	4 100 100 4 91 5 0.104 0.159 1.35E-12	% % % % % % % % y-1 y-1											
[3] L] and [1'] L] and [1']	(39Ar/37Ar)Ca (38Ar/37Ar)Ca (40Ar/37Ar)Ca (40Ar/39Ar)K (38A/39Ar)K (36Cli/38Cl) (40Ar/36Ar)At (38Ar/36Ar)At Lambda 40 Lambda 39	0.000788 0.000026 0.0006 0.00085 0.011 316 298.56 0.1885 5.53E-10 2.58E-03	4 100 100 4 91 5 0.104 0.159 1.35E-12	% % % % % % % y-1 y-1											
[3] 1] and [1'] 1] and [1'] [2] eferences:	(39Ar/37Ar)Ca (38Ar/37Ar)Ca (40Ar/37Ar)Ca (40Ar/39Ar)K (38A/39Ar)K (36Cli/38Cl) (40Ar/36Ar)At (38Ar/36Ar)At Lambda 40 Lambda 39 Lambda 37 Lambda 36Cl	0.000788 0.000026 0.0006 0.00085 0.011 316 298.56 0.1885 5.53E-10 2.58E-03 1.98E-02 2.26E-06	4 100 100 4 91 5 0.104 0.159 1.35E-12	% % % % % % % y-1 y-1			•								
[3] 1] and [1'] 1] and [1']	(39Ar/37Ar)Ca (38Ar/37Ar)Ca (40Ar/37Ar)Ca (40Ar/39Ar)K (38A/39Ar)K (36Cl/38Cl) (40Ar/36Ar)At Lambda 40 Lambda 39 Lambda 37 Lambda 36Cl	0.000788 0.000026 0.0006 0.00085 0.011 316 298.56 0.1885 5.53E-10 2.58E-03 1.98E-02 2.26E-06	4 100 100 4 91 5 0.104 0.159 1.35E-12	% % % % % % % % % 4 4 4 5 7 7 8 7 8 8 8 8 8 8 8 8 8 8 8 8 9 8 9 9 9 9			mination of the isotopic abu						ı.		
[3] 1] and [1'] 1] and [1'] [2] [2] eferences: [1]	(39Ar/37Ar)Ca (38Ar/37Ar)Ca (40Ar/37Ar)Ca (40Ar/39Ar)K (38Cl/39Ar)K (36Cl/38Cl) (40Ar/36Ar)At (38Ar/36Ar)At Lambda 40 Lambda 37 Lambda 36Cl	0.000788 0.000026 0.0006 0.00085 0.011 316 298.56 0.1885 5.53E-10 2.58E-03 1.98E-02 2.26E-06	4 100 100 4 91 5 0.104 0.159 1.35E-12	% % % % % % % % % 4 y-1 y-1 d-1 y-1 K, Yor ee ew gh-prec.	n measurem	ents of the isoto	pic composition of atmosp	heric argon. Ge	ochimica Cosr	nochimica Acta	a, 75, 7494-75	01.		andard, and in	nproved accu
[3] 1] and [1'] 1] and [2'] [2] eferences: [1] [1']	(39Ar/37Ar)Ca (38Ar/37Ar)Ca (40Ar/37Ar)Ca (40Ar/37Ar)Ca (40Ar/39Ar)K (38Cil/38Cl) (40Ar/36Ar)At (38Ar/36Ar)At (38Ar/36Ar)At Lambda 39 Lambda 37 Lambda 36Cl Lee, JY, Marti, k Mark, DF, Stuar Renne, PR, Ball for (40)Ar/(39)	0.000788 0.000026 0.00006 0.00085 0.0111 316 298.56 0.1885 5.538E-10 2.58E-03 1.98E-02 2.26E-06	4 100 100 4 91 5 0.104 0.159 1.35E-12 JP, Kawamura, I, M(011), N, L, Mundil' R, M	% % % % % % % % % % % % % % % % % % %	n measurem	ents of the isoto ie comment by		heric argon. Ge	ochimica Cosr	nochimica Acta	a, 75, 7494-75	01.		andard, and in	nproved accu
[3] 1] and [1'] [2] eferences: [1] [1']	(39Ar/37Ar)Ca (38Ar/37Ar)Ca (40Ar/37Ar)Ca (40Ar/39Ar)K (38A/39Ar)K (38C1)/38C1) (40Ar/36Ar)At Lambda 40 Lambda 37 Lambda 37 Lambda 36C1 Lee, JY, Marti, N Mark, DF, Stuar Renne, PR, Bali for (40)Ar/(39) Vork, D, Persor	0.000788 0.000026 0.0006 0.00085 0.011 3166 298.56 0.1885 5.538-101 2.58E-03 1.98E-02 2.26E-06	4 100 100 100 100 100 100 100 100 100 10	% % % % % % % % % % % % % % % % % % %	n measurem sponse to the ochimica Co	ents of the isoto se comment by smochimica Ac	pic composition of atmospi W.H. Schwarz et al. on "Join	heric argon. Ge	ochimica Cosr	nochimica Acta	a, 75, 7494-75	01.		andard, and in	nproved accu

Declaration of interests

☑ The authors declare that they have no known competing financial interests or personal relationships that could have appeared to influence the work reported in this paper.							
□The authors declare the following financia considered as potential competing interests	al interests/personal relationships which may be ::						
	Š						

Highlights

- Bassas da India/Europa seafloor is characterized by seven large seamounts and more than 430 volcanic cones
- Miocene to Pleistocene volcanism is distributed along two main trends with different stages of maturation
- Magma ascent is strongly controlled by large pre-existing crustal structures
- Large edifices are fed by a well-developed magmatic system whereas volcanic ridges are supplied by episodic lateral magma migration though a network of faults.